Missouri Department of Revenue

## Financial and Statistical Report

Fiscal Year Ended June 30, 2016



Missouri Department of Revenue

## **Financial and Statistical Report**

Fiscal Year Ended June 30, 2016



John Mollenkamp Acting Director of Revenue

Prepared by:

Nancy Holtschneider, CPA Administrator Department of Revenue Julie Ruettgers Fiscal and Administrative Manager II Department of Revenue

#### TABLE OF CONTENTS

| Introductory   | 1   |
|--|-----|
| Organizational Chart   |     |
| Taxes Administered   |     |
| Summary of Taxes Administered  |     |
| Cigarette Tax  |     |
| Financial Institutions Tax   |     |
| Fuel Tax   |     |
| Income Tax   |     |
| Insurance Tax  |     |
| Local Sales and Use Tax  |     |
| State Sales and Use Tax  |     |
| Other Taxes  |     |
| Collection History of Taxes Administered for the Last Ten Fiscal Years (2007-2016)<br>Income Tax Summary of Activities for the Last Ten Fiscal Years (2007-2016) |     |
| Fees Administered  |     |
| Summary of Fees Administered   | 19  |
| All-Terrain Vehicle Fees   |     |
| Court and County Clerk and Recorder Fees   |     |
| Driver License Fees  |     |
| Marine Fees  |     |
| Motor Vehicle Fees   |     |
| Other Fees   |     |
| Driver License Transactions for the Last Five Fiscal Years (2012-2016)   |     |
| Motor Vehicle Transactions for the Last Five Fiscal Years (2012-2016)  |     |
| Marine Transactions for the Last Five Fiscal Years (2012-2016)   |     |
| All-Terrain Vehicle Transactions for the Last Five Fiscal Years (2012-2016)  |     |
| Summary of Other Receipts  |     |
| Non-State Funds Schedule   |     |
| Non-State Funds Financial Schedule Cash Basis  |     |
| Tax and Fee Distribution - Counties  |     |
| Tax and Fee Distribution - Cities  | 44  |
| Tax Distribution – Other Political Subdivisions  | 76  |
| Budgetary and Expenditure Comparison Schedules   |     |
| Schedule of Appropriations and Expenditures – Budget and Actual  |     |
| Expense and Equipment Expenditures by Subclass   |     |
| General Governmental Expenditures by Division Fiscal Year 2010-2015  |     |
| General Governmental Expenditures by Division for Fiscal Years 2006-2009   |     |
| General Governmental Expenditures by Fund  |     |
| Program Specific Distributions   |     |
| Fund Descriptions  |     |
| State Fund Descriptions  |     |
| Non-State Fund Descriptions  |     |
| Non-Appropriated Funds - Sources and Applications  | 110 |

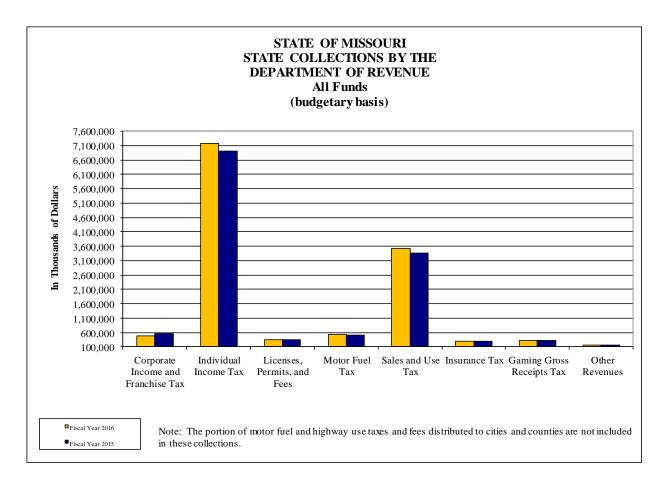
### **REPORTING ENTITY**

The people of Missouri created the Department of Revenue when they adopted Article IV, Section 12, of the 1945 Constitution of Missouri. The Department serves as the central collection agency for state revenues. The primary duties of the Department are the collection of taxes, titling and registration of motor vehicles, and licensing of drivers throughout the state.

The number of employees authorized by the General Assembly for Fiscal Year 2016 was 1,124.55, with an operating budget of \$75.2 million.

#### **COLLECTIONS**

State money (General Fund collections and all other governmental funds' collections) collected by the Department totaled \$13.1 billion in Fiscal Year 2016, an increase of 3.1 percent over Fiscal Year 2015. The Department collected 98.96 percent of the state's General Fund collections and 49 percent of state funds' collections. The graph below shows Department collections for all state funds.



### **REPORT REQUIREMENTS**

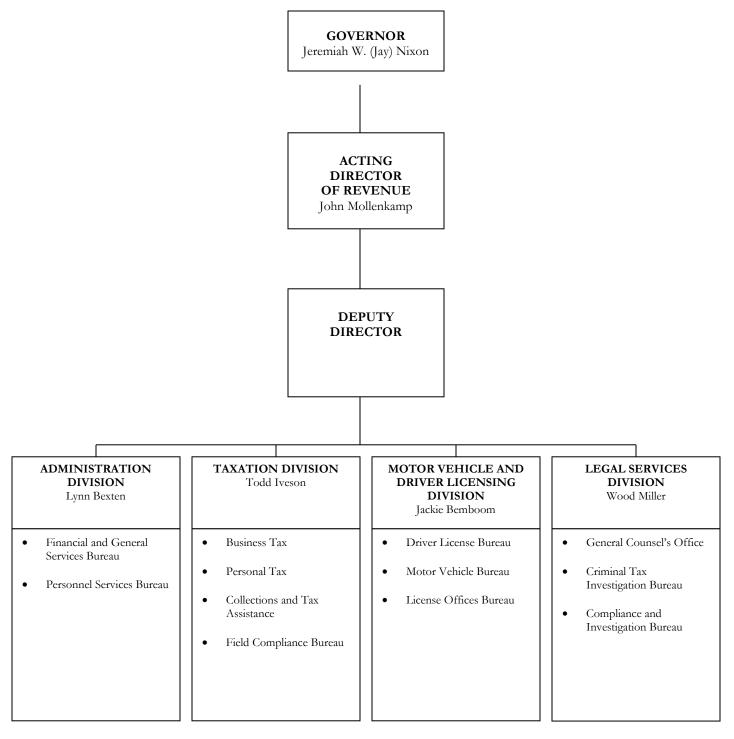
This report, together with schedules prepared by the Missouri State Treasurer and the Missouri Comprehensive Annual Financial Report of the Missouri Office of Administration, Division of Accounting, fulfills the statutory requirements for financial reporting under Section 32.060, RSMo.

### **REQUESTS FOR INFORMATION**

Questions concerning the information provided in this report or additional financial information should be directed to the Missouri Department of Revenue, Financial and General Services Bureau, P. O. Box 87, Jefferson City, MO 65105-0087; telephone (573) 751-7429; or e-mail <u>DOR.FSB\_Management@dor.mo.gov</u>. The report may be viewed online at www.dor.mo.gov.

## **Department of Revenue**

#### **Organizational Chart**



Missouri Department of Revenue

# **Taxes Administered**

Fiscal Year Ended June 30, 2016

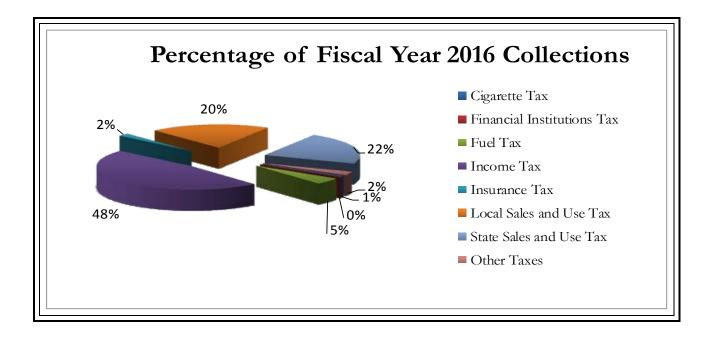
The Taxes Administered schedules provide a brief description of the tax and a breakdown of the types of collections included in each tax. Also included are schedules that depict comparative data on taxes administered by the Department of Revenue.



### SUMMARY OF TAXES ADMINISTERED

|                            | FY16 Amount<br>Collected | FY15 Amount<br>Collected | Percent<br>Increase/<br>Decrease |
|----------------------------|--------------------------|--------------------------|----------------------------------|
| Cigarette Tax              | \$108,717,273            | \$104,720,458            | 3.8 %                            |
| Financial Institutions Tax | 29,826,447               | 24,813,508               | 20.2                             |
| Fuel Tax                   | 726,175,748              | 705,045,943              | 3.0                              |
| Income Tax                 | 7,668,266,088            | 7,463,060,672            | 2.7                              |
| Insurance Tax              | 303,808,364              | 296,030,410              | 2.6                              |
| Local Sales and Use Tax    | 3,277,995,153            | 3,134,151,262            | 4.6                              |
| State Sales and Use Tax    | 3,588,844,184            | 3,430,314,960            | 4.6                              |
| Other Taxes                | 394,679,727              | 387,790,908              | 1.8                              |
| Total Collections          | \$16,098,312,984         | \$15,545,928,121         | 3.6 %                            |

Fiscal Year 2015 Cigarette Tax and Other Taxes were restated.



### CIGARETTE TAX

#### Cigarette Tax

This is a tax on the sale of cigarettes paid by the wholesaler and passed on to the final purchaser. The tax is authorized by Section 149.015, RSMo. The tax rate is 8 ½ mills per cigarette or 17 cents per pack of 20. Disposition of the tax is to the State School Money Fund (4 ½ mills per cigarette), the Fair Share Fund (2 mills per cigarette), and the Health Initiatives Fund (2 mills per cigarette).

#### St. Louis County Cigarette Tax

This is a tax on the sale of cigarettes paid by the wholesaler and passed on to the final purchaser. The tax is authorized by Section 66.340, RSMo. The tax rate is  $2\frac{1}{2}$  mills per cigarette or 5 cents per pack of 20. Disposition of the tax is 99 percent to St. Louis County and municipalities within the county and 1 percent to the General Fund.

#### Jackson County Cigarette Tax

This is a tax on the sale of cigarettes paid by the wholesaler and passed on to the final purchaser. The tax is authorized by Section 210.320, RSMo. The tax rate is  $2\frac{1}{2}$  mills per cigarette or 5 cents per pack of 20. Disposition of the tax is 99 percent to Jackson County and 1 percent to the General Fund.

#### Other Tobacco Products Tax

This is a tax levied upon the first sale of tobacco products, other than cigarettes, within the state. The tax is authorized by Section 149.160, RSMo. The tax rate is 10 percent of the manufacturer's invoice price. Disposition of the tax is to the Health Initiatives Fund.

#### **Tobacco Control**

This is a penalty assessed to tobacco product manufacturers for non-compliance with the Tobacco Master Settlement Agreement. The penalty is authorized by Section 196.1035, RSMo. Disposition of the penalty is to the Tobacco Control Special Fund.

#### **Tobacco Products Bond**

Tobacco product wholesaler licensees must file a cash or surety bond, letter of credit or other instrument approved by the director in the amount of three times the average tax liability as authorized by Section 149.035, RSMo. The instruments are held in the agency fund Cigarette and Tobacco Tax and Fees Non-State Fund. The Department refunds the bonds to the licensee when the licensee discontinues operations or forfeits the bond to the state if the licensee becomes delinquent in paying its taxes.

#### TAXES ADMINISTERED

|                   |               | Percent of |               | Percent of |               | Percent of |               | Percent of |               |
|-------------------|---------------|------------|---------------|------------|---------------|------------|---------------|------------|---------------|
| Tax Type          | FY2016        | Change     | FY2015        | Change     | FY2014        | Change     | FY2013        | Change     | FY2012        |
| Cigarette         | \$83,685,976  | 2.4%       | \$81,745,444  | -0.7%      | \$82,301,596  | -5.2%      | \$86,837,984  | -2.0%      | \$88,609,044  |
| St. Louis County  | 3,367,841     | 9.9%       | 3,064,292     | 3.6%       | 2,957,126     | -6.3%      | 3,155,725     | -0.8%      | 3,179,943     |
| Jackson County    | 2,212,337     | 0.7%       | 2,196,842     | -1.5%      | 2,230,842     | -3.7%      | 2,316,944     | 0.9%       | 2,296,922     |
| Tobacco Products  | 19,434,019    | 9.8%       | 17,691,619    | 2.7%       | 17,225,213    | 2.0%       | 16,895,556    | 3.6%       | 16,308,821    |
| Tobacco Control   |               | 0.0%       |               | 0.0%       |               | -100.0%    | 800           | -98.8%     | 68,000        |
| Tobacco Prod Bond | 17,100        | -23.2%     | 22,261        | -58.4%     | 53,450        | 568.1%     | 8,000         | -74.0%     | 30,754        |
| Total Collections | \$108,717,273 | 3.8%       | \$104,720,458 | 0.0%       | \$104,768,227 | -4.1%      | \$109,215,009 | -1.2%      | \$110,493,484 |

Fiscal Years 2012 through 2015 were restated to include Tobacco Product Bond collections.

### FINANCIAL INSTITUTIONS TAX

#### Banks

This is a tax for the privilege of operating a bank in Missouri. The tax is authorized by Section 148.030, RSMo. The tax rate is 7 percent of net income. Disposition of the tax is 98 percent to home political subdivisions and 2 percent to the General Fund.

#### **Credit Institutions**

This is a tax for the privilege of operating a consumer credit or loan business in Missouri. The tax is authorized by Section 148.140, RSMo. The tax rate is 7 percent of net income. Disposition of the tax is 98 percent to home political subdivisions and 2 percent to the General Fund.

#### Savings and Loan Associations

This is a tax for the privilege of operating a savings and loan association in Missouri. The tax is authorized by Section 148.620, RSMo. The tax rate is 7 percent of net income. Disposition of the tax is 98 percent to home political subdivisions and 2 percent to the General Fund.

#### **Credit Unions**

This is a tax for the privilege of operating a credit union in Missouri. The tax is authorized by Section 148.620, RSMo. The tax rate is 7 percent of net income. Disposition of the tax is 98 percent to home political subdivisions and 2 percent to the General Fund.

|                     |              | Percent of |              | Percent of |              | Percent of |              | Percent of |              |
|---------------------|--------------|------------|--------------|------------|--------------|------------|--------------|------------|--------------|
| Tax Type            | FY2016       | Change     | FY2015       | Change     | FY2014       | Change     | FY2013       | Change     | FY2012       |
| Banks               | \$13,829,011 | 46.0%      | \$9,472,819  | -41.1%     | \$16,091,944 | 131.2%     | \$6,960,865  | 66.8%      | \$4,172,148  |
| Credit Institutions | 3,937,661    | 78.0%      | 2,211,656    | 19.6%      | 1,849,417    | -33.0%     | 2,758,446    | 24.9%      | 2,209,373    |
| Savings and Loan    | 9,759,808    | -16.4%     | 11,670,504   | 13.3%      | 10,297,344   | -2.4%      | 10,554,483   | 5.9%       | 9,969,721    |
| Credit Unions       | 2,299,967    | 57.7%      | 1,458,529    | 26.5%      | 1,152,912    | -45.0%     | 2,096,315    | 38.6%      | 1,512,252    |
| Total Collections   | \$29,826,447 | 20.2%      | \$24,813,508 | -15.6%     | \$29,391,617 | 31.4%      | \$22,370,109 | 25.2%      | \$17,863,494 |

### FUEL TAX

#### **Aviation Fuel**

This is a use tax on each gallon of aviation fuel used in propelling aircraft with reciprocating engines. The tax is authorized by Sections 155.080 and 155.090, RSMo. The tax rate is 9 cents per gallon. Disposition of the tax is to the Aviation Trust Fund.

#### Motor Fuel

This is a tax on the sale of motor fuel (gasoline, diesel, and blends) paid by the fuel supplier and passed on to the final consumer. The tax is authorized by Section 142.803, RSMo. The tax rate is 17 cents per gallon. Disposition of the tax is through the Motor Fuel Tax Fund to the State Highways and Transportation Department Fund and to the agency fund Fuel Tax and Bonds Non-State Fund for distribution to all counties and incorporated cities.

| Aviation Fuel | \$257,088   | 1.6% | \$252,969   | -4.2% | \$264,010   | -3.9% | \$274,827   | -6.9% | \$295,198   |
|---------------|-------------|------|-------------|-------|-------------|-------|-------------|-------|-------------|
| Motor Fuel    | 725,918,660 | 3.0% | 704,792,974 | 0.0%  | 704,921,584 | -0.5% | 708,241,405 | 0.0%  | 708,063,819 |

### INCOME TAX

#### Individual

This is a tax on the taxable income of Missouri residents and on taxable income earned in Missouri by nonresidents. The tax is authorized by Section 143.011, RSMo. The tax rate is from 1½ percent to 6 percent of taxable income. Disposition of the tax is to the General Fund except those funds dedicated to the Missouri Works Community College New Jobs Training Fund or the Missouri Works Community College Job Retention Training Fund as required by Section 620.809, RSMo.

In Fiscal Year 2014, pursuant to Section 208.1050, RSMo, the Department deposited \$55.1 million to the Missouri Senior Services Protection Fund. Monies in the fund were allocated to services for low-income seniors and people with disabilities.

In Fiscal Year 2016, pursuant to Section 32.383, RSMo, the Department administered a tax amnesty program September 1, 2015 through November 30, 2015 for unpaid tax liabilities due on or before December 31, 2014. Disposition of all tax payments received as a result of the amnesty program, other than revenues earmarked by the Constitution of Missouri, was to the Tax Amnesty Fund. The Department collected \$11.7 million in individual, \$2.8 million in withholding, and \$218,661 in fiduciary tax debts during the amnesty program.

#### **Corporation/Franchise**

The corporation income tax, authorized by Section 143.071, RSMo, is a tax on a corporation's taxable income from Missouri sources. The rate is 6<sup>1</sup>/<sub>4</sub> percent of taxable income. Disposition of the tax is to the General Fund.

The corporation franchise tax, authorized by Chapter 147, RSMo, is a tax on all in- and out-of-state corporations based on assets apportioned to Missouri. The tax rate is .0333 percent of total assets or capital stock of a corporation if the assets or capital stock exceed \$1 million. Beginning January 1, 2010, the limit increased to \$10 million. Beginning January 1, 2011, the tax shall not exceed the corporation's franchise tax liability paid in 2010 or the amount paid for the first full taxable year if the business was not in existence for the year ending on or before December 31, 2010. The tax rate for tax years 2012, 2013, 2014, and 2015 is .027 percent, .02 percent, .013 percent, and .001 percent respectively. No franchise tax shall be imposed beginning on or after January 1, 2016. Disposition of the tax is to the General Fund.

In Fiscal Year 2016, pursuant to Section 32.383, RSMo, the Department administered a tax amnesty program September 1, 2015 through November 30, 2015 for unpaid tax liabilities due on or before December 31, 2014. Disposition of all tax payments received as a result of the amnesty program, other than revenues earmarked by the Constitution of Missouri, was to the Tax Amnesty Fund. The Department collected \$17.7 million in corporate/franchise tax debts during the amnesty program

- Declaration, as defined by Section 143.521, RSMo, is the amount the taxpayer estimates to be his income tax for the taxable year.
- Fiduciary, as defined by Section 143.501, RSMo, is the income tax filed by a person charged with the care of another's property due to a death or disability.
- Return, as defined by Section 143.511, RSMo, is the tax owed as determined by completing the appropriate income tax form for the taxpayer's taxable year.

• Withholding, as defined by Section 143.191, RSMo, is the tax an employer deducts and withholds from employees' wages each pay period.

|                           |                 | Percent of |                 | Percent of |                 | Percent of |                 | Percent of |                |
|---------------------------|-----------------|------------|-----------------|------------|-----------------|------------|-----------------|------------|----------------|
| Tax Type                  | FY2016          | Change     | FY2015          | Change     | FY2014          | Change     | FY2013          | Change     | FY2012         |
| Individual                |                 |            |                 |            |                 |            |                 |            |                |
| Declarations              | \$887,519,977   | 6.6%       | \$832,305,827   | 12.2%      | \$741,748,423   | 6.4%       | \$697,137,963   | 14.9%      | \$606,931,32   |
| Fiduciary                 | 75,642,958      | 8.7%       | 69,590,791      | 27.9%      | 54,410,163      | -6.2%      | 58,015,424      | 62.2%      | 35,772,32      |
| Returns                   | 903,131,210     | -1.6%      | 918,125,942     | 15.6%      | 794,565,689     | -14.4%     | 928,106,110     | 37.0%      | 677,211,50     |
| Withholding               | 5,307,084,994   | 4.7%       | 5,069,725,226   | 6.5%       | 4,761,938,963   | 1.6%       | 4,684,711,214   | 3.5%       | 4,524,862,56   |
| College New Job Training  | 2,730,345       | -52.9%     | 5,791,759       | -5.8%      | 6,145,665       | 54.3%      | 3,982,404       | -2.6%      | 4,090,19       |
| College Job Retention     | 6,147,640       | -29.7%     | 8,740,961       | 11.9%      | 7,814,694       | 271.6%     | 2,103,216       | -12.5%     | 2,403,68       |
| MO Senior Serv Protection |                 | 0.0%       |                 | -100.0%    | 55,100,000      | 100.0%     |                 |            |                |
| Subtotal                  | \$7,182,257,124 | 4.0%       | \$6,904,280,506 | 7.5%       | \$6,421,723,597 | 0.7%       | \$6,374,056,331 | 8.9%       | \$5,851,271,59 |
| Corporation/Franchise     |                 |            |                 |            |                 |            |                 |            |                |
| Declarations              | \$323,319,351   | -10.1%     | \$359,501,901   | 4.3%       | \$344,565,989   | 3.2%       | \$334,017,662   | 4.8%       | \$318,781,44   |
| Returns                   | 162,689,613     | -18.4%     | 199,278,265     | 1.7%       | 196,008,614     | 2.3%       | 191,661,332     | 4.2%       | 183,972,74     |
| Subtotal                  | \$486,008,964   | -13.0%     | \$558,780,166   | 3.4%       | \$540,574,603   | 2.8%       | \$525,678,994   | 4.6%       | \$502,754,18   |
| Total Collections         | \$7,668,266,088 | 2.7%       | \$7,463,060,672 | 7.2%       | \$6,962,298,200 | 0.9%       | \$6,899,735,325 | 8.6%       | \$6,354,025,78 |

### **INSURANCE TAX**

#### Captive Insurance

This is a tax on direct premiums received by captive insurance companies. The tax is authorized by Section 379.1326, RSMo. The tax rate is a percentage of collections in \$20 million increments. The annual minimum and maximum aggregate tax paid by a captive insurance company is \$7,500 and \$200,000 respectively. Disposition of the tax is 90 percent to the General Fund and 10 percent to the Insurance Dedicated Fund, not to exceed 3 percent of the appropriations from the fund.

#### Special Purpose Life Reinsurance Captive Tax

This is a tax on direct premiums received by special purpose life reinsurance captive insurance companies. The tax is authorized by Section 379.1412, RSMo. The tax rate is a percentage of collections in \$20 million increments. The annual minimum and maximum aggregate tax paid by a captive insurance company is \$7,500 and \$200,000 respectively. Disposition of the tax is 90 percent to the General Fund and 10 percent to the Insurance Dedicated Fund, not to exceed 3 percent of the appropriations from the fund.

#### Premium Tax (Foreign)

This is a tax on direct premiums received in Missouri by companies not organized under the laws of Missouri. Retaliatory tax is included. The tax is authorized by Sections 148.310 to 148.461, RSMo. The tax rate is 2 percent of net premiums collected. Disposition of the tax is to the General Fund.

#### Premium Tax (Domestic)

This is a tax on direct premiums received in Missouri by companies organized under the laws of Missouri. The tax is authorized by Sections 148.310 to 148.461, RSMo. The tax rate is 2 percent of net premiums collected. Disposition of the tax is through the agency fund County and Other Miscellaneous Non-State Fund to school districts and the General Fund.

#### Surplus Lines of Insurance Tax Interest and Penalties

This is a tax on brokers for the privilege of doing business in Missouri. The tax is authorized by Section 384.051, RSMo. The tax rate is 5 percent of net premiums. Disposition of the tax is to the General Fund. Disposition of penalties is to the State Schools Money Fund.

#### Workers' Compensation Insurance

This is a tax on net premiums or net deposits on insurance companies and self-insurers. The tax is authorized by Section 287.690, RSMo. The tax rate, not to exceed 2 percent, is set by the Director of the Division of Workers' Compensation. The Director set the tax rate at 1 percent for calendar years 2015 and 2016. Disposition of the tax is to the Workers' Compensation Fund.

#### TAXES ADMINISTERED

|                      |               | Percent of |               | Percent of |               | Percent of |               | Percent of |               |
|----------------------|---------------|------------|---------------|------------|---------------|------------|---------------|------------|---------------|
| Tax Type             | FY2016        | Change     | FY2015        | Change     | FY2014        | Change     | FY2013        | Change     | FY2012        |
| Captive Insurance    | \$823,062     | 10.9%      | \$742,246     | 5.8%       | \$701,862     | 5.6%       | \$664,878     | 46.6%      | \$453,463     |
| Special Purpose Life | 935,150       | -22.6%     | 1,207,538     | 33.1%      | 907,095       | -0.7%      | 913,410       | 64.5%      | \$555,113     |
| Premium (Foreign)    | 245,687,869   | 3.5%       | 237,443,890   | 18.0%      | 201,143,498   | 6.0%       | 189,812,584   | -0.6%      | 190,988,949   |
| Premium (Domestic)   | 9,132,530     | -5.6%      | 9,679,029     | 6.2%       | 9,115,401     | -7.2%      | 9,818,854     | 46.2%      | 6,714,073     |
| Surplus Lines        | 30,073,590    | 1.1%       | 29,757,983    | 3.5%       | 28,746,882    | 9.1%       | 26,351,441    | 13.1%      | 23,292,52     |
| Workers Compensation | 17,156,163    | -0.3%      | 17,199,724    | 9.5%       | 15,700,482    | 11.7%      | 14,058,446    | 6.1%       | 13,245,133    |
| Total Collections    | \$303,808,364 | 2.6%       | \$296,030,410 | 15.5%      | \$256,315,220 | 6.1%       | \$241,619,613 | 2.7%       | \$235,249,250 |

### LOCAL SALES AND USE TAX

#### . Local Sales Tax

This is a local political subdivision sales tax with a base the same as the state sales tax. Various state laws (primarily Chapters 67, 92, and 94 RSMo), authorize local political subdivisions to enact local sales taxes if approved by a specified percentage of the voters. The tax rates vary. Disposition of the tax is 99 percent to the taxing jurisdiction and 1 percent to the General Fund.

#### Local Option Use Tax

This is a local use tax with a rate equal to the rate of the local sales tax in effect. The tax is authorized by Section 144.757, RSMo. Disposition of the tax is 99 percent to the taxing jurisdiction and 1 percent to the General Fund.

|                   |                 | Percent of |                 | Percent of |                 | Percent of |                 | Percent of |                 |
|-------------------|-----------------|------------|-----------------|------------|-----------------|------------|-----------------|------------|-----------------|
| Тах Туре          | FY2016          | Change     | FY2015          | Change     | FY2014          | Change     | FY2013          | Change     | FY2012          |
| Local Sales       | \$3,148,525,719 | 4.5%       | \$3,011,735,377 | 6.5%       | \$2,827,584,549 | 8.9%       | \$2,597,046,979 | 1.5%       | \$2,559,373,770 |
| Local Option Use  | 129,469,434     | 5.8%       | 122,415,885     | -0.2%      | 122,631,836     | 8.5%       | 113,048,650     | 15.0%      | 98,262,30       |
| Total Collections | \$3,277,995,153 | 4.6%       | \$3,134,151,262 | 6.2%       | \$2,950,216,385 | 8.9%       | \$2,710,095,629 | 2.0%       | \$2,657,636,08  |

### STATE SALES AND USE TAX

#### General Sales and Use Tax

#### **General Sales Tax**

Authorized by Section 144.020, RSMo, this is a 3 percent tax on the purchase price of tangible personal property or services sold at retail, excluding exemptions. Disposition of the tax is to the General Fund. Retail sales of food are exempt from this 3 percent tax as defined in Section 144.014, RSMo.

In Fiscal Year 2016, pursuant to Section 32.383, RSMo, the Department administered a tax amnesty program September 1, 2015 through November 30, 2015 for unpaid tax liabilities due on or before December 31, 2014. Disposition of all tax payments received as a result of the amnesty program, other than revenues earmarked by the Constitution of Missouri, was to the Tax Amnesty Fund. The Department collected \$7.7 million in general sales tax debts during the amnesty program

#### General Use Tax

Authorized by Section 144.610, RSMo, this is a 3 percent tax on the value of tangible personal property purchased outside the state for the privilege of storing, using, or consuming that property within the state, excluding exemptions. Disposition of the tax is to the General Fund.

Effective July 5, 2013, the general use tax on the storage, use or consumption of motor vehicles, trailers, boats, or outboard motors was eliminated and replaced with a 3 percent sales tax.

#### Aviation Jet Fuel Sales Tax

This is a sales tax paid on the sale of aviation jet fuel. Section 144.805, RSMo, authorizes the state portion (3 percent) collected on the sale of aviation jet fuel to be deposited in the Aviation Trust Fund, up to a maximum of \$10 million per calendar year.

#### **Conservation Sales and Use Tax**

This is an additional state sales and use and motor vehicle sales tax. The tax is authorized by Article IV, Section 43, of the Constitution of Missouri. The tax rate is one-eighth of 1 percent. Disposition of the tax is to the Conservation Commission Fund.

#### **Education Sales and Use Tax**

This is an additional "Proposition C" state sales and use and motor vehicle sales tax. The tax is authorized by Section 144.701, RSMo. The tax rate is 1 percent. Disposition of the general education sales and use tax is 100 percent to the School District Trust Fund.

According to Article IV, Section 30 (b) 2, Missouri Constitution, disposition of the motor vehicle education sales tax is 50 percent to the School District Trust Fund and 50 percent to funds dedicated for highway and transportation use. These highway and transportation funds are the State Road Fund (73 percent), the State Transportation Fund (2 percent), and the agency fund, Fuel Tax and Bonds Non-State Fund (25 percent) which distributes its portion to cities and counties.

#### Highway Use Tax

This was a tax on vehicles purchased out of the state and titled in Missouri or a tax on the sale of a vehicle between individuals within Missouri. The tax was authorized by Section 144.440, RSMo. The tax rate was 4 percent. Disposition of the tax was to the State Highways and Transportation Department Fund (3 percent original tax) and various funds dedicated for highway and transportation use (1 percent tax increase). These highway and transportation funds were the State Road Fund (75 percent), and the agency fund, Fuel Tax and Bonds Non-State Fund (25 percent), which distributed its portion to cities and counties. Effective July 5, 2013, the highway use tax was repealed and replaced with a sales tax pursuant to Section 144.020, RSMo.

#### Parks, Soils, and Water Sales and Use Tax

This is an additional state sales and use and motor vehicle sales tax. The tax is authorized by Article IV, Section 47, of the Constitution of Missouri. The tax rate is one-tenth of 1 percent. Disposition of the tax is 50 percent to the Parks State Sales Tax Fund and 50 percent to the Soils and Water State Sales Tax Fund.

#### Vehicle Sales Tax

This is a tax on the purchase of any new or used motor vehicle or trailer. The tax is authorized by Sections 144.020 and 144.070, RSMo. The tax rate is 3 percent. Pursuant to Section 144.455, RSMo, disposition of the tax is 50 percent to the State Road Bond Fund and 50 percent to funds dedicated for highway and transportation use. These highway and transportation funds are the State Road Fund (73 percent), the State Transportation Fund (2 percent), and the agency fund, Fuel Local Deposit (FLOYD) (25 percent). The FLOYD Fund distributes its portion to cities and counties.

|                     |                 | Percent of |                 | Percent of |                 | Percent of |                 | Percent of |                 |
|---------------------|-----------------|------------|-----------------|------------|-----------------|------------|-----------------|------------|-----------------|
| Тах Туре            | FY2016          | Change     | FY2015          | Change     | FY2014          | Change     | FY2013          | Change     | FY2012          |
| General             | \$2,107,381,357 | 4.8%       | \$2,011,257,913 | 2.3%       | \$1,965,845,886 | 3.7%       | \$1,895,024,076 | 1.2%       | \$1,871,707,753 |
| Aviation Jet Fuel   | 4,663,184       | -3.3%      | 4,823,355       | -25.3%     | 6,457,784       | 15.0%      | 5,617,509       | 0.3%       | 5,600,265       |
| Conservation        |                 |            |                 |            |                 |            |                 |            |                 |
| State Sales and Use | 102,097,522     | 4.4%       | 97,798,674      | 2.8%       | 95,152,940      | 4.0%       | 91,469,530      | 1.4%       | 90,219,197      |
| Motor Vehicle Sales | 13,332,253      | 4.7%       | 12,730,067      | 6.8%       | 11,923,500      | 7.8%       | 11,062,732      | 6.9%       | 10,346,802      |
| Education           |                 |            |                 |            |                 |            |                 |            |                 |
| State Sales and Use | 813,272,590     | 4.4%       | 779,014,297     | 2.8%       | 758,001,981     | 4.0%       | 728,820,622     | 1.4%       | 718,959,866     |
| Motor Vehicle Sales | 106,533,618     | 4.5%       | 101,940,535     | 9.1%       | 93,448,240      | 33.8%      | 69,850,666      | 6.8%       | 65,393,280      |
| Highway Use         | 82,158          | -55.5%     | 184,728         | -97.8%     | 8,548,383       | -88.7%     | 75,979,910      | 7.1%       | 70,922,807      |
| Parks and Soil      |                 |            |                 |            |                 |            |                 |            |                 |
| State Sales and Use | 81,677,197      | 4.4%       | 78,239,083      | 2.8%       | 76,121,334      | 4.0%       | 73,173,035      | 1.4%       | 72,174,687      |
| Motor Vehicle Sales | 10,665,814      | 4.7%       | 10,184,069      | 6.8%       | 9,538,815       | 7.8%       | 8,850,198       | 6.9%       | 8,277,450       |
| Vehicle             | 349,138,491     | 4.5%       | 334,142,239     | 8.9%       | 306,876,852     | 31.8%      | 232,776,016     | 6.7%       | 218,191,710     |
| Total Collections   | \$3,588,844,184 | 4.6%       | \$3,430,314,960 | 3.0%       | \$3,331,915,715 | 4.4%       | \$3,192,624,294 | 1.9%       | \$3,131,793,823 |

### **OTHER TAXES**

#### County Private Car Tax

This is a tax imposed on freight line companies. The tax is authorized by Chapter 137, RSMo. Under Section 137.1021, RSMo disposition of the tax is 99 percent to the counties in the state based on each county's percentage of main line track mileage to the aggregate total of the state and 1 percent to the General Fund. Seventy percent of the counties share is distributed to the school districts within each county and 30 percent to the county general revenue fund. Prior to the county distribution, six-tenths of 1 percent of the county private car tax is transferred to the Blind Pension Fund.

#### Estate Tax

This is a tax equal to the maximum credit for state death taxes allowed by the Internal Revenue Code Section 2011 (or Section 2015), against Federal Estate Tax. The tax is authorized by Chapter 145, RSMo. There is no statutory tax rate. Disposition of the tax is to the General Fund.

#### Gaming Gross Receipts Tax

This is a tax imposed on gaming riverboats. The tax is authorized by Section 313.822, RSMo. The tax rate is 21 percent of the adjusted gross receipts that gaming boats receive from gambling games. Disposition of the tax is 90 percent to the Gaming Proceeds for Education Fund and 10 percent to the home dock cities and counties.

#### Property Tax

This is a tax to provide a fund for payment of pensions for the blind. The tax is authorized by Section 209.130, RSMo. The tax rate is 3 cents on each \$100 valuation of taxable property in the state of Missouri. Disposition of the tax is to the Blind Pension Fund.

| т т                |               | Percent of | EX/2015       | Percent of |               | Percent of |               | Percent of | EX2012        |
|--------------------|---------------|------------|---------------|------------|---------------|------------|---------------|------------|---------------|
| Tax Type           | FY2016        | Change     | FY2015        | Change     | FY2014        | Change     | FY2013        | Change     | FY2012        |
| County Private Car | \$4,487,098   | 11.1%      | \$4,039,511   | 3.7%       | \$3,894,774   | 4.0%       | \$3,745,810   | 8.7%       | \$3,444,493   |
| Estate             | 56,183        | -39.1%     | 92,215        | -28.9%     | 129,700       | -25.8%     | 174,751       | 2.2%       | 170,966       |
| Gaming Receipts    | 359,271,836   | 1.7%       | 353,416,943   | 0.4%       | 352,107,284   | -3.7%      | 365,507,027   | -2.5%      | 374,940,223   |
| Property           | 30,864,610    | 2.1%       | 30,242,239    | 1.8%       | 29,702,194    | -0.6%      | 29,873,438    | 1.6%       | 29,388,666    |
| Total Collections  | \$394,679,727 | 1.8%       | \$387,790,908 | 0.5%       | \$385,833,952 | -3.4%      | \$399,301,026 | -2.1%      | \$407,944,348 |

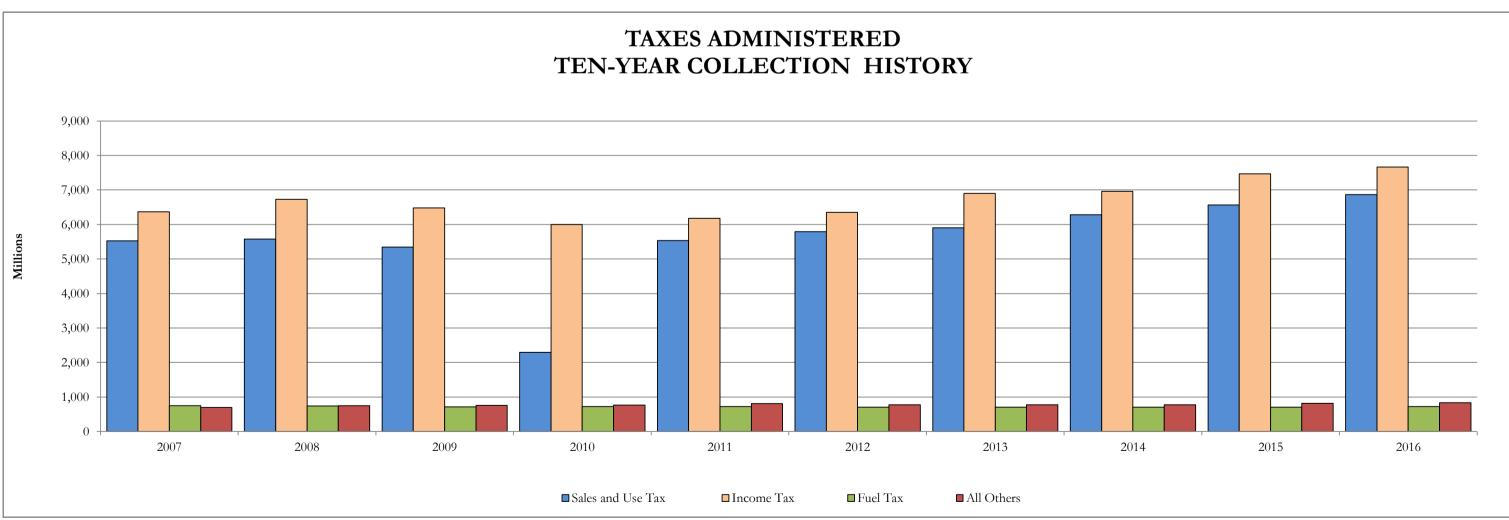
County Private Car collections were restated for Fiscal Years 2012-2015.

#### DEPARTMENT OF REVENUE COLLECTION HISTORY OF TAXES ADMINISTERED FOR THE LAST TEN FISCAL YEARS (2007 - 2016)

| TAX                        | 2016           | 2015           | 2014           | 2013           | 2012           | 2011           | 2010           | 2009           | 2008           | 2007           |
|----------------------------|----------------|----------------|----------------|----------------|----------------|----------------|----------------|----------------|----------------|----------------|
| Cigarette Tax (Note 1) \$  | 108,717,273    | 104,720,458    | 104,768,227    | 109,215,009    | 110,493,484    | 111,247,469    | 111,871,656    | 114,013,090    | 115,710,925    | 115,434,719    |
| Financial Institutions Tax | 29,826,447     | 24,813,508     | 29,391,617     | 22,370,109     | 17,863,494     | 28,765,582     | 11,006,515     | 7,301,231      | 13,571,410     | 9,544,007      |
| Fuel Tax                   | 726,175,748    | 705,045,943    | 705,185,594    | 708,516,232    | 708,359,017    | 719,655,115    | 720,777,387    | 717,026,190    | 742,177,802    | 744,154,322    |
| Income Tax                 | 7,668,266,088  | 7,463,060,672  | 6,962,298,200  | 6,899,735,325  | 6,354,025,788  | 6,179,208,464  | 5,997,433,014  | 6,477,641,980  | 6,732,576,614  | 6,368,529,819  |
| Insurance Tax              | 303,808,364    | 296,030,410    | 256,315,220    | 241,619,613    | 235,249,256    | 253,051,198    | 233,637,079    | 244,499,360    | 255,299,419    | 213,639,116    |
| Local Sales and Use Tax    | 3,277,995,153  | 3,134,151,262  | 2,950,216,385  | 2,710,095,629  | 2,657,636,085  | 2,522,963,192  | 2,298,017,458  | 2,284,307,264  | 2,311,806,597  | 2,206,008,170  |
| State Sales and Use Tax    | 3,588,844,184  | 3,430,314,960  | 3,331,915,715  | 3,192,624,294  | 3,131,793,823  | 3,007,369,328  | 2,951,026,637  | 3,061,095,719  | 3,266,917,096  | 3,317,153,244  |
| Other Taxes (Note 2)       | 394,679,727    | 387,790,908    | 385,833,952    | 399,301,026    | 407,944,348    | 414,456,903    | 405,695,473    | 388,052,409    | 362,295,945    | 354,114,033    |
| Total Tax Collections \$   | 16,098,312,984 | 15,545,928,121 | 14,725,924,910 | 14,283,477,237 | 13,623,365,295 | 13,236,717,251 | 12,729,465,219 | 13,293,937,243 | 13,800,305,897 | 13,328,536,930 |

Note 1: Cigarette Tax was restated for Fiscal Years 2007-2015.

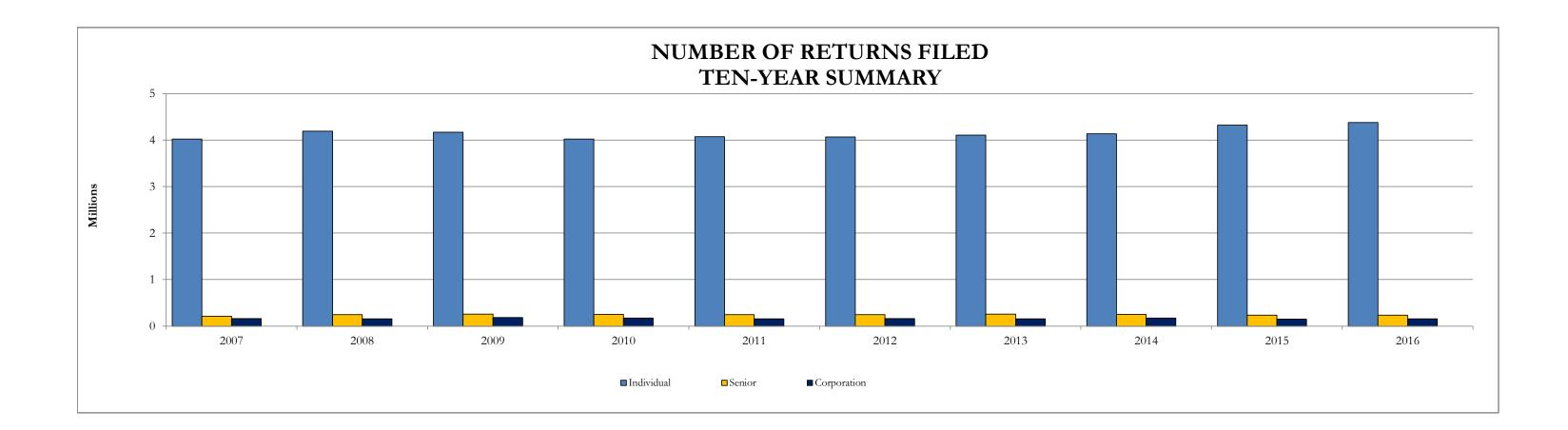
Note 2: Other Taxes was restated for Fiscal Years 2012-2015.



#### DEPARTMENT OF REVENUE INCOME TAX SUMMARY OF ACTIVITIES FOR THE LAST TEN FISCAL YEARS (2007 - 2016)

1

| TRANSACTION TYPE                | 2016            | 2015            | 2014            | 2013            | 2012            | 2011            | 2010            | 2009            | 2008            | 2007            |
|---------------------------------|-----------------|-----------------|-----------------|-----------------|-----------------|-----------------|-----------------|-----------------|-----------------|-----------------|
| INDIVIDUAL RETURNS:             |                 |                 |                 |                 |                 |                 |                 |                 |                 |                 |
| Number Filed (all types)        | 3,038,443       | 3,000,047       | 2,847,607       | 2,876,214       | 2,894,584       | 2,917,023       | 2,876,787       | 3,019,358       | 3,080,945       | 2,973,095       |
| Amount of Refunds               | \$997,852,627   | \$914,513,639   | \$932,439,876   | \$863,219,886   | \$915,301,718   | \$967,937,693   | \$1,029,825,212 | \$1,038,077,358 | \$885,277,959   | \$790,170,940   |
| WITHHOLDING:                    |                 |                 |                 |                 |                 |                 |                 |                 |                 |                 |
| Number Filed                    | 1,284,988       | 1,268,555       | 1,232,506       | 1,182,885       | 1,119,822       | 1,104,848       | 1,095,225       | 1,100,579       | 1,057,508       | 1,000,872       |
| Amount of Refunds               | \$25,709,157    | \$22,024,743    | \$8,806,486     | \$10,640,061    | \$11,151,221    | \$11,290,324    | \$10,833,308    | \$12,500,266    | \$8,873,329     | \$10,761,684    |
| FIDUCIARY:                      |                 |                 |                 |                 |                 |                 |                 |                 |                 |                 |
| Number Filed                    | 53,780          | 52,874          | 55,419          | 50,587          | 51,269          | 49,391          | 49,432          | 49,764          | 54,648          | 49,159          |
| Amount of Refunds               | \$8,955,538     | \$6,798,683     | \$7,714,077     | \$5,581,977     | \$4,350,753     | \$13,430,811    | \$9,579,927     | \$8,619,490     | \$5,911,391     | \$7,923,097     |
| SENIOR CITIZENS TAX<br>CREDITS: |                 |                 |                 |                 |                 |                 |                 |                 |                 |                 |
| Number of Claims Filed          | 232,734         | 237,149         | 249,751         | 255,550         | 246,592         | 246,227         | 249,450         | 259,876         | 246,713         | 213,915         |
| Amount of Refunds               | \$106,926,350   | \$104,810,266   | \$101,561,121   | \$113,962,551   | \$117,603,638   | \$114,887,118   | \$118,594,589   | \$118,573,853   | \$100,164,994   | \$93,118,747    |
| <b>CORPORATION RETURNS:</b>     |                 |                 |                 |                 |                 |                 |                 |                 |                 |                 |
| Number Filed                    | 155,339         | 148,798         | 171,263         | 157,939         | 160,203         | 157,378         | 173,748         | 183,792         | 157,819         | 159,234         |
| Amount of Refunds               | \$181,455,603   | \$120,493,356   | \$142,742,119   | \$108,716,882   | \$157,036,757   | \$149,583,660   | \$212,910,795   | \$164,040,814   | \$150,611,603   | \$172,367,321   |
| TOTAL (Memorandum Only):        |                 |                 |                 |                 |                 |                 |                 |                 |                 |                 |
| Number Filed (all types)        | 4,765,284       | 4,707,423       | 4,556,546       | 4,523,175       | 4,472,470       | 4,474,867       | 4,444,642       | 4,613,369       | 4,597,633       | 4,396,275       |
| Amount of Refunds (all types)   | \$1,320,899,275 | \$1,168,640,687 | \$1,193,263,679 | \$1,102,121,357 | \$1,205,444,087 | \$1,257,129,606 | \$1,381,743,831 | \$1,341,811,781 | \$1,150,839,276 | \$1,074,341,789 |



Missouri Department of Revenue

# Fees Administered

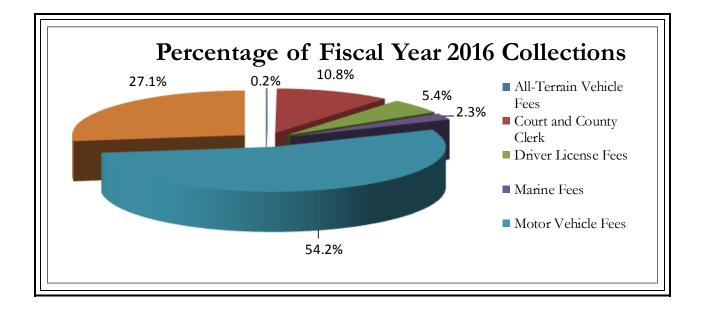
Fiscal Year Ended June 30, 2016

The Fees Administered schedules contain a brief description of the fee and the amount collected in Fiscal Year 2016 by the Department of Revenue. The schedules are grouped in the following categories: All-Terrain Vehicle Fees; County Clerk and Recorder Fees; Driver License Fees; Marine Fees; Motor Vehicle Fees; and Other Fees.



### SUMMARY OF FEES ADMINISTERED

|                          | FY16 Amount   | FY15 Amount   | Percent<br>Increase/ |  |
|--------------------------|---------------|---------------|----------------------|--|
|                          | Collected     | Collected     | Decrease             |  |
| All-Terrain Vehicle Fees | \$591,169     | \$611,969     | -3.4 %               |  |
| Court and County Clerk   |               |               |                      |  |
| and Recorder Fees        | 42,353,967    | 45,869,517    | -7.7                 |  |
| Driver License Fees      | 21,095,764    | 22,238,669    | -5.1                 |  |
| Marine Fees              | 9,068,256     | 8,764,913     | 3.5                  |  |
| Motor Vehicle Fees       | 212,296,977   | 203,275,570   | 4.4                  |  |
| Other Fees               | 106,163,606   | 108,471,874   | -2.1                 |  |
| Total Collections        | \$391,569,739 | \$389,232,512 | 0.6 %                |  |



### **ALL-TERRAIN VEHICLE FEES**

#### Certificate of Title Fee

This is a fee imposed for the issuance of a certificate of ownership on an all-terrain vehicle. Citizens must obtain a certificate of ownership/title prior to the registration of an all-terrain vehicle. The fee is authorized by Section 301.700, RSMo. Disposition of the fee is to the General Fund.

#### **Registration/Decal Fee**

This is a fee imposed for the registration of all-terrain vehicles. The registration is valid for a period of three years. The fee is authorized by Section 301.711, RSMo. Disposition of the fee is to the General Fund.

A twenty five cent railroad crossing safety fee is imposed on owners of all-terrain vehicles (treated as motor vehicles) upon registration or renewal of an all-terrain vehicle. The fee is authorized by Section 389.612, RSMo. Disposition of the fee is to the State Highways and Transportation Department Fund Grade Crossing Safety Account.

#### Miscellaneous Fees/Penalties

These fees include title and renewal penalties. Disposition of the fees is to the General Fund.

|                      |           | Percent of |           | Percent of |           | Percent of |           | Percent of |           |
|----------------------|-----------|------------|-----------|------------|-----------|------------|-----------|------------|-----------|
| Fee Type             | FY2016    | Change     | FY2015    | Change     | FY2014    | Change     | FY2013    | Change     | FY2012    |
| Certificate of Title | \$115,509 | -5.7%      | \$122,429 | 1.4%       | \$120,764 | -3.0%      | \$124,492 | -10.2%     | \$138,557 |
| Registration/Decal   | 232,324   | -3.0%      | 239,451   | -4.6%      | 250,919   | -3.1%      | 258,974   | -3.9%      | 269,530   |
| Misc/Penalties       | 243,336   | -2.7%      | 250,089   | -6.1%      | 266,438   | -2.9%      | 274,312   | -19.8%     | 342,239   |
| Total Collections    | \$591,169 | -3.4%      | \$611,969 | -4.1%      | \$638,121 | -3.0%      | \$657,778 | -12.3%     | \$750,326 |

Processing fee amounts for all-terrain vehicles are included in the marine processing fee amounts on page 27 because a break-out is not available.

## COURT AND COUNTY CLERK AND RECORDER FEES

#### Associate/Probate Court Fee

These are fees charged by municipal, associate circuit, and probate courts for the services provided by the court clerk's office. The fee is authorized by Section 488.012, RSMo. Disposition of the fee is to the General Fund.

#### **Brain Injury Fee**

This is a \$2 surcharge collected by court clerks in all criminal cases. This fee is authorized by Section 304.028, RSMo. Disposition of the fee is to the Brain Injury Fund. The Brain Injury Fund was formally known as the Head Injury Fund.

#### Circuit Clerk Fee

This is a fee charged by circuit clerks for the services provided by the circuit clerk's office. The fee is authorized by Section 488.012, RSMo. Disposition of the fee is to the General Fund.

#### **Court Automation Fee**

This is a fee collected by circuit and associate circuit courts. The fee is authorized by Section 488.027, RSMo. Disposition of the fee is to the Statewide Court Automation Fund.

#### Crime Victims' Fee

These are fees assessed as costs in each court proceeding. Disposition of the fees is to the State Forensic Laboratory Fund, Services to Victims' Fund, and Crime Victims' Compensation Fund. See Fund Descriptions, pages 94 and 102, for the respective authorizations and assessment amounts.

#### **Deputy Sheriff Salary Supplementation**

This is a fee collected by sheriffs for service of any summons, writ, subpoena, or other order of the court. The fee is authorized by Section 57.280, RSMo. Disposition of the fee is to the Deputy Sheriff Salary Supplementation Fund.

#### **DNA Post Conviction**

This is a fee collected by court clerks when a person in the custody of the Department of Corrections claiming that forensic DNA testing will demonstrate the person's innocence files a post-conviction motion in the sentencing court seeking such testing. The fee is authorized by Section 547.035, RSMo. Disposition of the fee is to the General Fund.

#### **DNA Profiling Analysis Fee**

This is an additional surcharge collected by court clerks in felony or misdemeanor cases. The fee is authorized by Section 488.5050, RSMo. Disposition of the fee is to the DNA Profiling Analysis Fund.

#### **Domestic Relations Resolution Fee**

This is a fee collected by court clerks for filings of actions for the dissolution of marriage. The fee is authorized by Section 452.552, RSMo. Disposition of the fee is to the Domestic Relations Resolution Fund.

#### Drug Test Lab Surcharge

This is a surcharge, authorized by Section 488.029 RSMo, assessed in all criminal cases for any violation of Chapter 195, RSMo, in which a crime laboratory makes analysis of a controlled substance. No surcharges are assessed when the costs are waived or are to be paid by the state or when a criminal proceeding or the defendant has been dismissed by the court. Disposition of the surcharge is to the State Forensic Laboratory Fund.

#### Independent Living Center Fee

This is a fee collected by the courts in all criminal cases including violations of any county ordinance or any violation of traffic laws, including an infraction. The fee is authorized by Section 488.5332, RSMo. Disposition of the fee is to the Independent Living Center Fund.

#### Merchant License Fee

This is a fee for the issuance of a license to conduct business as a merchant. The fee is authorized by Section 150.150, RSMo. Disposition of the fee is to the General Fund.

#### Missouri CASA (Court Appointed Special Advocate) Fee

This is an additional surcharge collected by associate and circuit courts for each domestic relations petition filed. The fee is authorized by Section 488.636, RSMo. Disposition of the fee is to the Missouri CASA Fund.

#### **MODEX Fee**

This is a fee collected by sheriffs, county marshals, or other officers for services rendered in criminal cases and in all proceedings for contempt or attachment. The fee is authorized by Section 488.5320, RSMo. Disposition of the fee is 50 percent to the Inmate Prisoner Detainee Security Fund and 50 percent to the MODEX Fund if the case is disposed of by a violations bureau. If the county or municipal subdivision has not established an inmate security fund, the MODEX Fund receives 100 percent of the fees.

#### Motorcycle Safety Fee

This is a fee collected by the courts from violators of Missouri laws or municipal or county ordinances. The fee is authorized by Section 302.137, RSMo. Disposition of the fee is to the Motorcycle Safety Trust Fund.

#### **Prosecuting Attorney Fees**

This is a \$1 surcharge assessed in each criminal court proceeding filed in the state. The fee is authorized by Section 56.765, RSMo. Disposition of the fee is 50 percent to the Missouri Office of Prosecution Services Fund and 50 percent to the county treasurers.

#### Putative Father Registry Fee

This is a fee collected by courts for a petition for adoption. The fee is authorized by Section 453.020 RSMo. Disposition of the fee is to the Putative Father Registry Fund.

#### **Recorders Fees**

These are fees collected from county recorders of deeds throughout the state. These fees are deposited into the following funds:

- The Children's Trust Fund receives fees charged by county recorders of deeds for the issuance of marriage licenses. The fee is authorized by Section 451.151, RSMo.
- The Local Records Preservation Fund receives 25 percent of a \$4 fee charged by county recorders of deeds for the recording of any document. The fee is authorized by Section 59.319, RSMo.
- The Missouri Land Survey Fund receives 25 percent of a \$4 fee charged by county recorders of deeds for the recording of any document. The fee is authorized by Section 59.319, RSMo.
- The Missouri Housing Trust Fund receives an additional \$3 fee for the recording of any document. The fee is authorized by Section 59.319, RSMo.
- The Statutory County Recorder's Fund receives \$2 of an additional \$5 fee charged by county recorders of deeds for the recording of any document and disburses the funds to qualifying counties. The collecting county retains \$3 of this fee. The fee is authorized by Section 59.800, RSMo.

#### School Building Revolving Forfeitures

As authorized by Section 166.131, RSMo, the School Building Revolving Fund receives proceeds from forfeitures of bonds posted for breach of penal laws. The county treasurers hold the forfeiture proceeds and annually transmit them to the Missouri Department of Revenue.

#### Spinal Cord Injury Fee

This is a \$2 surcharge assessed in all criminal cases involving violation of any county ordinance or any violation of criminal or traffic laws of this state. The fee is authorized by Section 304.027, RSMo. Disposition of the fee is to the Spinal Cord Injury Fund.

#### FEES ADMINISTERED

|                           |              | Percent of |              | Percent of |              | Percent of |              | Percent of |              |
|---------------------------|--------------|------------|--------------|------------|--------------|------------|--------------|------------|--------------|
| Fee Type                  | FY2016       | Change     | FY2015       | Change     | FY2014       | Change     | FY2013       | Change     | FY2012       |
| Associate/Probate         | \$1,701,119  | 1.1%       | \$1,681,867  | -7.6%      | \$1,819,351  | -2.9%      | \$1,873,831  | 1.2%       | \$1,851,892  |
| Brain Injury              | 628,587      | -3.8%      | 653,662      | -8.8%      | 716,851      | -3.6%      | 743,967      | -2.5%      | 762,679      |
| Circuit Clerk             | 9,915,549    | -14.2%     | 11,560,490   | 14.0%      | 10,143,712   | -6.0%      | 10,789,293   | -1.9%      | 10,995,127   |
| Court Automation          | 4,417,241    | -2.1%      | 4,514,176    | -3.1%      | 4,657,527    | -5.7%      | 4,938,423    | -1.3%      | 5,000,936    |
| Crime Victims'            | 8,539,838    | -16.3%     | 10,197,933   | -3.8%      | 10,605,814   | -2.0%      | 10,824,126   | 1.8%       | 10,634,659   |
| Deputy Sheriff            | 2,962,633    | -9.4%      | 3,270,133    | -9.3%      | 3,603,760    | -11.9%     | 4,090,529    | -9.6%      | 4,524,028    |
| DNA Post Conviction Test  |              | -100.0%    | 171          | 100.0%     |              |            |              |            |              |
| DNA Profiling             | 1,224,606    | -4.3%      | 1,279,702    | -3.3%      | 1,323,673    | -0.5%      | 1,329,950    | 5.1%       | 1,265,898    |
| Domestic Relations        | 212,424      | 0.9%       | 210,476      | 0.3%       | 209,775      | -4.3%      | 219,305      | -3.9%      | 228,200      |
| Drug Lab Test             | 347,398      | -18.6%     | 426,708      | -0.3%      | 427,964      | 2.8%       | 416,339      | 29.0%      | 322,651      |
| Independent Living Center | 314,325      | -4.8%      | 330,166      | -7.8%      | 358,047      | -3.8%      | 372,255      | -2.5%      | 381,663      |
| Merchant License          | 2,852        | -5.6%      | 3,020        | -70.2%     | 10,133       | 175.1%     | 3,684        | -17.8%     | 4,481        |
| Missouri CASA             | 76,283       | 0.4%       | 75,947       | 1.0%       | 75,204       | -3.5%      | 77,906       | -6.3%      | 83,163       |
| MODEX                     | 741,393      | 3.3%       | 717,367      | 27.4%      | 562,973      | 100.0%     |              |            |              |
| Motorcycle                | 314,129      | -4.0%      | 327,337      | -8.8%      | 358,910      | -3.5%      | 372,040      | -2.5%      | 381,393      |
| Prosecuting Attorney      | 283,481      | -16.7%     | 340,379      | -11.0%     | 382,353      | -17.0%     | 460,656      | -5.4%      | 486,738      |
| Putative Father           | 135,477      | 9.8%       | 123,363      | 0.7%       | 122,537      | -0.4%      | 123,090      | -1.3%      | 124,770      |
| Recorders                 | 8,597,142    | 3.4%       | 8,314,148    | -3.4%      | 8,607,793    | -14.1%     | 10,024,229   | 11.3%      | 9,007,133    |
| School Building           | 1,311,730    | 10.4%      | 1,187,781    | -0.9%      | 1,198,351    | 5.5%       | 1,136,326    | -63.3%     | 3,099,385    |
| Spinal Cord Injury        | 627,760      | -4.1%      | 654,691      | -8.7%      | 717,329      | -3.6%      | 744,090      | -2.7%      | 765,060      |
| Total Collections         | \$42,353,967 | -7.7%      | \$45,869,517 | -0.1%      | \$45,902,057 | -5.4%      | \$48,540,039 | -2.8%      | \$49,919,862 |

### **DRIVER LICENSE FEES**

#### Blindness Education, Screening, and Treatment Contribution

This is a voluntary contribution to promote a blindness education, screening, and treatment program. Applicants obtaining a driver license may contribute \$1 at the time of issuance or renewal. The donation is authorized by Section 302.171, RSMo. Disposition of the contribution is to the Blindness Education, Screening, and Treatment Program Fund.

#### Commercial Driver License (CDL) Road/Written Test Fee

This is a fee imposed on applicants for a commercial driver license for administration of the road and written tests. The fee is authorized by Section 302.720, RSMo. Disposition of the fee is to the State Highways and Transportation Department Fund and the increased fee to the State Road Fund (75 percent) and the agency fund Fuel Tax and Bonds Non-State Fund (25 percent), which distributes its portion to the cities and counties.

#### Driver License Issuance and Renewal Fees

This is a fee imposed every three years or six years on operators of motor vehicles in the state of Missouri for the issuance of a driver license. The fee is authorized by Sections 302.177 and 302.735, RSMo. Disposition of the fee (for a new license or renewal) is to the State Highways and Transportation Department Fund and the increased fee to the State Road Fund (75 percent) and the agency fund Fuel Tax and Bonds Non-State Fund (25 percent), which distributes its portion to the cities and counties. Disposition of the fee for a duplicate license is to the General Fund.

#### Identification Card (ID) Fee

This is a fee charged for the issuance of a nondriver identification card. The fee is authorized by Section 302.181, RSMo. Disposition of the fee is to the General Fund.

#### **Instruction Permit Fee**

This is a fee imposed for the issuance of a temporary instruction permit or a restricted instruction permit. The fee is authorized by Sections 302.130, 302.140, and 302.720, RSMo. Disposition of the fee is to the State Highways and Transportation Department Fund and Motorcycle Safety Trust Fund and the increased fee to the State Road Fund (75 percent) and the agency fund Fuel Tax and Bonds Non-State Fund (25 percent), which distributes its portion to the cities and counties. Disposition of the fee for a duplicate permit is to the General Fund.

#### **Organ Donor Contribution**

This is a voluntary contribution to promote the Organ Donor Program. Applicants for a driver license are given the opportunity to make a donation of \$1 at the time of issuance or renewal. The donation is authorized by Section 302.171, RSMo. Disposition of the contribution is to the Organ Donor Program Fund.

#### **Processing Fee**

This is a fee imposed for the issuance of licenses and other documents. This fee is authorized by Section 136.055, RSMo. Disposition of the fee is to the State Road Fund (75 percent) and the agency fund Fuel Tax and Bonds Non-State Fund (25 percent) which distributes its portion to the cities and counties.

#### **Reinstatement Fee**

This is a fee imposed to have a license or privilege to operate a motor vehicle reinstated once it has been suspended or revoked. The fee is authorized by Section 302.304, RSMo. Disposition of the fee is to the State Road Fund and the increased fee to the State Road Fund (75 percent) and the agency fund Fuel Tax and Bonds Non-State Fund (25 percent), which distributes its portion to the cities and counties.

#### **Miscellaneous Fees**

These are various fees including bad check overpays and service charges, third party tester fees, boater ID indicator fees, and excess fees. Disposition of the fees is to the General Fund, and highway related fees to the State Highways and Transportation Department Fund, and any increased fees to the State Road Fund (75 percent) and the agency fund, Fuel Tax and Bonds Non-State Fund (25 percent) which distributes its portion to the cities and counties.

|                           |              | Percent of |              | Percent of |              | Percent of |              | Percent of |              |
|---------------------------|--------------|------------|--------------|------------|--------------|------------|--------------|------------|--------------|
| Fee Type                  | FY2016       | Change     | FY2015       | Change     | FY2014       | Change     | FY2013       | Change     | FY2012       |
| Blindness Education       | \$73,468     | -2.9%      | \$75,633     | -1.9%      | \$77,087     | -13.9%     | \$89,496     | 9.1%       | \$82,066     |
| CDL Testing               | 898,475      | 1.1%       | 888,650      | 9.5%       | 811,375      | 2.1%       | 794,775      | 3.5%       | 767,850      |
| Driver Licenses Issued    |              |            |              |            |              |            |              |            |              |
| Operator (Class F)        | 11,670,248   | -3.8%      | 12,132,956   | 18.5%      | 10,234,694   | -7.4%      | 11,053,125   | -10.1%     | 12,301,159   |
| For Hire (Class E)        | 2,415,001    | -7.1%      | 2,600,205    | 21.2%      | 2,146,025    | 4.4%       | 2,056,475    | -15.0%     | 2,418,230    |
| Commercial (Class A, B, C | 2,210,621    | -4.9%      | 2,324,649    | 0.6%       | 2,310,393    | 5.0%       | 2,199,429    | -7.4%      | 2,374,665    |
| Motorcycle (Class M)      | 2,013        | 25.4%      | 1,605        | -3.6%      | 1,665        | 32.7%      | 1,255        | 26.8%      | 990          |
| Identification Card Fee   | 1,173,297    | 3.9%       | 1,129,164    | 6.1%       | 1,064,619    | -20.5%     | 1,339,339    | -2.6%      | 1,375,541    |
| Instruction Permit Fee    | 254,882      | 0.4%       | 253,822      | 7.4%       | 236,290      | 4.5%       | 226,063      | -4.2%      | 236,080      |
| Organ Donor               | 104,634      | -7.5%      | 113,119      | -5.0%      | 119,051      | -11.5%     | 134,541      | 17.4%      | 114,561      |
| Processing Fee            | 31,402       | -9.5%      | 34,704       | 33.6%      | 25,980       | -19.0%     | 32,080       | -19.3%     | 39,746       |
| Reinstatement Fee         | 2,234,358    | -15.8%     | 2,655,051    | 1.4%       | 2,618,955    | -0.2%      | 2,623,744    | -4.0%      | 2,732,317    |
| Miscellaneous             | 27,365       | -6.0%      | 29,111       | -20.2%     | 36,482       | 7.9%       | 33,812       | -6.6%      | 36,209       |
| Total Collections         | \$21,095,764 | -5.1%      | \$22,238,669 | 13.0%      | \$19,682,616 | -4.4%      | \$20,584,134 | -8.4%      | \$22,479,414 |

### MARINE FEES

#### Certificate of Title Fee

This is a fee imposed for the issuance of a certificate of ownership on a watercraft or outboard motor. Citizens must obtain a certificate of ownership/title prior to the registration of a watercraft or outboard motor. A certificate of title application must be made within 60 days after the vessel or outboard motor is acquired or brought into the state. The fee is authorized by Sections 306.015 and 306.535, RSMo. Disposition of the fee is to the General Fund.

#### **Processing Fee**

This is a fee imposed for the issuance of registrations, titles, and other documents. This fee is authorized by Section 136.055, RSMo. Disposition of the fee is to the General Fund.

#### **Registration/Decal Fee**

This is a fee imposed every third year on the owner of a watercraft to obtain its registration. There is a onetime fee per owner of an outboard motor to obtain an outboard motor decal. The Motor Vehicle Bureau confirms the registration of a watercraft or outboard motor by issuing a decal. The fee is authorized by Sections 306.030 and 306.535, RSMo. Disposition of the first two million dollars collected annually is to the General Fund. Fees collected in excess of two million dollars are deposited to the Missouri Water Patrol Division Fund.

#### Miscellaneous Fees

These are various fees, including title penalties and replacement decal fees. Disposition of the fees is to the General Fund.

|                      |             | Percent of |             | Percent of |             | Percent of |             | Percent of |             |
|----------------------|-------------|------------|-------------|------------|-------------|------------|-------------|------------|-------------|
| Fee Type             | FY2016      | Change     | FY2015      | Change     | FY2014      | Change     | FY2013      | Change     | FY2012      |
| Certificate of Title | \$500,788   | 0.9%       | \$496,343   | 2.8%       | \$482,829   | 1.9%       | \$473,599   | -8.7%      | \$518,624   |
| Processing *         | 1,475,811   | -0.3%      | 1,480,545   | 4.7%       | 1,413,627   | 3.9%       | 1,360,784   | 3.0%       | 1,321,350   |
| Registration/Decal   | 6,916,017   | 4.4%       | 6,625,722   | 3.9%       | 6,378,966   | 6.0%       | 6,016,083   | -8.4%      | 6,567,195   |
| Miscellaneous        | 175,640     | 8.2%       | 162,303     | 2.4%       | 158,423     | 5.8%       | 149,736     | -8.5%      | 163,631     |
| Total Collections    | \$9,068,256 | 3.5%       | \$8,764,913 | 3.9%       | \$8,433,845 | 5.4%       | \$8,000,202 | -6.7%      | \$8,570,800 |

\*Processing Fee also includes all-terrain vehicles, manufactured housing, and Notice of Lien transactions, as a breakout is not available.

### **MOTOR VEHICLE FEES**

#### Alternative Fuel Decal Fee

This is an annual fee imposed for the issuance of a decal, in lieu of tax, for motor vehicles that are passenger cars or commercial motor vehicles that are powered by liquefied petroleum gas, natural gas, or electricity. The fee is authorized by Section 142.869, RSMo. Disposition of the fee is to the State Road Fund (75 percent) and the agency fund, Fuel Tax and Bonds Non-State Fund (25 percent) which distributes its portion to the cities and counties.

#### Antiterrorism Contribution

This is a fee imposed by the Missouri Office of Homeland Security to vehicle owners applying for a Fight Terrorism specialty plate. The fee is authorized by Section 301.3123, RSMo. Disposition of the fee is to the Antiterrorism Fund.

#### Blindness Education, Screening, and Treatment Contribution

This is a voluntary contribution to promote a blindness education, screening, and treatment program. Applicants registering a motor vehicle or trailer may contribute \$1 at the time of issuance or renewal. The donation is authorized by Section 301.020, RSMo. Disposition of the contribution is to the Blindness Education, Screening, and Treatment Program Fund.

#### **Breast Cancer Awareness Contribution**

This is a \$25 fee imposed by the Missouri Department of Health and Senior Services to vehicle owners applying for a Breast Cancer Awareness specialty plate. The fee is authorized by Section 301.3084, RSMo. Disposition of the fee is to the Missouri Public Health Services Fund.

#### **Certificate of Title Fee**

This is a fee imposed for the issuance of a certificate of ownership on any motor vehicle or trailer. Citizens must obtain a certificate of ownership/title prior to the registration of a vehicle or trailer. The fee is authorized by Section 301.190, RSMo. Disposition of the fee (with the exception of duplicate transactions) is to the State Highways and Transportation Department Fund and the increased fee to the State Road Fund (75 percent) and the agency fund, Fuel Tax and Bonds Non-State Fund (25 percent) which distributes its portion to the cities and counties. Disposition of the duplicates is to the General Fund.

#### **Children's Trust Contribution**

This is a fee imposed by the Children's Trust Fund Board to vehicle owners applying for a Children's Trust Fund specialty plate. The fee is authorized by Section 301.463, RSMo. Disposition of the fee is to the Children's Trust Fund.

#### **Duplicate Plate Fee**

This is a fee imposed for the issuance of a duplicate number plate in the event of the loss, theft, mutilation, or destruction of such a plate. The fee is authorized by Section 301.300, RSMo. Disposition of the fee is to the General Fund.

#### License Transfer Fee

This is a \$2 fee imposed on owners of motor vehicles when transferring registration from one motor vehicle to another. This fee is authorized by 301.140, RSMo. Disposition of the fee is to the State Highways and Transportation Department Fund.

#### Motor Vehicle Maintenance Trip Permit Fee

This is a \$5 fee imposed for the issuance of a temporary maintenance permit as a supplement to a local commercial license allowing operation of an empty vehicle to or from a place of repair or maintenance for a ten-day period. The fee is authorized by Section 301.175 RSMo. Disposition of the original fee is to the State Highways and Transportation Department Fund and the increased fee to the State Road Fund (75 percent) and the agency fund, Fuel Tax and Bonds Non-State Fund (25 percent) which distributes its portion to the cities and counties.

#### **Organ Donor Contribution**

This is a voluntary contribution to promote the Organ Donor Program. Applicants registering a motor vehicle or trailer may make a donation at the time of issuance or renewal. The donation is authorized by Section 302.020, RSMo. Disposition of the contribution is to the Organ Donor Program Fund.

#### **Plate Reservation Fee**

This is a \$15 fee for the application and issuance of personalized license plates. This fee is authorized by Section 301.144, RSMo. Disposition of the original fee is to the State Highways and Transportation Department Fund and the increased fee to the State Road Fund (75 percent) and the agency fund, Fuel Tax and Bonds Non-State Fund (25 percent) which distributes its portion to the cities and counties.

#### **Processing Fee**

This is a fee imposed for the issuance of registrations, titles, and other documents. This fee is authorized by Section 136.055, RSMo. Disposition of the fee is to the State Road Fund (75 percent) and the agency fund, Fuel Tax and Bonds Non-State Fund (25 percent) which distributes its portion to the cities and counties.

#### **Registration Fee**

This is a one or two year fee imposed for the registration of motor vehicles. The fee is variable based upon the gross weight of property carrying commercial vehicles, horsepower of motor vehicles other than commercial, or seating capacity for passenger-carrying commercial motor vehicles. The fee is authorized by Sections 301.040 to 301.090, RSMo. Disposition of the original fee is to the State Highways and Transportation Department Fund and the increased fee to the State Road Fund (75 percent) and the agency fund, Fuel Tax and Bonds Non-State Fund (25 percent) which distributes its portion to the cities and counties.

A twenty-five cent railroad crossing safety fee is imposed on the owner of a motor vehicle upon registration or renewal of a motor vehicle. The fee is authorized by Section 389.612, RSMo. Disposition of the fee is to the State Highways and Transportation Department Fund Grade Crossing Safety Account.

#### **Renewal Penalty Fee**

This is a penalty fee of \$5 and is to be paid on all delinquent registrations. This fee is authorized by Section 301.050, RSMo. Disposition of the original fee is to State Highways and Transportation Department Fund and the increased fee to the State Road Fund (75 percent) and the agency fund, Fuel Tax and Bonds Non-State Fund (25 percent) which distributes its portion to the cities and counties.

#### **Specialty Plate**

This is a fee the Department of Revenue collects from organizations submitting an application to establish a specialty plate. The fee is authorized by Section 301.3150, RSMo. Disposition of the fee is to the Department of Revenue Specialty Plate Fund.

#### **Title Penalty Fee**

This is a penalty fee of \$25 for every 30 days in which an application for the certificate of title is not made for motor vehicles or trailers. The fee is not to exceed \$200. This fee is authorized by Section 301.190, RSMo. Disposition of the fee is to the General Fund.

#### World War I Memorial Contribution

This is a voluntary contribution to the World War I Memorial Trust Fund. Applicants for a military license plate are given the opportunity to make a donation of \$10 at the time of issuance or renewal. Applicants applying for a license plate, other than a military license, may make a voluntary contribution of \$1. The donations are authorized by Section 301.3033, RSMo. Disposition of the contribution is to the World War I Memorial Trust Fund.

#### World War II Memorial Contribution

This was a voluntary contribution to the World War II Memorial Trust Fund. Applicants for a military license plate were given the opportunity to make a donation of \$10 at the time of issuance or renewal. The donation was authorized by Section 301.3031, RSMo. Effective August 28, 2013, pursuant to Section 301.3033, RSMo, monetary donations for a military license plate are deposited to the World War I Memorial Trust Fund.

#### **Miscellaneous Fees**

These are various fees including motor vehicle dealer plate fees, disabled placard fees, salvage inspection fees, and additional horsepower fees. Disposition of the fees is to the General Fund or the State Highways and Transportation Department Fund and any increased fees to the State Road Fund (75 percent) and the agency fund, Fuel Tax and Bonds Non-State Fund (25 percent) which distributes its portion to the cities and counties.

#### FEES ADMINISTERED

|                         |               | Percent of |               | Percent of |               | Percent of |               | Percent of |               |
|-------------------------|---------------|------------|---------------|------------|---------------|------------|---------------|------------|---------------|
| Fee Type                | FY2016        | Change     | FY2015        | Change     | FY2014        | Change     | FY2013        | Change     | FY2012        |
| Alt. Fuel Decal         | \$334,622     | -9.8%      | \$371,161     | 17.4%      | \$316,157     | 26.2%      | \$250,459     | 67.9%      | \$149,175     |
| Antiterrorism           | 3,807         | -5.4%      | 4,025         | -3.2%      | 4,156         | -5.4%      | 4,393         | -3.9%      | 4,571         |
| Blindness Education     | 107,926       | -2.8%      | 111,039       | -19.6%     | 138,053       | -27.6%     | 190,710       | 22.8%      | 155,292       |
| Breast Cancer Awareness | 18,240        | -8.0%      | 19,825        | 26.8%      | 15,641        | 169.6%     | 5,802         | 100.0%     |               |
| Certificate of Title    | 17,015,489    | 2.9%       | 16,528,154    | 2.3%       | 16,150,041    | 2.2%       | 15,801,558    | -0.7%      | 15,909,400    |
| Children's Trust        | 139,238       | -8.8%      | 152,756       | 4.0%       | 146,870       | -10.9%     | 164,906       | 4.9%       | 157,189       |
| Duplicate Plate         | 259,168       | 1.8%       | 254,602       | -9.1%      | 280,199       | -27.9%     | 388,813       | -1.3%      | 393,794       |
| License Transfer        | 612,729       | -0.1%      | 613,423       | 1.4%       | 605,052       | 1.2%       | 597,738       | -1.3%      | 605,784       |
| MV Trip Permit          | 556,216       | 5.3%       | 528,407       | 9.7%       | 481,535       | -15.2%     | 568,083       | -7.8%      | 615,931       |
| Organ Donor             | 135,819       | -9.8%      | 150,525       | -17.6%     | 182,584       | -23.6%     | 238,986       | 23.4%      | 193,604       |
| Plate Reservation       | 2,528,294     | -0.3%      | 2,534,763     | 7.3%       | 2,362,552     | -3.1%      | 2,438,732     | 6.1%       | 2,298,277     |
| Processing Fee          | 1,784,202     | 4.0%       | 1,715,637     | 1.0%       | 1,699,002     | 2.0%       | 1,665,078     | 5.9%       | 1,572,490     |
| Registration            | 167,213,401   | 4.8%       | 159,483,165   | 1.9%       | 156,473,849   | 1.3%       | 154,524,093   | -0.3%      | 154,981,012   |
| Renewal Penalty         | 2,455,985     | -0.4%      | 2,467,036     | -1.8%      | 2,513,377     | 0.8%       | 2,494,512     | 1.2%       | 2,464,816     |
| Specialty Plate         | 15,375        | 6050.0%    | 250           | -97.5%     | 10,125        | -50.0%     | 20,250        | 293.2%     | 5,150         |
| Title Penalty           | 17,575,160    | 4.2%       | 16,868,945    | 1.3%       | 16,657,523    | 7.6%       | 15,475,939    | 2.0%       | 15,170,498    |
| World War I             | 115,044       | 10.3%      | 104,307       | 10.6%      | 94,337        | 100.0%     |               |            |               |
| World War II            | 208           | -80.0%     | 1,039         | -88.6%     | 9,075         | -80.1%     | 45,670        | -3.1%      | 47,139        |
| Miscellaneous           | 1,426,054     | 4.4%       | 1,366,511     | -0.3%      | 1,370,625     | -2.9%      | 1,410,894     | -9.6%      | 1,560,843     |
| Total Collections       | \$212,296,977 | 4.4%       | \$203,275,570 | 1.9%       | \$199,510,753 | 1.6%       | \$196,286,616 | 0.0%       | \$196,284,965 |

# **OTHER FEES**

# **Battery Fee**

This is a fee charged on the purchase of lead-acid batteries. The fee is authorized by Section 260.262, RSMo. Disposition of the fee (less 6 percent retained by the seller) is 96 percent to the Hazardous Waste Fund and 4 percent to the General Fund.

## Boll Weevil Suppression and Eradication Fee

This is an assessment on cotton growers by the Missouri Department of Agriculture. The fee is authorized by Section 263.537, RSMo. Disposition of the fee is 99 percent to the Missouri Cotton Growers Organization and 1 percent to the Boll Weevil Suppression and Eradication Fund.

# **Criminal Records Check Fee**

This is a fee the Department of Revenue collects on behalf of the Missouri State Highway Patrol's central repository for criminal records checks and fingerprint searches. This fee is authorized by Section 43.540, RSMo. Disposition of the fee is to the Criminal Record System Fund.

## **Contract Office Penalties**

This is a fee the Department of Revenue assesses contract offices for violations to contract provisions. Disposition of the fee is to the General Fund.

# Contract Office Return to State

This is an optional donation the Department of Revenue receives from contract offices. A contract office may return a portion of the processing fees it charges citizens for processing motor vehicle and driver license transactions. The contractor stipulates the amount it will return to the state in its bid response. Disposition of the fee is to the General Fund.

# **Excess Traffic Fines**

Pursuant to Section 302.341, RSMo, if any city, town, or village obtains more than 30 percent of its annual operating general revenue from fines and court costs from traffic violations occurring on state highways, the city, town, or village must send the excess to the Department of Revenue. Disposition of the funds is through the agency fund Excess Traffic Fines to school districts within the county in which the fines were collected. During the first regular session of the 98<sup>th</sup> General Assembly, Section 302.341.2, RSMo was repealed and replaced by Section 479.359, RSMo

# **Gaming Admission Fee**

This is a fee charged to excursion boat licensees for each person embarking on an excursion gambling boat. The fee is authorized by Section 313.820, RSMo. Disposition of the fee is 50 percent to the Gaming Commission Fund and 50 percent to the home dock cities and counties.

# Motor Vehicle Commission Fee

This is a fee for the issuance of a license to manufacturers, motor vehicle dealers, and boat dealers. The fee is authorized by Section 301.553, RSMo. Disposition of the fee is to the Motor Vehicle Commission Fund.

# **Petroleum Inspection Fee**

This is a fee imposed on all fuel imported into this state or removed from terminals in this state. The funds are used for the inspection of motor fuels. The fee is authorized by Section 414.082, RSMo. Disposition of the fee is to the Petroleum Inspection Fund.

# Publication/Record Search Fee

This is a fee charged for the issuance of state publications or providing access to or furnishing copies of a public record. The fee is authorized by Sections 32.067 and 181.100, RSMo. Disposition of the fee is to the Department of Revenue Information Fund.

# **Rural Electric Cooperative Fee**

This is an annual fee imposed on rural electric cooperatives for transacting business in this state. The fee is authorized by Section 394.260, RSMo. Disposition of the fee is to the General Fund.

# Storage Tank Fee

This is a surcharge on all petroleum products. The fee is authorized by Section 319.129, RSMo. Disposition of the fee is to the Petroleum Storage Tank Insurance Fund.

# Tire Fee

This is a fee charged for the purchase of each new tire. The fee is authorized by Section 260.273, RSMo. Disposition of the fee (less 6 percent that is retained by the seller) is 96 percent to the Solid Waste Management Fund and 4 percent to the General Fund.

# **Tobacco License Fee**

This is an annual license fee collected from wholesalers of cigarettes or tobacco products as a condition of operating such business. The fee is authorized by Section 149.035, RSMo. Disposition of the fee is to the State School Moneys Fund.

# FEES ADMINISTERED

|                             |               | Percent of |               | Percent of |               | Percent of |               | Percent of |               |
|-----------------------------|---------------|------------|---------------|------------|---------------|------------|---------------|------------|---------------|
| Fee Type                    | FY2016        | Change     | FY2015        | Change     | FY2014        | Change     | FY2013        | Change     | FY2012        |
| Battery                     | \$708,608     | -0.5%      | \$711,939     | -7.4%      | \$768,725     | 8.8%       | \$706,689     | -0.7%      | \$711,61      |
| Boll Weevil                 |               |            |               |            |               |            |               | -100.0%    | 144           |
| Criminal Record             | 10,888        | -28.5%     | 15,238        | -86.0%     | 108,482       | 19.8%      | 90,516        | -8.6%      | 99,077        |
| Contract Office Penalties   | 28,445        | -5.0%      | 29,935        | 97.7%      | 15,138        | 2.2%       | 14,815        | 711.8%     | 1,825         |
| Contract Office Return to   |               |            |               |            |               |            |               |            |               |
| State                       | 1,573,186     | 17.7%      | 1,336,304     | 10.6%      | 1,208,003     | 1.0%       | 1,196,529     | 5.8%       | 1,131,450     |
| Excess Traffic Fines        | 64,151        | -83.6%     | 390,741       | 100.0%     |               | -100.0%    | 107           | 100.0%     |               |
| Gaming                      | 85,047,328    | -3.1%      | 87,810,521    | -2.7%      | 90,260,129    | -7.5%      | 97,593,756    | -5.0%      | 102,697,148   |
| MV Commission               | 1,202,779     | 17.9%      | 1,020,435     | 5.5%       | 967,605       | -3.4%      | 1,001,680     | 8.8%       | 920,573       |
| Petroleum                   | 2,417,687     | 3.1%       | 2,344,403     | -0.8%      | 2,362,714     | 0.1%       | 2,360,750     | -1.0%      | 2,384,809     |
| Publication/Record Searches | 1,175,718     | -10.4%     | 1,312,861     | -5.7%      | 1,392,048     | 2.6%       | 1,356,194     | -1.9%      | 1,382,713     |
| Rural Electric              | 470           | -4.1%      | 490           | -3.9%      | 510           | 10.9%      | 460           | -4.2%      | 480           |
| Storage Tank                | 11,567,440    | 3.3%       | 11,195,303    | -0.4%      | 11,239,640    | 0.1%       | 11,227,662    | -0.7%      | 11,302,684    |
| Tire                        | 2,339,106     | 2.8%       | 2,276,404     | 4.5%       | 2,179,408     | 5.1%       | 2,074,495     | -4.9%      | 2,181,635     |
| Tobacco                     | 27,800        | 1.8%       | 27,300        | 1.1%       | 27,000        | -0.4%      | 27,100        | -0.7%      | 27,300        |
| Total Collections           | \$106,163,606 | -2.1%      | \$108,471,874 | -1.9%      | \$110,529,402 | -6.1%      | \$117,650,753 | -4.2%      | \$122,841,455 |

# DEPARTMENT OF REVENUE DRIVER LICENSE FINANCIAL TRANSACTION ITEMS FOR THE LAST FIVE FISCAL YEARS (2012-2016)

|                               |           |           | Fiscal Year |           |           |
|-------------------------------|-----------|-----------|-------------|-----------|-----------|
|                               | 2016      | 2015      | 2014        | 2013      | 2012      |
| Blindness Education           | 73,468    | 75,633    | 77,086      | 89,494    | 82,066    |
| CDL Testing                   | 35,939    | 35,546    | 32,455      | 31,791    | 30,712    |
| Driver Licenses Issued        |           |           |             |           |           |
| Operator (Class F)            | 1,030,419 | 1,064,487 | 911,588     | 977,621   | 1,079,631 |
| For Hire (Class E)            | 94,862    | 102,746   | 83,820      | 80,229    | 94,884    |
| Commercial (Class A, B, C)    | 62,968    | 66,168    | 65,478      | 62,533    | 67,800    |
| Motorcycle (Class M)          | 161       | 125       | 135         | 101       | 80        |
| Identification Card Fee       | 195,550   | 188,194   | 183,331     | 269,904   | 257,249   |
| Instruction Permit Fee        | 182,711   | 179,862   | 173,198     | 170,216   | 181,273   |
| Organ Donor                   | 104,634   | 114,802   | 119,050     | 135,927   | 114,559   |
| Processing Fee                | 6,690     | 7,515     | 5,893       | 6,888     | 8,455     |
| Record Inquiries (a)          | 304,393   | 311,240   | 292,047     | 304,299   | 317,694   |
| Reinstatement Fee             | 65,663    | 82,869    | 79,227      | 77,327    | 78,901    |
| Miscellaneous                 |           |           |             |           |           |
| Address Changes               | 27,428    | 26,110    | 22,952      | 26,424    | 29,282    |
| CDL Medical Certification (b) | 90,087    | 71,488    | 217,939     | 593       |           |
| Other                         | 2,882     | 2,714     | 3,162       | 2,810     | 2,650     |
| Total Driver License          |           |           |             |           |           |
| Financial Transaction Items   | 2,277,855 | 2,329,499 | 2,267,361   | 2,236,157 | 2,345,236 |
| Percent Increase/Decrease     |           |           |             |           |           |
| from Prior Year               | -2.22%    | 2.74%     | 1.40%       | -4.65%    | 9.90%     |

(a) The Record Inquiries collections are included in the Publication/Record Search Fees on Page 34.

(b) The Department of Revenue begun accepting commercial driver license medical certifications June 3, 2013.

# DEPARTMENT OF REVENUE MOTOR VEHICLE FINANCIAL TRANSACTION ITEMS FOR THE LAST FIVE FISCAL YEARS (2012-2016)

|  |            |            | Fiscal Year |            |            |
|--|------------|------------|-------------|------------|------------|
|  | 2016       | 2015       | 2014        | 2013       | 2012       |
| Alt. Fuel Decal                                    | 1,980      | 2,199      | 1,893       | 1,763      | 1,322      |
| Antiterrorism                                      | 101        | 107        | 119         | 128        | 151        |
| Blindness Education                                | 106,945    | 110,128    | 137,134     | 189,588    | 154,589    |
| Breast Cancer Awareness                            | 506        | 548        | 513         | 199        |            |
| Certificate of Title                               | 2,271,482  | 2,230,244  | 2,216,337   | 2,179,563  | 2,195,796  |
| Children's Trust                                   | 3,398      | 3,766      | 3,670       | 4,102      | 3,965      |
| Duplicate Plate                                    | 58,870     | 53,276     | 56,709      | 51,546     | 53,340     |
| License Transfer                                   | 307,666    | 307,941    | 303,778     | 299,773    | 303,648    |
| MV Trip Permit                                     | 73,957     | 71,918     | 69,485      | 60,865     | 69,348     |
| Organ Donor  | 129,099    | 142,910    | 176,204     | 232,530    | 187,712    |
| Plate Reservation                                  | 168,558    | 168,980    | 158,179     | 163,840    | 153,950    |
| Processing Fee                                     | 545,402    | 532,064    | 535,977     | 525,508    | 491,921    |
| Record Inquiries (a)                               | 651,615    | 573,673    | 517,442     | 466,068    | 439,362    |
| Registration                                       | 5,718,648  | 5,574,470  | 5,475,507   | 5,416,441  | 5,470,217  |
| Renewal Penalty                                    | 484,577    | 486,085    | 493,286     | 488,711    | 483,700    |
| Specialty Plate                                    | 6          | 2          | 3           | 6          | 3          |
| Title Penalty                                      | 273,803    | 258,300    | 247,380     | 231,718    | 225,321    |
| World War I  | 95,955     | 91,181     | 85,640      |            |            |
| World War II                                       | 26         | 114        | 912         | 4,598      | 4,739      |
| Miscellaneous                                      | 484,453    | 482,273    | 570,415     | 610,716    | 359,941    |
| Total Motor Vehicle Financial<br>Transaction Items | 11,377,047 | 11,090,179 | 11,050,583  | 10,927,663 | 10,599,025 |
| Percent Increase/Decrease<br>from Prior Year       | 2.59%      | 0.36%      | 1.12%       | 3.10%      | 0.11%      |

(a) The Record Inquiries collections are included in the Publication/Record Search Fees on Page 34.

# DEPARTMENT OF REVENUE MARINE FINANCIAL TRANSACTION ITEMS FOR THE LAST FIVE FISCAL YEARS (2012-2016)

|  | Fiscal Year |         |         |         |         |  |  |
|--|-------------|---------|---------|---------|---------|--|--|
|  | 2016        | 2015    | 2014    | 2013    | 2012    |  |  |
| Certificate of Title                         | 75,398      | 73,510  | 72,556  | 70,845  | 77,072  |  |  |
| Processing Fee                               | 589,207     | 589,768 | 563,970 | 544,542 | 526,667 |  |  |
| Registration/Decal                           | 124,949     | 122,953 | 122,347 | 119,182 | 127,024 |  |  |
| Miscellaneous                                | 8,587       | 8,082   | 7,888   | 7,509   | 16,117  |  |  |
| Total Marine Financial<br>Transaction Items  | 798,141     | 794,313 | 766,761 | 742,078 | 746,880 |  |  |
| Percent Increase/Decrease<br>from Prior Year | 0.48%       | 3.59%   | 3.33%   | -0.64%  | 29.46%  |  |  |

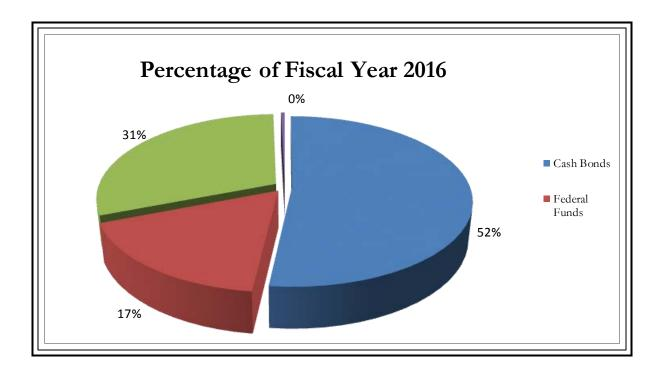
# DEPARTMENT OF REVENUE ALL-TERRAIN VEHICLE FINANCIAL TRANSACTION ITEMS FOR THE LAST FIVE FISCAL YEARS (2012-2016)

|  |        |        | Fiscal Year |        |        |
|--|--------|--------|-------------|--------|--------|
|  | 2016   | 2015   | 2014        | 2013   | 2012   |
| Certificate of Title                                     | 13,588 | 14,405 | 14,210      | 14,639 | 16,282 |
| Registration/Decal                                       | 22,679 | 23,415 | 24,458      | 25,284 | 26,329 |
| Miscellaneous/Penalties                                  | 3,159  | 3,217  | 3,254       | 2,882  | 3,714  |
| Total All-Terrain Vehicle<br>Financial Transaction Items | 39,426 | 41,037 | 41,922      | 42,805 | 46,325 |
| Percent Increase/Decrease<br>from Prior Year             | -3.93% | -2.11% | -2.06%      | -7.60% | -7.08% |

# SUMMARY OF OTHER RECEIPTS

|                                  |              |              | Percent   |
|----------------------------------|--------------|--------------|-----------|
|                                  | FY16 Amount  | FY15 Amount  | Increase/ |
|                                  | Collected    | Collected    | Decrease  |
|                                  |              |              |           |
| Cash Bonds                       | \$8,020,417  | \$8,693,952  | -7.7 %    |
| Federal Funds                    | 2,667,353    | 2,509,680    | 6.3       |
| Interest                         | 1,322        | 11           | 11918.2   |
| Recyling Receipts                | 689          | 7,548        | -90.9     |
| Refunds/Rebates                  | 6,856        | 615,697      | -98.9     |
| Unclaimed Property               | 55,811       | 171,807      | -67.5     |
| All Other Miscellaneous Receipts | 4,717,618    | 4,575,472    | 3.1       |
| Total Other Receipts             | \$15,470,066 | \$16,574,167 | -6.7 %    |

\*All Other Miscellaneous Receipts includes cancelled checks of \$4.2 million and \$4.5 million in Fiscal Years 2016 and 2015 respectively.



Missouri Department of Revenue

# Non-State Funds Schedule Fiscal Year Ended June 30, 2016

This statement provides fiscal year Department of Revenue non-state collection and distribution amounts by fund.



# DEPARTMENT OF REVENUE NON-STATE FUNDS FINANCIAL SCHEDULE CASH BASIS FISCAL YEAR 2016

| Description                            |    | Bankruptcy<br>Clearing | Cigarette<br>and Tobacco<br>Tax and Bond | Compliance<br>Clearing | County and<br>Other<br>Miscellaneous | Dept of<br>Agriculture<br>Non-State | Excess<br>Traffic Fines | Family<br>Support<br>Trust |
|--|----|------------------------|--|------------------------|--------------------------------------|-------------------------------------|-------------------------|----------------------------|
| Collections                            |    |                        |  |                        |                                      |                                     |                         |                            |
| Collections                            | \$ | 3,295,071              | 46,841,392                               | 30,089,835             | 6,683,238                            | 19,981,404                          | 64,151                  | 2,706,423,487              |
| Interest                               | _  | (270)                  | 180                                      | 14,798                 | 83,467                               | 1,881                               | (2)                     | 32,546                     |
| Total Collections                      | \$ | 3,294,801              | 46,841,572                               | 30,104,633             | 6,766,705                            | 19,983,285                          | 64,149                  | 2,706,456,033              |
| Disbursements                          |    |                        |  |                        |                                      |                                     |                         |                            |
| Political Subdivisions                 | \$ |                        | 5,011,502                                |                        | 8,178,068                            | 18,968,003                          | 390,741                 |                            |
| General Revenue                        |    | 1,833,823              | 50,529                                   | 12,897,467             | 46,094                               |                                     |                         |                            |
| Other State Funds                      |    | 330,438                | 41,170,009                               |                        | 27,380                               |                                     |                         |                            |
| Refunds to Taxpayers                   |    |                        | 6,422                                    |                        | 66,285                               | 122,814                             |                         |                            |
| Transfers to Other Non-State Funds     |    |                        |  | 17,708,766             |                                      |                                     |                         |                            |
| Protested Taxes and Interest           |    |                        |  |                        |                                      |                                     |                         |                            |
| Other Entities                         | -  |                        |  |                        |                                      |                                     |                         | 2,704,730,345              |
| Total Disbursements                    | \$ | 2,164,261              | 46,238,462                               | 30,606,233             | 8,317,827                            | 19,090,817                          | 390,741                 | 2,704,730,345              |
| Collections Over (Under) Disbursements | \$ | 1,130,540              | 603,110                                  | (501,600)              | (1,551,122)                          | 892,468                             | (326,592)               | 1,725,688                  |
| Beginning Balance July 1, 2015         |    | 802,357                | 287,569                                  | 1,987,087              | 9,544,617                            | 1,090,621                           | 390,747                 | 14,332,598                 |
| Ending Total Assets                    | \$ | 1,932,897              | 890,679                                  | 1,485,487              | 7,993,495                            | 1,983,089                           | 64,155                  | 16,058,286                 |

| Description                            |    | Financial<br>Institution<br>Tax | Motor Fuel<br>Tax and<br>Bond | Motor<br>Vehicle<br>Local<br>Sales Tax | Riverboat<br>Gaming<br>Taxes and<br>Fees | Sales and Use<br>Non-State Tax | Total         |
|--|----|---------------------------------|-------------------------------|--|--|--------------------------------|---------------|
| Collections                            |    |                                 |                               |  |  |                                |               |
| Collections                            | \$ | 46,653,682                      | 269,420,216                   | 1,049,208,181                          | 444,231,746                              | 3,257,015,882                  | 7,879,908,285 |
| Interest                               | -  | 125,725                         | 39,312                        | 14,379                                 | 892                                      | 467,797                        | 780,705       |
| Total Collections                      | \$ | 46,779,407                      | 269,459,528                   | 1,049,222,560                          | 444,232,638                              | 3,257,483,679                  | 7,880,688,990 |
| Disbursements                          |    |                                 |                               |  |  |                                |               |
| Political Subdivisions                 | \$ | 31,447,432                      | 270,172,669                   |  | 78,478,455                               | 2,932,445,047                  | 3,345,091,917 |
| General Revenue                        |    | 4,513,335                       |                               | 25,849,992                             |  | 35,992,287                     | 81,183,527    |
| Other State Funds                      |    |                                 |                               | 607,918,469                            | 366,109,178                              |                                | 1,015,555,474 |
| Refunds to Taxpayers                   |    | 3,248,171                       |                               | 2,230,268                              |  | 1,916                          | 5,675,876     |
| Transfers to Other Non-State Funds     |    |                                 |                               | 403,918,162                            |  |                                | 421,626,928   |
| Protested Taxes and Interest           |    |                                 |                               |  |  | 251,512                        | 251,512       |
| Other Entities                         | _  |                                 |                               |  |  |                                | 2,704,730,345 |
| Total Disbursements                    | \$ | 39,208,938                      | 270,172,669                   | 1,039,916,891                          | 444,587,633                              | 2,968,690,762                  | 7,574,115,579 |
| Collections Over (Under) Disbursements | \$ | 7,570,469                       | (713,141)                     | 9,305,669                              | (354,995)                                | 288,792,917                    | 306,573,411   |
| Beginning Balance July 1, 2015         | -  | 44,021,095                      | 28,787,967                    | 17,659,705                             | 8,164,062                                | 32,351,827                     | 159,420,252   |
| Ending Total Assets                    | \$ | 51,591,564                      | 28,074,826                    | 26,965,374                             | 7,809,067                                | 321,144,744                    | 465,993,663   |

| 55015 | φ | 51,591,504 | 20,074,020 | 20,905,574 | 7,009,007 | 521,144,744 | 405,995,005 |
|-------|---|------------|------------|------------|-----------|-------------|-------------|
|       |   |            |            |            |           |             |             |
|       |   |            |            |            |           |             |             |

The MoDOT Non-State Fund is included in the Non-Appropriated Funds Sources and Application on page 116.

Missouri Department of Revenue

# Tax and Fee Distribution -Counties

Fiscal Year Ended June 30, 2016

This schedule provides fiscal year data on the various tax and fee distributions made by the Department of Revenue to counties throughout the state of Missouri.



| County                | Cigarette<br>Tax<br>(a,l) | County<br>Private Car<br>Tax<br>(b,l) | County Stock<br>Insurance<br>Tax<br>(c,l) | Excesss<br>Traffic<br>Fine<br>(d,l) | Financial<br>Institutions<br>Tax<br>(e,l) | Fuel Tax<br>and Fee<br>(f,l) | Local<br>Sales Tax<br>(g,h,l) | Local Option<br>Use Tax<br>(i,l) | Riverboat<br>Gaming<br>Taxes & Fees<br>(j,l) | Statutory<br>County<br>Recorders<br>Fee<br>(k,l) | Total<br>(Memorandum<br>Only) |
|-----------------------|---------------------------|---------------------------------------|---|-------------------------------------|---|------------------------------|-------------------------------|----------------------------------|--|--|-------------------------------|
| Adair County \$       |                           | 12,046                                |   |                                     | 80,573                                    | 667,841                      | 3,181,323                     | 285,329                          |  | 46,591   | 4,273,703                     |
| Andrew County         |                           | 12,258                                |   |                                     | 396                                       | 741,436                      | 1,814,072                     | 284,012                          |  | 46,873   | 2,899,047                     |
| Atchison County       |                           | 29,076                                |   |                                     | 81  | 627,613                      | 1,202,722                     | 145,075                          |  | 52,459   | 2,057,026                     |
| Audrain County        |                           | 82,996                                |   |                                     | 21,401                                    | 893,891                      | 4,931,106                     |                                  |  | 45,310   | 5,974,704                     |
| Barry County          |                           | 46,728                                |   |                                     | 13,690                                    | 1,361,538                    | 6,231,885                     |                                  |  |  | 7,653,841                     |
| Barton County         |                           | 75,556                                |   |                                     | 1,262                                     | 705,301                      | 1,076,258                     |                                  |  | 50,035   | 1,908,412                     |
| Bates County          |                           | 76,861                                |   |                                     | 1,157                                     | 982,514                      | 1,352,149                     | 176,372                          |  | 47,689   | 2,636,742                     |
| Benton County         |                           |                                       |   |                                     | 3,194                                     | 823,991                      | 2,629,484                     | 121,492                          |  | 40,468   | 3,618,629                     |
| Bollinger County      |                           |                                       |   |                                     | 13  | 584,799                      | 1,116,920                     | 81,062                           |  | 48,613   | 1,831,407                     |
| Boone County          |                           | 21,213                                | 23,936                                    |                                     | 205,452                                   | 1,747,393                    | 49,685,131                    |                                  |  |  | 51,683,125                    |
| Buchanan County       |                           | 41,827                                |   |                                     | 196,500                                   | 620,738                      | 18,671,291                    | 1,970,126                        |  | 22,972   | 21,523,454                    |
| Butler County         |                           | 54,343                                |   |                                     | 26,038                                    | 1,221,562                    | 6,641,065                     |                                  |  | 35,671   | 7,978,679                     |
| Caldwell County       |                           | 53,791                                |   |                                     | 10,578                                    | 591,148                      | 1,051,594                     | 112,998                          |  | 50,821   | 1,870,930                     |
| Callaway County       |                           |                                       |   |                                     | 29,795                                    | 1,722,159                    | 3,737,163                     |                                  |  | 35,248   | 5,524,365                     |
| Camden County         |                           | 4,819                                 |   |                                     | 50,138                                    | 2,970,462                    | 10,813,826                    | 471,331                          |  | 3,658  | 14,314,234                    |
| Cape Girardeau County |                           | 47,186                                |   |                                     | 187,181                                   | 1,049,472                    | 14,611,509                    | 713,968                          |  | 17,929   | 16,627,245                    |
| Carroll County        |                           | 112,377                               |   |                                     | 30,433                                    | 851,204                      | 929,039                       | 117,137                          |  |  | 2,040,190                     |
| Carter County         |                           |                                       |   |                                     | 45,343                                    | 344,035                      | 824,222                       |                                  |  | 51,529   | 1,265,129                     |
| Cass County           |                           | 74,181                                |   |                                     | 11,623                                    | 1,442,512                    | 21,413,456                    | 2,882,404                        |  | 6,127  | 25,830,303                    |
| Cedar County          |                           |                                       |   |                                     | 19,418                                    | 628,336                      | 1,090,960                     |                                  |  | 48,013   | 1,786,727                     |
| Chariton County       |                           | 62,652                                |   |                                     | 660                                       | 817,208                      | 1,244,549                     | 176,996                          |  |  | 2,302,065                     |
| Christian County      |                           | 9,261                                 |   |                                     | 44,600                                    | 1,487,735                    | 11,914,796                    |                                  |  | 8,290  | 13,464,682                    |
| Clark County          |                           | 36,527                                |   |                                     | 10,415                                    | 526,770                      | 1,382,170                     | 4454400                          |  | 50,983   | 2,006,865                     |
| Clay County           |                           | 137,069                               |   |                                     | 277,907                                   | 915,012                      | 30,132,456                    | 4,154,120                        |  |  | 35,616,564                    |
| Clinton County        |                           |                                       |   |                                     | 21,637                                    | 702,045                      | 1,218,679                     | 130,083                          |  |  | 2,072,444                     |
| Cole County           |                           | 45,611                                | 1,126,967                                 |                                     | 390,958                                   | 1,176,608                    | 18,261,562                    | 1,466,861                        |  | 22,612   | 22,491,179                    |
| Cooper County         |                           | 46,587                                |   |                                     | 14,759                                    | 586,200                      | 3,260,906                     | 307,178                          |  | 11.000   | 4,215,630                     |
| Crawford County       |                           | 72,701                                |   | 5,000                               | 31,440                                    | 720,479                      | 3,650,331                     | 00.402                           |  | 44,008   | 4,523,959                     |
| Dade County           |                           | 34,576                                |   |                                     | 3,220                                     | 573,731                      | 904,974                       | 80,102                           |  | 50,998   | 1,647,601                     |
| Dallas County         |                           |                                       |   |                                     | 40,116                                    | 723,819                      | 2,631,581                     |                                  |  | 46,756   | 3,442,272                     |
| Daviess County        |                           | 12,317                                |   |                                     | 4,328                                     | 710,452                      | 1,008,133                     | 81,950                           |  | 49,834   | 1,867,014                     |
| DeKalb County         |                           |                                       | 4,733                                     |                                     | 28,238                                    | 670,247                      | 1,410,927                     | 103,787                          |  | 50,659   | 2,268,591                     |
| Dent County           |                           |                                       |   |                                     | 322                                       | 672,678                      | 1,877,795                     |                                  |  | 48,367   | 2,599,162                     |
| Douglas County        |                           | 20.007                                |   |                                     | 2,113                                     | 720,238                      | 1,002,301                     |                                  |  | 48,313   | 1,772,965                     |
| Dunklin County        |                           | 20,296                                |   |                                     | 54,565                                    | 852,250                      | 2,972,559                     | 217,575                          |  | 43,357   | 4,160,602                     |

See pages 43 for an explanation of footnote references.

| County                   | Cigarette<br>Tax<br>(a,l) | County<br>Private Car<br>Tax<br>(b,l) | County Stock<br>Insurance<br>Tax<br>(c,l) | Excesss<br>Traffic<br>Fine<br>(d,l) | Financial<br>Institutions<br>Tax<br>(e,l) | Fuel Tax<br>and Fee<br>(f,l) | Local<br>Sales Tax<br>(g,h,l) | Local Option<br>Use Tax<br>(i,l) | Riverboat<br>Gaming<br>Taxes & Fees<br>(j,l) | Statutory<br>County<br>Recorders<br>Fee<br>(k,l) | Total<br>(Memorandum<br>Only) |
|--------------------------|---------------------------|---------------------------------------|---|-------------------------------------|---|------------------------------|-------------------------------|----------------------------------|--|--|-------------------------------|
| (continued from previous | page)                     |                                       |   |                                     |   |                              |                               |                                  |  |  |                               |
| Franklin County          | \$                        | 87,720                                |   |                                     | 85,881                                    | 2,274,052                    | 21,696,882                    |                                  |  | 3,787  | 24,148,322                    |
| Gasconade County         |                           | 18,545                                |   |                                     | 24,658                                    | 587,576                      | 2,519,867                     |                                  |  |  | 3,150,646                     |
| Gentry County            |                           |                                       |   |                                     | 49,661                                    | 530,229                      | 536,878                       | 37,113                           |  |  | 1,153,881                     |
| Greene County            |                           | 106,301                               | 206,877                                   |                                     | 767,912                                   | 3,650,141                    | 65,532,142                    |                                  |  |  | 70,263,373                    |
| Grundy County            |                           | 48,197                                |   |                                     | 17,068                                    | 469,347                      | 1,494,956                     |                                  |  |  | 2,029,568                     |
| Harrison County          |                           |                                       |   |                                     | 19,436                                    | 770,953                      | 1,549,495                     | 86,876                           |  |  | 2,426,760                     |
| Henry County             |                           | 21,942                                |   |                                     | 29,925                                    | 820,097                      | 3,378,821                     | 204,400                          |  | 46,024   | 4,501,209                     |
| Hickory County           |                           |                                       |   |                                     | 25,887                                    | 487,852                      | 1,045,782                     |                                  |  | 48,724   | 1,608,245                     |
| Holt County              |                           | 55,166                                |   |                                     | 1,729                                     | 502,646                      | 814,529                       | 344,449                          |  |  | 1,718,519                     |
| Howard County            |                           | 16,688                                |   |                                     | 90,503                                    | 413,982                      | 1,632,124                     | 138,278                          |  |  | 2,291,575                     |
| Howell County            |                           | 49,654                                |   |                                     | 58,987                                    | 1,236,672                    | 4,909,840                     |                                  |  | 40,162   | 6,295,315                     |
| Iron County              |                           | 50,665                                |   |                                     | 5,276                                     | 442,516                      | 861,374                       |                                  |  | 51,001   | 1,410,832                     |
| Jackson County           | 2,176,581                 | 175,487                               | 149,575                                   | 19,313                              | 2,968,451                                 | 1,045,719                    | 114,931,554                   |                                  |  |  | 121,466,680                   |
| Jasper County            |                           | 107,676                               |   |                                     | 59,222                                    | 1,459,035                    | 17,845,608                    |                                  |  | 1,441  | 19,472,982                    |
| Jefferson County         |                           | 82,984                                |   |                                     | 167,335                                   | 4,332,822                    | 39,041,389                    |                                  |  |  | 43,624,530                    |
| Johnson County           |                           | 42,027                                |   |                                     | 57,073                                    | 1,456,793                    | 11,610,345                    | 844,910                          |  | 33,883   | 14,045,031                    |
| Knox County              |                           | 20,720                                |   |                                     | 45,273                                    | 492,454                      | 651,562                       | 50,685                           |  | 52,711   | 1,313,405                     |
| Laclede County           |                           | 41,991                                |   |                                     | 24,531                                    | 883,251                      | 4,937,303                     |                                  |  | 40,768   | 5,927,844                     |
| Lafayette County         |                           | 90,458                                |   |                                     | 20,852                                    | 869,814                      | 4,102,258                     | 429,453                          |  | 40,519   | 5,553,354                     |
| Lawrence County          |                           | 68,881                                |   |                                     | 81,105                                    | 1,090,331                    | 3,874,843                     | 307,369                          |  | 39,205   | 5,461,734                     |
| Lewis County             |                           | 25,409                                |   |                                     | 72,242                                    | 479,499                      | 1,770,184                     | 315,445                          |  | 50,659   | 2,713,438                     |
| Lincoln County           |                           | 24,586                                |   |                                     | 100,351                                   | 1,188,367                    | 8,940,587                     |                                  |  | 27,853   | 10,281,744                    |
| Linn County              |                           | 40,440                                |   |                                     | 21,758                                    | 654,033                      | 2,027,179                     | 111,130                          |  | 49,210   | 2,903,750                     |
| Livingston County        |                           | 42,473                                |   |                                     | 97,200                                    | 595,021                      | 1,617,620                     | 109,571                          |  | 49,810   | 2,511,695                     |
| Macon County             |                           | 82,526                                |   |                                     | 42,984                                    | 849,715                      | 2,957,059                     | 317,796                          |  | 47,782   | 4,297,862                     |
| Madison County           |                           |                                       |   |                                     | 2,043                                     | 358,411                      | 2,274,660                     |                                  |  | 49,393   | 2,684,507                     |
| Maries County            |                           |                                       |   |                                     | 109                                       | 470,987                      | 932,289                       | 68,952                           |  |  | 1,472,337                     |
| Marion County            |                           | 61,289                                |   |                                     | 61,929                                    | 597,136                      | 5,689,215                     | 531,805                          |  | 43,639   | 6,985,013                     |
| McDonald County          |                           | 24,645                                |   |                                     | 11,552                                    | 777,548                      | 5,409,699                     |                                  |  | 45,424   | 6,268,868                     |
| Mercer County            |                           | 25,385                                |   |                                     | 334                                       | 412,807                      | 706,612                       | 86,622                           |  |  | 1,231,760                     |
| Miller County            |                           |                                       |   |                                     | 12,678                                    | 905,083                      | 3,997,158                     | 175,409                          |  | 41,275   | 5,131,603                     |
| Mississippi County       |                           |                                       |   |                                     | 12,856                                    | 420,191                      | 1,759,000                     |                                  |  | 49,267   | 2,241,314                     |
| Moniteau County          |                           | 45,317                                |   |                                     | 11,031                                    | 572,438                      | 1,292,512                     | 128,984                          |  |  | 2,050,282                     |
| Monroe County            |                           | 53,626                                |   |                                     | 90  | 675,530                      | 576,103                       | 52,881                           |  | 50,053   | 1,408,283                     |
| Montgomery County        |                           | 31,062                                |   |                                     | 193                                       | 621,196                      | 2,411,345                     |                                  |  | 48,943   | 3,112,739                     |

See pages 43 for an explanation of footnote references.

| County                      | Cigarette<br>Tax<br>(a,l) | County<br>Private Car<br>Tax<br>(b,l) | County Stock<br>Insurance<br>Tax<br>(c,l) | Excesss<br>Traffic<br>Fine<br>(d,l) | Financial<br>Institutions<br>Tax<br>(e,l) | Fuel Tax<br>and Fee<br>(f,l) | Local<br>Sales Tax<br>(g,h,l) | Local Option<br>Use Tax<br>(i,l) | Riverboat<br>Gaming<br>Taxes & Fees<br>(j,l) | Statutory<br>County<br>Recorders<br>Fee<br>(k,l) | Total<br>(Memorandum<br>Only) |
|-----------------------------|---------------------------|---------------------------------------|---|-------------------------------------|---|------------------------------|-------------------------------|----------------------------------|--|--|-------------------------------|
| (continued from previous pa | age)                      |                                       |   |                                     |   |                              |                               |                                  |  |  |                               |
| Morgan County \$            |                           | 7,804                                 |   |                                     | 31,601                                    | 1,328,569                    | 2,404,907                     | 108,681                          |  | 38,134   | 3,919,696                     |
| New Madrid County           |                           | 71,126                                |   |                                     | 58,276                                    | 866,113                      | 3,982,263                     |                                  |  | 47,092   | 5,024,870                     |
| Newton County               |                           | 77,260                                |   | 14,712                              | 37,101                                    | 1,254,212                    | 8,648,091                     |                                  |  | 29,647   | 10,061,023                    |
| Nodaway County              |                           |                                       |   |                                     | 30,426                                    | 1,160,148                    | 3,590,264                     | 506,629                          |  | 45,841   | 5,333,308                     |
| Oregon County               |                           | 16,782                                |   |                                     | 664                                       | 536,453                      | 1,360,079                     |                                  |  | 49,672   | 1,963,650                     |
| Osage County                |                           | 27,959                                |   |                                     | 58  | 598,320                      | 1,920,965                     | 231,371                          |  | 48,523   | 2,827,196                     |
| Ozark County                |                           |                                       |   |                                     | 2,653                                     | 706,252                      | 1,280,340                     |                                  |  |  | 1,989,245                     |
| Pemiscot County             |                           | 42,062                                |   |                                     | 18,473                                    | 611,583                      | 3,553,231                     |                                  |  | 48,760   | 4,274,109                     |
| Perry County                |                           | 41,463                                |   |                                     | 31,613                                    | 637,568                      | 4,954,849                     | 393,721                          |  | 45,439   | 6,104,653                     |
| Pettis County               |                           | 30,498                                |   |                                     | 81,712                                    | 1,131,731                    | 6,253,811                     | 543,510                          |  | 36,871   | 8,078,133                     |
| Phelps County               |                           | 37,232                                |   |                                     | 53,258                                    | 927,366                      | 6,450,832                     |                                  |  | 38,854   | 7,507,542                     |
| Pike County                 |                           | 71,126                                |   |                                     | 78,223                                    | 625,697                      | 3,660,673                     |                                  |  | 47,170   | 4,482,889                     |
| Platte County               |                           | 46,269                                |   |                                     | 224,365                                   | 1,597,725                    | 24,599,410                    | 4,247,761                        |  | 5,827  | 30,721,357                    |
| Polk County                 |                           |                                       |   |                                     | 4,457                                     | 940,728                      | 4,295,794                     |                                  |  | 41,497   | 5,282,476                     |
| Pulaski County              |                           | 38,924                                |   |                                     | 552,974                                   | 807,697                      | 3,405,186                     |                                  |  |  | 4,804,781                     |
| Putnam County               |                           | 17,629                                |   |                                     | 3   | 535,427                      | 891,751                       | 50,708                           |  | 51,448   | 1,546,966                     |
| Ralls County                |                           | 33,013                                |   |                                     | 61  | 580,288                      | 2,392,299                     | 244,942                          |  |  | 3,250,603                     |
| Randolph County             |                           | 71,831                                |   |                                     | 58,331                                    | 871,244                      | 3,507,819                     | 448,610                          |  | 44,974   | 5,002,809                     |
| Ray County                  |                           | 111,484                               |   |                                     | 7,792                                     | 791,397                      | 2,637,461                     | 545,441                          |  | 44,503   | 4,138,078                     |
| Reynolds County             |                           |                                       |   |                                     | 7   | 837,231                      | 652,696                       |                                  |  | 51,616   | 1,541,550                     |
| Ripley County               |                           |                                       |   |                                     | 33,995                                    | 468,330                      | 1,463,995                     |                                  |  | 48,286   | 2,014,606                     |
| St. Charles County          |                           | 71,032                                |   | 50,895                              | 627,732                                   | 3,866,193                    | 95,759,144                    | 8,115,182                        |  |  | 108,490,178                   |
| St. Clair County            |                           | 7,063                                 |   |                                     | 12,212                                    | 648,901                      | 338,230                       |                                  |  | 49,306   | 1,055,712                     |
| St. Francois County         |                           | 45,482                                |   | 44,038                              | 65,172                                    | 862,767                      | 12,665,115                    |                                  |  | 24,205   | 13,706,779                    |
| St. Louis County            | 953,935                   | 144,766                               | 833,666                                   | 231,716                             | 11,790,173                                | 11,459,975                   | 512,051,593                   |                                  | 10,638,703                                   |  | 548,104,527                   |
| Ste. Genevieve County       |                           | 59,667                                |   |                                     | 25,514                                    | 762,842                      | 3,865,141                     |                                  |  | 44,740   | 4,757,904                     |
| Saline County               |                           | 85,099                                |   |                                     | 17,743                                    | 808,685                      | 3,560,028                     | 344,776                          |  | 45,541   | 4,861,872                     |
| Schuyler County             |                           |                                       |   |                                     | 3,826                                     | 305,443                      | 710,544                       |                                  |  | 53,080   | 1,072,893                     |
| Scotland County             |                           | 11,976                                |   |                                     | 12,473                                    | 480,759                      | 636,560                       | 43,166                           |  | 52,444   | 1,237,378                     |
| Scott County                |                           | 44,025                                |   |                                     | 121,268                                   | 535,031                      | 3,894,144                     | 393,910                          |  | 37,765   | 5,026,143                     |
| Shannon County              |                           |                                       |   |                                     | 731                                       | 645,182                      | 567,076                       |                                  |  |  | 1,212,989                     |
| Shelby County               |                           | 29,017                                |   |                                     | 5,940                                     | 608,122                      | 800,149                       | 67,344                           |  | 51,979   | 1,562,551                     |
| Stoddard County             |                           | 75,874                                |   |                                     | 28,430                                    | 1,127,045                    | 2,838,782                     |                                  |  | 40,873   | 4,111,004                     |
| Stone County                |                           | 30,838                                |   |                                     | 5,768                                     | 1,341,896                    | 7,988,469                     | 249,146                          |  |  | 9,616,117                     |
| Sullivan County             |                           | 21,154                                |   |                                     | 721                                       | 525,828                      | 1,329,524                     | 144,618                          |  | 51,550   | 2,073,395                     |

See pages 43 for an explanation of footnote references.

| County                 |          | Cigarette<br>Tax<br>(a,l) | County<br>Private Car<br>Tax<br>(b,l) | County Stock<br>Insurance<br>Tax<br>(c,l) | Excesss<br>Traffic<br>Fine<br>(d,l) | Financial<br>Institutions<br>Tax<br>(e,l) | Fuel Tax<br>and Fee<br>(f,l) | Local<br>Sales Tax<br>(g,h,l) | Local Option<br>Use Tax<br>(i,l) | Riverboat<br>Gaming<br>Taxes & Fees<br>(j,l) | Statutory<br>County<br>Recorders<br>Fee<br>(k,l) | Total<br>(Memorandum<br>Only) |
|------------------------|----------|---------------------------|---------------------------------------|---|-------------------------------------|---|------------------------------|-------------------------------|----------------------------------|--|--|-------------------------------|
| (continued from previo | ous page | e)                        |                                       |   |                                     |   |                              |                               |                                  |  |  |                               |
| Taney County           | \$       |                           | 21,636                                |   |                                     | 56,163                                    | 1,302,577                    | 25,267,386                    |                                  |  |  | 26,647,762                    |
| Texas County           |          |                           | 20,661                                |   |                                     | 6,128                                     | 1,015,895                    | 3,988,925                     |                                  |  | 43,741   | 5,075,350                     |
| Vernon County          |          |                           | 112,306                               |   |                                     | 24,316                                    | 1,004,817                    | 2,166,476                     |                                  |  | 46,174   | 3,354,089                     |
| Warren County          |          |                           | 21,413                                |   | 25,068                              | 75,158                                    | 757,275                      | 4,330,263                     | 259,642                          |  | 36,592   | 5,505,411                     |
| Washington County      |          |                           | 54,860                                |   |                                     | 48,681                                    | 586,817                      | 4,369,512                     | 208,874                          |  | 42,292   | 5,311,036                     |
| Wayne County           |          |                           | 38,007                                |   |                                     | 95  | 576,313                      | 1,493,739                     | 6,544                            |  | 48,148   | 2,162,846                     |
| Webster County         |          |                           | 57,516                                |   |                                     | 4,836                                     | 985,230                      | 6,695,581                     |                                  |  | 37,729   | 7,780,892                     |
| Worth County           |          |                           |                                       |   |                                     | 213                                       | 243,540                      | 265,919                       | 14,977                           |  | 53,992   | 578,641                       |
| Wright County          |          |                           | 32,801                                |   |                                     | 13,643                                    | 710,058                      | 2,334,485                     |                                  |  | 46,381   | 3,137,368                     |
| TOTALS                 | \$       | 3,130,516                 | 4,492,370                             | 2,345,754                                 | 390,742                             | 21,160,638                                | 114,802,931                  | 1,371,031,169                 | 35,591,639                       | 10,638,703                                   | 3,636,402  | 1,567,220,864                 |

(a) "Tax Distribution Summary - Cities" schedule beginning on page 44 provides the cigarette tax distribution to cities within St. Louis County. See page 5 for a description of cigarette tax.

(b) See page 106 for a description of county private car tax.

(c) See page 108 for a description of county stock insurance included in the Financial Institution Tax Fund description.

(d) See page 32 for a description of excess traffic fines.

(e) See page 108 for a description of financial institutions tax. County governments receive only part of the sums listed on this schedule.

(f) See pages 8, 25, and 28 for a description of fuel tax and fee. The fuel tax and fee amounts include motor fuel tax, vehicle sales tax, and vehicle/driver and motor fuel fees.

(g) St. Louis County receives the general city sales and use tax distributions for the cities within St. Louis County. The county is responsible for distributing the amounts to the cities.

(h) See page 13 for a description of local sales tax.

(i) See page 13 for a description of local option use tax.

(j) See page 16 and 32 for a description of riverboat gaming gross receipt tax and admission fees.

(k) See page 106 for a description of Statutory County Recorder's Fees.

(I) The total of tax distributions to counties, cities, and other political subdivisions shown on the respective summaries will not equal tax collections shown on pages 5 through 8 and 13, because of a one to twelve month lag in distributions, investment interest, a 1 to 2 percent collection fee, and vehicle/driver and motor fuel fees that are not included in the tax collections schedules. These fee collections are shown on pages 25, 26, and 28 through 31.

Missouri Department of Revenue

# Tax and Fee Distribution - Cities Fiscal Year Ended June 30, 2016

This schedule provides fiscal year data on the various tax and fee distributions made by the Department of Revenue to cities throughout the state of Missouri.



| City          | Cigarette<br>Tax<br>(a,h) | County<br>Private Car<br>Tax<br>(b,h) | Financial<br>Inst. Tax<br>(c,h) | Fuel Tax<br>and Fee<br>(d,h) | Local<br>Sales Tax<br>(e,h,i) | Local Option<br>Use Tax<br>(f,h) | Riverboat<br>Gaming<br>Taxes & Fees<br>(g,h) | Total<br>(Memorandum<br>Only) |
|---------------|---------------------------|---------------------------------------|---------------------------------|------------------------------|-------------------------------|----------------------------------|--|-------------------------------|
| Adrian        | \$                        |                                       |                                 | 66,004                       | 475,458                       |                                  |  | 541,462                       |
| Advance       | ዋ                         |                                       |                                 | 53,016                       | 369,693                       | 21,410                           |  | 444,119                       |
| Agency        |                           |                                       |                                 | 26,921                       | 0                             | 21,410                           |  | 26,921                        |
| Airport Drive |                           |                                       |                                 | 27,472                       | 476,506                       |                                  |  | 503,978                       |
| Alba          |                           |                                       |                                 | 21,844                       | 10,303                        |                                  |  | 32,147                        |
| 1 HDa         |                           |                                       |                                 | 21,044                       | 10,505                        |                                  |  | 52,177                        |
| Albany        |                           |                                       |                                 | 68,091                       | 355,404                       |                                  |  | 423,495                       |
| Aldrich       |                           |                                       |                                 | 3,149                        | 0                             |                                  |  | 3,149                         |
| Alexandria    |                           |                                       |                                 | 6,258                        | 10,256                        |                                  |  | 16,514                        |
| Allendale     |                           |                                       |                                 | 2,086                        | 7,707                         |                                  |  | 9,793                         |
| Allenville    |                           |                                       |                                 | 4,566                        | 0                             |                                  |  | 4,566                         |
| Alma          |                           |                                       |                                 | 15,822                       | 0                             |                                  |  | 15,822                        |
| Altamount     |                           |                                       |                                 | 8,029                        | 0                             |                                  |  | 8,029                         |
| Altenburg     |                           |                                       |                                 | 13,854                       | 0                             |                                  |  | 13,854                        |
| Alton         |                           |                                       |                                 | 34,281                       | 264,486                       |                                  |  | 298,767                       |
| Amazonia      |                           |                                       |                                 | 12,280                       | 0                             |                                  |  | 12,280                        |
| Amity         |                           |                                       |                                 | 2,125                        | 0                             |                                  |  | 2,125                         |
| Amoret        |                           |                                       |                                 | 7,478                        | 0                             |                                  |  | 7,478                         |
| Amsterdam     |                           |                                       |                                 | 9,525                        | 13,480                        |                                  |  | 23,005                        |
| Anderson      |                           |                                       |                                 | 77,182                       | 400,931                       |                                  |  | 478,113                       |
| Annada        |                           |                                       |                                 | 1,141                        | 0                             |                                  |  | 1,141                         |
| Annapolis     |                           |                                       |                                 | 13,579                       | 67,991                        |                                  |  | 81,570                        |
| Anniston      |                           |                                       |                                 | 9,131                        | 0                             |                                  |  | 9,131                         |
| Appleton City |                           |                                       |                                 | 44,357                       | 267,556                       |                                  |  | 311,913                       |
| Arbela        |                           |                                       |                                 | 1,614                        | 0                             |                                  |  | 1,614                         |
| Arbyrd        |                           |                                       |                                 | 20,034                       | 88,588                        |                                  |  | 108,622                       |
| Arcadia       |                           |                                       |                                 | 23,930                       | 83,619                        |                                  |  | 107,549                       |
| Archie        |                           |                                       |                                 | 46,050                       | 139,838                       |                                  |  | 185,888                       |
| Arcola        |                           |                                       |                                 | 2,165                        | 0                             |                                  |  | 2,165                         |
| Argyle        |                           |                                       |                                 | 6,376                        | 11,504                        |                                  |  | 17,880                        |
| Arkoe         |                           |                                       |                                 | 2,676                        | 0                             |                                  |  | 2,676                         |
| TIROC         |                           |                                       |                                 | 2,070                        | 0                             |                                  |  | 2,070                         |

See page 75 for an explanation of footnote references.

| c                                  | Cigarette<br>Tax | County<br>Private Car<br>Tax | Financial<br>Inst. Tax | Fuel Tax<br>and Fee | Local<br>Sales Tax | Local Option<br>Use Tax | Riverboat<br>Gaming<br>Taxes & Fees | Total<br>(Memorandum |
|------------------------------------|------------------|------------------------------|------------------------|---------------------|--------------------|-------------------------|-------------------------------------|----------------------|
| City<br>(continued from previous r | (a,h)            | (b,h)                        | (c,h)                  | (d,h)               | (e,h,i)            | (f,h)                   | (g,h)                               | Only)                |
|                                    |                  |                              |                        |                     |                    |                         |                                     |                      |
| Armstrong                          | \$               |                              |                        | 11,178              | 0                  |                         |                                     | 11,178               |
| Arnold                             |                  |                              |                        | 818,976             | 7,666,154          |                         |                                     | 8,485,130            |
| Arrow Point Village                |                  |                              |                        | 3,385               | 0                  |                         |                                     | 3,385                |
| Arrow Rock                         |                  |                              |                        | 2,204               | 25,884             |                         |                                     | 28,088               |
| Asbury                             |                  |                              |                        | 8,147               | 12,249             |                         |                                     | 20,396               |
| Ash Grove                          |                  |                              |                        | 57,936              | 202,355            | 17,771                  |                                     | 278,062              |
| Ashland                            |                  |                              |                        | 145,903             | 701,491            |                         |                                     | 847,394              |
| Atlanta                            |                  |                              |                        | 15,153              | 16,457             |                         |                                     | 31,610               |
| Augusta                            |                  |                              |                        | 9,958               | 54,606             |                         |                                     | 64,564               |
| Aurora                             |                  |                              |                        | 295,505             | 2,535,529          | 135,990                 |                                     | 2,967,024            |
| Auxvasse                           |                  |                              |                        | 38,690              | 151,225            |                         |                                     | 189,915              |
| Ava                                |                  |                              |                        | 117,801             | 1,112,952          | 53,932                  |                                     | 1,284,685            |
| Avilla                             |                  |                              |                        | 4,920               | 0                  | ,                       |                                     | 4,920                |
| Avondale                           |                  |                              |                        | 17,318              | 19,027             |                         |                                     | 36,345               |
| Bagnell                            |                  |                              |                        | 3,660               | 9,032              |                         |                                     | 12,692               |
| Bakersfield                        |                  |                              |                        | 9,682               | 14,400             |                         |                                     | 24,082               |
| Baldwin Park                       |                  |                              |                        | 3,621               | 0                  |                         |                                     | 3,621                |
| Ballwin                            | 90,457           |                              |                        | 1,196,662           | 3,254,156          |                         |                                     | 4,541,275            |
| Baring                             | ,                |                              |                        | 5,195               | 0                  |                         |                                     | 5,195                |
| Barnard                            |                  |                              |                        | 8,698               | 0                  |                         |                                     | 8,698                |
| Barnett                            |                  |                              |                        | 7,990               | 0                  |                         |                                     | 7,990                |
| Bates City                         |                  |                              |                        | 8,619               | 98,342             | 21,058                  |                                     | 128,019              |
| Battlefield                        |                  |                              |                        | 220,015             | 377,721            | - ,                     |                                     | 597,736              |
| Bell City                          |                  |                              |                        | 17,633              | 20,346             |                         |                                     | 37,979               |
| Bella Villa                        | 2,169            |                              |                        | 28,692              | 48,739             | 9,206                   |                                     | 88,806               |
| Belle                              |                  |                              |                        | 60,809              | 273,903            |                         |                                     | 334,712              |
| Bellefontaine Neigh.               | 32,310           |                              |                        | 427,435             | 726,076            |                         |                                     | 1,185,821            |
| Bellerive                          | 559              |                              |                        | 7,399               | 37,263             |                         |                                     | 45,221               |
| Bellflower                         |                  |                              |                        | 15,468              | 26,734             |                         |                                     | 42,202               |
| Bel-Nor                            | 4,460            |                              |                        | 58,999              | 100,220            | 18,929                  |                                     | 182,608              |

See page 75 for an explanation of footnote references.

| City  | Cigarette<br>Tax<br>(a,h) | County<br>Private Car<br>Tax<br>(b,h) | Financial<br>Inst. Tax<br>(c,h) | Fuel Tax<br>and Fee<br>(d,h)                    | Local<br>Sales Tax<br>(e,h,i)                        | Local Option<br>Use Tax<br>(f,h) | Riverboat<br>Gaming<br>Taxes & Fees<br>(g,h) | Total<br>(Memorandum<br>Only)                         |
|---|---------------------------|---------------------------------------|---------------------------------|---|--|----------------------------------|--|---|
| (continued from previ   |                           |                                       |                                 |   |  |                                  |  |   |
| Bel-Ridge<br>Belton<br>Benton<br>Benton City<br>Berger          | \$ 8,143                  |                                       |                                 | 107,725<br>909,816<br>33,967<br>4,093<br>8,698  | 494,366<br>9,707,403<br>94,008<br>0<br>11,669        |                                  |  | 610,234<br>10,617,219<br>127,975<br>4,093<br>20,367   |
| Berkeley<br>Bernie<br>Bertrand<br>Bethany<br>Bethel             | 26,711                    |                                       |                                 | 353,362<br>77,064<br>32,313<br>129,569<br>4,802 | 2,156,583<br>194,878<br>26,638<br>1,384,103<br>9,970 |                                  |  | 2,536,656<br>271,942<br>58,951<br>1,513,672<br>14,772 |
| Beverly Hills<br>Bevier<br>Big Lake<br>Bigelow<br>Billings      | 1,708                     |                                       |                                 | 22,592<br>28,259<br>6,258<br>1,063<br>40,736    | 42,132<br>112,044<br>0<br>0<br>121,573               |                                  |  | 66,432<br>140,303<br>6,258<br>1,063<br>162,309        |
| Birch Tree<br>Birmingham<br>Bismarck<br>Blackburn<br>Black Jack | 20,615                    |                                       |                                 | 26,724<br>7,203<br>60,848<br>9,800<br>272,716   | 108,683<br>6,944<br>119,558<br>8,631<br>463,258      | 87,497                           |  | 135,407<br>14,147<br>180,406<br>18,431<br>844,086     |
| Blackwater<br>Blairstown<br>Bland<br>Blodgett<br>Bloomfield     |                           |                                       |                                 | 6,376<br>3,818<br>21,214<br>8,383<br>76,080     | 17,812<br>3,076<br>114,121<br>0<br>153,681           | 23,886                           |  | 24,188<br>6,894<br>135,335<br>8,383<br>253,647        |
| Bloomsdale<br>Blue Eye<br>Blue Springs<br>Blythedale<br>Bogard  |                           |                                       |                                 | 20,506<br>6,573<br>2,069,284<br>7,596<br>6,455  | 146,284<br>47,335<br>16,459,372<br>0<br>0            |                                  |  | 166,790<br>53,908<br>18,528,656<br>7,596<br>6,455     |

See page 75 for an explanation of footnote references.

| City                   | Cigarette<br>Tax<br>(a,h) | County<br>Private Car<br>Tax<br>(b,h) | Financial<br>Inst. Tax<br>(c,h) | Fuel Tax<br>and Fee<br>(d,h) | Local<br>Sales Tax<br>(e,h,i) | Local Option<br>Use Tax<br>(f,h) | Riverboat<br>Gaming<br>Taxes & Fees<br>(g,h) | Total<br>(Memorandum<br>Only) |
|------------------------|---------------------------|---------------------------------------|---------------------------------|------------------------------|-------------------------------|----------------------------------|--|-------------------------------|
| (continued from previo |                           | (0,11)                                | (0,11)                          | (0,11)                       | (0,11,1)                      | (1,11)                           | (8,11)                                       | Omy                           |
| Bolckow                | \$                        |                                       |                                 | 7,360                        | 0                             |                                  |  | 7,360                         |
| Bolivar                | т                         |                                       |                                 | 406,379                      | 4,855,996                     |                                  |  | 5,262,375                     |
| Bonne Terre            |                           |                                       |                                 | 270,158                      | 956,420                       |                                  |  | 1,226,578                     |
| Boonville              |                           |                                       |                                 | 327,425                      | 2,687,792                     |                                  | 3,533,789                                    | 6,549,006                     |
| Bosworth               |                           |                                       |                                 | 12,004                       | 0                             |                                  | - , ,  | 12,004                        |
| Bourbon                |                           |                                       |                                 | 64,233                       | 286,139                       |                                  |  | 350,372                       |
| Bowling Green          |                           |                                       |                                 | 209,939                      | 1,916,844                     |                                  |  | 2,126,783                     |
| Bragg City             |                           |                                       |                                 | 5,864                        | 0                             |                                  |  | 5,864                         |
| Brandsville            |                           |                                       |                                 | 6,337                        | 0                             |                                  |  | 6,337                         |
| Branson                |                           |                                       |                                 | 414,054                      | 17,149,452                    |                                  |  | 17,563,506                    |
| Branson West           |                           |                                       |                                 | 18,813                       | 1,818,948                     |                                  |  | 1,837,761                     |
| Brashear               |                           |                                       |                                 | 10,745                       | 8,172                         |                                  |  | 18,917                        |
| Braymer                |                           |                                       |                                 | 34,557                       | 64,164                        |                                  |  | 98,721                        |
| Breckenridge           |                           |                                       |                                 | 15,074                       | 6,662                         |                                  |  | 21,736                        |
| Breckenridge Hills     | 36,321                    |                                       |                                 | 186,796                      | 139,782                       | 59,931                           |  | 422,830                       |
| Brentwood              | 38,197                    |                                       |                                 | 317,034                      | 7,595,809                     |                                  |  | 7,951,040                     |
| Bridgeton              | 34,363                    |                                       |                                 | 454,593                      | 5,838,242                     |                                  |  | 6,327,198                     |
| Brimson                |                           |                                       |                                 | 2,480                        | 0                             |                                  |  | 2,480                         |
| Bronaugh               |                           |                                       |                                 | 9,800                        | 0                             |                                  |  | 9,800                         |
| Brookfield             |                           |                                       |                                 | 178,767                      | 1,721,673                     | 89,741                           |  | 1,990,181                     |
| Brookline Station      |                           |                                       |                                 |                              | 499                           |                                  |  | 499                           |
| Brooklyn Heights       |                           |                                       |                                 | 3,936                        | 0                             |                                  |  | 3,936                         |
| Browning               |                           |                                       |                                 | 10,430                       | 17,592                        | 2,406                            |  | 30,428                        |
| Brownington            |                           |                                       |                                 | 4,211                        | 0                             |                                  |  | 4,211                         |
| Brumley                |                           |                                       |                                 | 3,582                        | 4,266                         |                                  |  | 7,848                         |
| Brunswick              |                           |                                       |                                 | 33,770                       | 199,011                       |                                  |  | 232,781                       |
| Bucklin                |                           |                                       |                                 | 18,380                       | 35,591                        | 1,959                            |  | 55,930                        |
| Buckner                |                           |                                       |                                 | 121,067                      | 410,288                       | 42,403                           |  | 573,758                       |
| Buffalo                |                           |                                       |                                 | 121,382                      | 1,043,792                     |                                  |  | 1,165,174                     |
| Bull Creek Village     |                           |                                       |                                 | 23,733                       | 19,646                        |                                  |  | 43,379                        |

See page 75 for an explanation of footnote references.

| Cash         Cash <thcash< th="">         Cash         Cash         <thc< th=""><th>City</th><th>Cigarette<br/>Tax<br/>(a,h)</th><th>County<br/>Private Car<br/>Tax<br/>(b,h)</th><th>Financial<br/>Inst. Tax<br/>(c,h)</th><th>Fuel Tax<br/>and Fee<br/>(d,h)</th><th>Local<br/>Sales Tax<br/>(e,h,i)</th><th>Local Option<br/>Use Tax<br/>(f,h)</th><th>Riverboat<br/>Gaming<br/>Taxes &amp; Fees<br/>(g,h)</th><th>Total<br/>(Memorandum<br/>Only)</th></thc<></thcash<> | City           | Cigarette<br>Tax<br>(a,h) | County<br>Private Car<br>Tax<br>(b,h) | Financial<br>Inst. Tax<br>(c,h) | Fuel Tax<br>and Fee<br>(d,h) | Local<br>Sales Tax<br>(e,h,i) | Local Option<br>Use Tax<br>(f,h) | Riverboat<br>Gaming<br>Taxes & Fees<br>(g,h) | Total<br>(Memorandum<br>Only) |
|--|----------------|---------------------------|---------------------------------------|---------------------------------|------------------------------|-------------------------------|----------------------------------|--|-------------------------------|
| Bunker         16,019         52,336         66,835           Burdington Junct.         21,136         0         22,136           Burterfield         166,054         1,880,993         2,047,047           Burterfield         18,499         5,705         24,204           Byrnes Mill         190,456         21,2,268         321,724           Gabool         84,464         468,889         553,353           Cainswile         11,493         0         11,493           Caldonia         11,493         0         11,493           Caldonia         18,859         35,523         36,974         994,623           Caldonia         18,636         789,273         36,974         994,623           Caldonia         18,6376         789,273         36,974         994,623           Caldonia         18,636         789,273         36,974         994,623           Caldonia         18,636         799,273         36,974         994,623           Caldonia         18,636         799,273         36,974         994,623           Caldonia         18,636         30,970,45         3,343,981         30,878           Caldonen point         18,636         30,970,45   |                |                           | (0,11)                                | (0,11)                          | (0,11)                       | (C,11,1)                      | (1,11)                           | (8,11)                                       | Onlyj                         |
| Bunker         16,019         52,336         66,835           Burdington Junct.         21,136         0         22,136           Burterfield         166,054         1,880,993         2,047,047           Burterfield         18,499         5,705         24,204           Byrnes Mill         190,456         21,2,268         321,724           Gabool         84,464         468,889         553,353           Cainswile         11,493         0         11,493           Caldonia         11,493         0         11,493           Caldonia         18,859         35,523         36,974         994,623           Caldonia         18,636         789,273         36,974         994,623           Caldonia         18,6376         789,273         36,974         994,623           Caldonia         18,636         789,273         36,974         994,623           Caldonia         18,636         799,273         36,974         994,623           Caldonia         18,636         799,273         36,974         994,623           Caldonia         18,636         30,970,45         3,343,981         30,878           Caldonen point         18,636         30,970,45   | Bunceton       | \$                        |                                       |                                 | 13 933                       | 8 1 5 7                       |                                  |  | 22 090                        |
| Budington Junct.         21,136         0         21,136           Burker         166,054         1,880,993         2,047,047           Burker         18,499         5,705         24,204           Byrnes Mill         109,456         212,268         321,724           Cabool         84,464         468,889         553,353           Cainsville         11,403         0         11,493           Cainov         11,403         0         11,493           Caldonia         5,117         28,562         33,679           Caldonia         18,459         35,523         36,974         994,623           Calloon         18,636         78,9273         36,974         994,623           Calloon         18,636         0         18,676         78,9273         36,974         141,185           Canden Point         18,656         0         18,676         78,9273         36,974         343,981           Candenton         146,336         3,107,645         3,343,981         3,425,954         3,245,954           Candenton         146,336         3,107,645         3,343,981         3,203,469         3,225,954           Candenton         14,93,309         2,8,053   |                | Ŷ                         |                                       |                                 |                              |                               |                                  |  |                               |
| Bude         166,054         1,880,993         2,047,047           Butterfield         18,99         5,705         24,204           Bymes Mill         109,456         212,268         321,724           Cabool         84,464         468,889         553,353           Cainsville         11,444         6,393         0         11,493           Calconia         5,117         28,562         33,679         33,679           Calhoun         18,459         35,523         53,982         53,982           California         11,493         7,275         18,768         20,974         994,623           Calverton Park         3,847         50,891         86,447         141,85         14,935         7,517         18,768           Canden Point         18,656         0         18,656         0         18,656         3,343,981         22,064,71         141,85         22,064,71         141,85         236,858         236,858         236,858         236,858         236,858         236,858         236,858         236,858         236,858         236,858         236,858         236,858         232,94,94         23,030         13,303         0         13,303         13,303         22,964,71         50,937<  |                |                           |                                       |                                 |                              |                               |                                  |  |                               |
| Burterfield         18,499         5,705         24,204           Byrnes Mill         109,456         212,268         321,724           Cabool         84,464         468,889         553,353           Cairoville         11,493         0         17,807           Cairo         11,493         0         11,493           Caldonia         5,117         28,562         33,679           Calloun         18,459         35,233         36,974         994,623           Calloon         18,459         35,233         36,974         994,623           Calloun         18,457         789,273         36,974         994,623           Calloa         11,493         7,275         18,768         18,768           Candern Park         3,847         50,891         86,447         141,185         3,343,981           Cameen N         7,517         0         7,517         0         7,517         3,343,981         3,203,469         3,203,469         3,203,469         3,203,459         3,203,469         3,203,469         3,203,469         3,203,469         3,203,469         3,203,469         3,203,469         3,203,469         3,203,469         3,203,469         3,203,469         3,203,469 <td< td=""><td></td><td></td><td></td><td></td><td></td><td></td><td></td><td></td><td></td></td<>   |                |                           |                                       |                                 |                              |                               |                                  |  |                               |
|  |                |                           |                                       |                                 |                              |                               |                                  |  |                               |
|  | Byrnes Mill    |                           |                                       |                                 | 109,456                      | 212,268                       |                                  |  | 321,724                       |
| $\begin{array}{cccccccccccccccccccccccccccccccccccc$   |                |                           |                                       |                                 |                              |                               |                                  |  |                               |
| Caledonia         5,117         28,562         33,679           Calhoun         18,459         35,523         53,982           California         168,376         789,273         36,974         994,623           Calloo         11,493         7,275         36,974         994,623           Calverton Park         3,847         50,891         86,447         1141,185           Carnden         7,517         0         7,517         7,517           Carnden Point         18,656         0         18,656         3,343,981           Cameron         146,336         3,197,645         3,343,981         3,43,981           Cameron         146,336         3,197,645         236,858         236,858           Canalou         13,303         0         13,303         0         13,303           Canton         23,656         428,588         3,203,469         32,203,469         32,203,469         32,203,469         32,203,469         32,203,469         32,203,469         32,203,469         32,203,469         32,203,469         32,203,469         32,203,469         32,203,469         32,203,469         32,203,469         32,203,469         32,203,469         32,203,469         32,203,469         32,203,469   | Cainsville     |                           |                                       |                                 | 11,414                       |                               |                                  |  | 17,807                        |
| Calhoun       18,459       35,523       53,982         California       168,376       789,273       36,974       994,623         Calverton Park       3,847       50,891       86,447       141,185         Camden N       7,517       0       7,517       18,656         Camden Point       18,656       0       18,656         Camden N       146,336       3,197,645       3,343,981         Camcon       3,09,500       3,035,004       3,342,954         Campbell       78,402       158,456       2236,858         Canalou       13,303       0       13,303         Canton       93,556       428,588       3,203,469       329,068,471         Cardvell       28,063       22,174       3,203,469       32,968,471         Cardvell       293,025       717,051       1,010,076       1,010,076         Cartvollton       148,933       712,998       66,609       244,024         Carthage       565,899       5971,586       6,537,485       6,537,485         Carthage       565,899       5971,586       6,537,485       6,537,485         Carthage       565,899       5971,586       6,65,019       2,744,349  | Cairo          |                           |                                       |                                 | 11,493                       | 0                             |                                  |  | 11,493                        |
| $ \begin{array}{cccccccccccccccccccccccccccccccccccc$  | Caledonia      |                           |                                       |                                 | 5,117                        | 28,562                        |                                  |  | 33,679                        |
| Callao11,4937,27518,768Calverton Park3,847 $50,891$ $86,447$ $141,185$ Carden $7,517$ $0$ $7,517$ Carden Point $18,656$ $0$ $18,656$ Cardenton $146,336$ $3,197,645$ $3,343,981$ Carneron $390,950$ $3,035,004$ $3,245,954$ Carneron $390,950$ $3,035,004$ $226,858$ Canalou $13,303$ $0$ $13,303$ Carton $93,556$ $428,588$ $522,144$ Cardwell $28,063$ $22,174$ $50,237$ Card Junction $293,025$ $717,051$ $1,010,076$ Carterville $74,427$ $152,988$ $16,609$ $244,024$ Carthage $565,899$ $5,971,586$ $6537,485$ Cartubersville $242,764$ $836,566$ $1,665,019$ $2,744,349$ Cartyown $10,066$ $0$ $10,666$ $0$ $00,666$  | Calhoun        |                           |                                       |                                 | 18,459                       | 35,523                        |                                  |  | 53,982                        |
| $ \begin{array}{cccccccccccccccccccccccccccccccccccc$  | California     |                           |                                       |                                 | 168,376                      | 789,273                       | 36,974                           |  | 994,623                       |
| Camden $7,517$ 0 $7,517$ Camden Point18,656018,656Camdenton146,3363,197,6453,343,981Cameron390,9503,035,0043,425,954Campbell78,402158,456236,858Canolou13,303013,303Canton93,556428,5883,203,469Cardwell28,06322,17450,237Cardwell293,025717,0511,010,076Carrollton148,933712,998861,931Carterville74,427152,98816,609244,024Carthage565,8995,971,5866,557,4349Carthage242,76436,6561,665,0192,744,349Carthersville242,76436,6661,665,0192,744,349Carthory10,666010,66610,665  | Callao         |                           |                                       |                                 | 11,493                       | 7,275                         |                                  |  | 18,768                        |
| $ \begin{array}{c} { \mbox{Canden Point}} & 18,656 & 0 & 18,656 \\ { \mbox{Candenton}} & 146,336 & 3,197,645 & 3,343,981 \\ { \mbox{Cameron}} & 390,950 & 3,035,004 & 3,343,981 \\ { \mbox{Campbell}} & 390,950 & 3,035,004 & 3,425,954 \\ { \mbox{Canadou}} & 13,303 & 0 & 13,303 \\ \hline { \mbox{Canton}} & 93,556 & 428,588 & 522,144 \\ { \mbox{Cape Girardeau}} & 1,493,309 & 28,271,693 & 3,203,469 & 32,968,471 \\ { \mbox{Cardwell}} & 28,063 & 22,174 & 50,237 \\ { \mbox{Cardwell}} & 28,063 & 22,174 & 50,237 \\ { \mbox{Cardwell}} & 293,025 & 717,051 & 1,010,076 \\ { \mbox{Cardwell}} & 293,025 & 717,051 & 1,010,076 \\ { \mbox{Cardwell}} & 293,025 & 717,051 & 1,010,076 \\ { \mbox{Cardwell}} & 242,764 & 836,566 & 1,669 & 244,024 \\ { \mbox{Carthage}} & 565,899 & 5,971,586 & 6,537,485 \\ { \mbox{Cartwelle}} & 242,764 & 836,566 & 1,665,019 & 2,744,349 \\ { \mbox{Cartwelle}} & 242,764 & 836,566 & 1,665,019 & 2,744,349 \\ { \mbox{Cartwelle}} & 10,666 & 0 & 10,666 \\ \hline \end{array} $  | Calverton Park | 3,847                     |                                       |                                 | 50,891                       | 86,447                        |                                  |  | 141,185                       |
| $\begin{array}{cccc} Camdenton & 146,336 & 3,197,645 & 3,343,981 \\ Cameron & 390,950 & 3,035,004 & 3,425,954 \\ Campbell & 78,402 & 158,456 & 236,858 \\ Canalou & 13,303 & 0 & 13,303 \\ \hline Canton & 93,556 & 428,588 & 522,144 \\ Cape Girardeau & 1,493,309 & 28,271,693 & 3,203,469 & 32,968,471 \\ Cardwell & 28,063 & 22,174 & 50,237 \\ Carl Junction & 293,025 & 717,051 & 1,010,076 \\ Carrollton & 148,933 & 712,998 & 16,609 & 244,024 \\ Carterville & 74,427 & 152,988 & 16,609 & 244,024 \\ Carthage & 565,899 & 5,971,586 & 6,537,485 \\ Caruthersville & 242,764 & 836,566 & 1,665,019 & 2,744,349 \\ Carytown & 10,666 & 0 & 10,666 \\ \hline \end{array}$   | Camden         |                           |                                       |                                 | 7,517                        | 0                             |                                  |  | 7,517                         |
| $\begin{array}{cccccccccccccccccccccccccccccccccccc$   | Camden Point   |                           |                                       |                                 | 18,656                       | 0                             |                                  |  | 18,656                        |
| $\begin{array}{c} { \begin{tabular}{ c c c c c } Campbell & 78,402 & 158,456 & 236,858 \\ \hline Canalou & 13,303 & 0 & 13,303 \\ \hline Canton & 93,556 & 428,588 & 522,144 \\ Cape Girardeau & 1,493,309 & 28,271,693 & 3,203,469 & 32,968,471 \\ Cardwell & 28,063 & 22,174 & 50,237 \\ Card Junction & 293,025 & 717,051 & 1,010,076 \\ Carrollton & 148,933 & 712,998 & 16,609 & 244,024 \\ Carthage & 565,899 & 5,971,586 & 6,537,485 \\ Caruthersville & 74,427 & 152,988 & 16,609 & 244,024 \\ Carthage & 565,899 & 5,971,586 & 6,537,485 \\ Caruthersville & 242,764 & 836,566 & 1,665,019 & 2,744,349 \\ Carytown & 10,666 & 0 & 10,666 \\ \end{array}$  | Camdenton      |                           |                                       |                                 | 146,336                      | 3,197,645                     |                                  |  | 3,343,981                     |
| Canalou13,303013,303Canton93,556428,588522,144Cape Girardeau1,493,30928,271,6933,203,46932,968,471Cardwell28,06322,17450,237Carl Junction293,025717,0511,010,076Carrollton148,933712,99816,609244,024Carthage565,8995,971,5866,537,485Caruthersville242,764836,5661,665,0192,744,349Carytown10,666010,66610,666  | Cameron        |                           |                                       |                                 | 390,950                      | 3,035,004                     |                                  |  | 3,425,954                     |
| $\begin{array}{c} \mbox{Canton} & 93,556 & 428,588 & 522,144 \\ \mbox{Cape Girardeau} & 1,493,309 & 28,271,693 & 3,203,469 & 32,968,471 \\ \mbox{Cardwell} & 28,063 & 22,174 & 50,237 \\ \mbox{Carl Junction} & 293,025 & 717,051 & 1,010,076 \\ \mbox{Carrollton} & 148,933 & 712,998 & 16,609 & 244,024 \\ \mbox{Carthage} & 565,899 & 5,971,586 & 6,537,485 \\ \mbox{Caruthersville} & 242,764 & 836,566 & 1,665,019 & 2,744,349 \\ \mbox{Carytown} & 10,666 & 0 & 10,666 \end{array}$  | Campbell       |                           |                                       |                                 | 78,402                       | 158,456                       |                                  |  | 236,858                       |
| $\begin{array}{c} \mbox{Cape Girardeau} & 1,493,309 & 28,271,693 & 3,203,469 & 32,968,471 \\ \mbox{Cardwell} & 28,063 & 22,174 & 50,237 \\ \mbox{Carl Junction} & 293,025 & 717,051 & 1,010,076 \\ \mbox{Carrollton} & 148,933 & 712,998 & 16,609 & 244,024 \\ \mbox{Carterville} & 74,427 & 152,988 & 16,609 & 244,024 \\ \mbox{Carthage} & 565,899 & 5,971,586 & 6,537,485 \\ \mbox{Caruthersville} & 242,764 & 836,566 & 1,665,019 & 2,744,349 \\ \mbox{Carytown} & 10,666 & 0 & 10,666 \end{array}$  | Canalou        |                           |                                       |                                 | 13,303                       | 0                             |                                  |  | 13,303                        |
| Cardwell       28,063       22,174       50,237         Carl Junction       293,025       717,051       1,010,076         Carrollton       148,933       712,998       861,931         Carterville       74,427       152,988       16,609       244,024         Carthage       565,899       5,971,586       6,537,485         Caruthersville       242,764       836,566       1,665,019       2,744,349         Carytown       10,666       0       10,666       10   | Canton         |                           |                                       |                                 | 93,556                       | 428,588                       |                                  |  | 522,144                       |
| Carl Junction       293,025       717,051       1,010,076         Carrollton       148,933       712,998       861,931         Carterville       74,427       152,988       16,609       244,024         Carthage       565,899       5,971,586       6,537,485         Caruthersville       242,764       836,566       1,665,019       2,744,349         Carytown       10,666       0       10,666  | Cape Girardeau |                           |                                       |                                 | 1,493,309                    | 28,271,693                    |                                  | 3,203,469                                    | 32,968,471                    |
| Carrollton148,933712,998861,931Carterville74,427152,98816,609244,024Carthage565,8995,971,5866,537,485Caruthersville242,764836,5661,665,0192,744,349Carytown10,666010,666   | Cardwell       |                           |                                       |                                 | 28,063                       | 22,174                        |                                  |  | 50,237                        |
| Carterville74,427152,98816,609244,024Carthage565,8995,971,5866,537,485Caruthersville242,764836,5661,665,0192,744,349Carytown10,666010,666  | Carl Junction  |                           |                                       |                                 | 293,025                      | 717,051                       |                                  |  | 1,010,076                     |
| Carthage565,8995,971,5866,537,485Caruthersville242,764836,5661,665,0192,744,349Carytown10,666010,666   | Carrollton     |                           |                                       |                                 | 148,933                      | 712,998                       |                                  |  | 861,931                       |
| Caruthersville242,764836,5661,665,0192,744,349Carytown10,666010,666  |                |                           |                                       |                                 |                              |                               | 16,609                           |  |                               |
| Carytown 10,666 0 10,666   |                |                           |                                       |                                 |                              |                               |                                  |  |                               |
|  | Caruthersville |                           |                                       |                                 |                              | 836,566                       |                                  | 1,665,019                                    |                               |
| Cassville 128,545 2,269,153 2,397,698  | Carytown       |                           |                                       |                                 |                              |                               |                                  |  |                               |
|  | Cassville      |                           |                                       |                                 | 128,545                      | 2,269,153                     |                                  |  | 2,397,698                     |

See page 75 for an explanation of footnote references.

| C'.                                | Cigarette<br>Tax | County<br>Private Car<br>Tax | Financial<br>Inst. Tax | Fuel Tax<br>and Fee | Local<br>Sales Tax | Local Option<br>Use Tax | Riverboat<br>Gaming<br>Taxes & Fees | Total<br>(Memorandum |
|------------------------------------|------------------|------------------------------|------------------------|---------------------|--------------------|-------------------------|-------------------------------------|----------------------|
| City<br>(continued from previous p | (a,h)            | (b,h)                        | (c,h)                  | (d,h)               | (e,h,i)            | (f,h)                   | (g,h)                               | Only)                |
|                                    |                  |                              |                        |                     |                    |                         |                                     |                      |
|                                    | \$               |                              |                        | 2,637               | 0                  |                         |                                     | 2,637                |
| Cedar Hill Lakes                   |                  |                              |                        | 9,328               | 0                  |                         |                                     | 9,328                |
| Center                             |                  |                              |                        | 19,994              | 49,519             |                         |                                     | 69,513               |
| Centertown                         |                  |                              |                        | 10,942              | 21,114             |                         |                                     | 32,056               |
| Centerview                         |                  |                              |                        | 10,509              | 0                  |                         |                                     | 10,509               |
| Centerville                        |                  |                              |                        | 7,517               | 6,016              |                         |                                     | 13,533               |
| Centralia                          |                  |                              |                        | 158,497             | 816,477            |                         |                                     | 974,974              |
| Chaffee                            |                  |                              |                        | 116,305             | 376,391            |                         |                                     | 492,696              |
| Chain of Rocks                     |                  |                              |                        | 3,660               | 0                  |                         |                                     | 3,660                |
| Chain-O-Lakes                      |                  |                              |                        | 4,959               | 0                  |                         |                                     | 4,959                |
| Chamois                            |                  |                              |                        | 15,586              | 20,939             |                         |                                     | 36,525               |
| Champ                              | 39               |                              |                        | 512                 | 0                  |                         |                                     | 551                  |
| Charlack                           | 4,055            |                              |                        | 53,646              | 91,127             |                         |                                     | 148,828              |
| Charleston                         |                  |                              |                        | 234,066             | 6,941,530          |                         |                                     | 7,175,596            |
| Chesterfield                       | 141,273          |                              |                        | 1,868,909           | 7,197,929          |                         |                                     | 9,208,111            |
| Chilhowee                          |                  |                              |                        | 12,792              | 13,808             |                         |                                     | 26,600               |
| Chillicothe                        |                  |                              |                        | 374,498             | 4,369,319          | 69,665                  |                                     | 4,813,482            |
| Chula                              |                  |                              |                        | 8,265               | 0                  |                         |                                     | 8,265                |
| Clarence                           |                  |                              |                        | 31,999              | 91,287             |                         |                                     | 123,286              |
| Clark                              |                  |                              |                        | 11,729              | 14,360             | 13,189                  |                                     | 39,278               |
| Clarksburg                         |                  |                              |                        | 13,146              | 6,847              |                         |                                     | 19,993               |
| Clarksdale                         |                  |                              |                        | 10,666              | 12,608             |                         |                                     | 23,274               |
| Clarkson Valley                    | 7,831            |                              |                        | 103,592             | 0                  |                         |                                     | 111,423              |
| Clarksville                        | ,                |                              |                        | 17,396              | 27,247             |                         |                                     | 44,643               |
| Clarkton                           |                  |                              |                        | 50,694              | 67,686             |                         |                                     | 118,380              |
| Claycomo                           |                  |                              |                        | 56,283              | 456,072            |                         |                                     | 512,355              |
| Clayton                            | 100,488          |                              |                        | 627,338             | 3,728,072          |                         |                                     | 4,455,898            |
| Clearmont                          | ,                |                              |                        | 6,691               | 0                  |                         |                                     | 6,691                |
| Cleveland                          |                  |                              |                        | 26,016              | 108,792            |                         |                                     | 134,808              |
| Clever                             |                  |                              |                        | 84,188              | 367,073            |                         |                                     | 451,261              |

See page 75 for an explanation of footnote references.

| City   | Cigarette<br>Tax<br>(a,h) | County<br>Private Car<br>Tax<br>(b,h) | Financial<br>Inst. Tax<br>(c,h) | Fuel Tax<br>and Fee<br>(d,h)                    | Local<br>Sales Tax<br>(e,h,i)                         | Local Option<br>Use Tax<br>(f,h) | Riverboat<br>Gaming<br>Taxes & Fees<br>(g,h) | Total<br>(Memorandum<br>Only)                         |
|--|---------------------------|---------------------------------------|---------------------------------|---|---|----------------------------------|--|---|
| (continued from previous page  | ge)                       | (0,11)                                | (0,11)                          | (0,11)  | (0,11,1)  | (1,11)                           | (g,11)                                       | Omyj  |
| Cliff Village \$<br>Clifton Hill   |                           |                                       |                                 | 1,574<br>4,487                                  | 0<br>0  |                                  |  | 1,574<br>4,487  |
| Climax Springs<br>Clinton<br>Clyde   |                           |                                       |                                 | 2,865<br>354,543<br>3,227                       | 5,070<br>4,014,230<br>0                               | 255,468                          |  | 7,935<br>4,624,241<br>3,227                           |
| Cobalt City<br>Coffey  |                           |                                       |                                 | 8,895<br>6,533                                  | 0<br>0  |                                  |  | 8,895<br>6,533  |
| Cole Camp<br>Collins<br>Columbia   |                           |                                       |                                 | 44,121<br>6,258<br>4,270,419                    | 203,035<br>72,593<br>48,368,103                       | 13,935<br>4,906                  |  | 261,091<br>83,757<br>52,638,522                       |
| Commerce<br>Conception Junct.<br>Concordia<br>Coney Island<br>Conway                       |                           |                                       |                                 | 2,637<br>7,793<br>96,429<br>2,952<br>31,015     | $0 \\ 0 \\ 692,925 \\ 0 \\ 151,983$                   |                                  |  | 2,637<br>7,793<br>789,354<br>2,952<br>182,998         |
| Cool Valley<br>Cooter<br>Corder<br>Corning<br>Cosby  | 3,558                     |                                       |                                 | 47,073<br>18,459<br>15,901<br>590<br>4,880      | 72,439<br>0<br>13,692<br>0<br>0                       | 5,140                            |  | 123,070<br>18,459<br>34,733<br>590<br>4,880           |
| Cottleville<br>Country Club Village<br>Country Club Hills<br>Country Life Acres<br>Cowgill | 3,790<br>220              |                                       |                                 | 121,028<br>96,389<br>50,143<br>2,913<br>7,399   | 1,423,591<br>90,791<br>142,059<br>0<br>0              |                                  |  | 1,544,619<br>187,180<br>195,992<br>3,133<br>7,399     |
| Craig<br>Crane<br>Creighton<br>Crestwood<br>Creve Coeur                                    | 35,438<br>53,056          |                                       |                                 | 9,761<br>57,542<br>13,736<br>468,841<br>701,884 | 12,554<br>201,033<br>13,598<br>2,919,548<br>2,051,216 | 11,352                           |  | 22,315<br>269,927<br>27,334<br>3,423,827<br>2,806,156 |

See page 75 for an explanation of footnote references.

| C.                              | Cigarette<br>Tax | County<br>Private Car<br>Tax | Financial<br>Inst. Tax | Fuel Tax<br>and Fee | Local<br>Sales Tax | Local Option<br>Use Tax | Riverboat<br>Gaming<br>Taxes & Fees | Total<br>(Memorandum |
|---------------------------------|------------------|------------------------------|------------------------|---------------------|--------------------|-------------------------|-------------------------------------|----------------------|
| City<br>(continued from previou | (a,h)            | (b,h)                        | (c,h)                  | (d,h)               | (e,h,i)            | (f,h)                   | (g,h)                               | Only)                |
| ` 1                             | 10,              |                              |                        |                     |                    |                         |                                     |                      |
| Crocker                         | \$               |                              |                        | 43,688              | 161,514            |                         |                                     | 205,202              |
| Cross Timbers                   |                  |                              |                        | 8,501               | 0                  |                         |                                     | 8,501                |
| Crystal City                    |                  |                              |                        | 191,086             | 1,844,025          |                         |                                     | 2,035,111            |
| Crystal Lake Park               | 1,398            |                              |                        | 18,499              | 31,423             |                         |                                     | 51,320               |
| Crystal Lakes                   |                  |                              |                        | 14,090              | 8,449              |                         |                                     | 22,539               |
| Cuba                            |                  |                              |                        | 132,088             | 1,477,621          |                         |                                     | 1,609,709            |
| Curryville                      |                  |                              |                        | 8,856               | 7,427              |                         |                                     | 16,283               |
| Dadeville                       |                  |                              |                        | 9,210               | 0                  |                         |                                     | 9,210                |
| Dalton                          |                  |                              |                        | 669                 | 0                  |                         |                                     | 669                  |
| Dardenne Prairie                |                  |                              |                        | 452,389             | 1,715,731          |                         |                                     | 2,168,120            |
| Darlington                      |                  |                              |                        | 4,762               | 0                  |                         |                                     | 4,762                |
| Dearborn                        |                  |                              |                        | 19,522              | 62,354             |                         |                                     | 81,876               |
| Deepwater                       |                  |                              |                        | 17,042              | 18,892             |                         |                                     | 35,934               |
| Deerfield                       |                  |                              |                        | 3,188               | 0                  |                         |                                     | 3,188                |
| DeKalb                          |                  |                              |                        | 8,659               | 0                  |                         |                                     | 8,659                |
| Dellwood                        | 14,950           |                              |                        | 197,777             | 489,540            |                         |                                     | 702,267              |
| Delta                           | ,                |                              |                        | 17,239              | 29,150             |                         |                                     | 46,389               |
| Dennis Acres                    |                  |                              |                        | 2,991               | 0                  |                         |                                     | 2,991                |
| Denver                          |                  |                              |                        | 1,535               | 0                  |                         |                                     | 1,535                |
| Des Arc                         |                  |                              |                        | 6,966               | 0                  |                         |                                     | 6,966                |
| Desloge                         |                  |                              |                        | 198,919             | 2,805,368          |                         |                                     | 3,004,287            |
| De Soto                         |                  |                              |                        | 251,896             | 1,998,902          |                         |                                     | 2,250,798            |
| Des Peres                       | 24,911           |                              |                        | 329,550             | 6,862,919          | 658,905                 |                                     | 7,876,285            |
| De Witt                         | ,                |                              |                        | 4,880               | 0                  | ,                       |                                     | 4,880                |
| Dexter                          |                  |                              |                        | 309,517             | 3,003,459          | 128,689                 |                                     | 3,441,665            |
| Diamond                         |                  |                              |                        | 35,502              | 286,295            |                         |                                     | 321,797              |
| Diehlstadt                      |                  |                              |                        | 6,337               | 0                  |                         |                                     | 6,337                |
| Diggins                         |                  |                              |                        | 11,768              | 11,501             |                         |                                     | 23,269               |
| Dixon                           |                  |                              |                        | 60,967              | 261,459            |                         |                                     | 322,426              |
| Doniphan                        |                  |                              |                        | 78,599              | 1,018,270          |                         |                                     | 1,096,869            |

See page 75 for an explanation of footnote references.

| City                       | (- 1-)        | Tax   | Financial<br>Inst. Tax | Fuel Tax<br>and Fee | Local<br>Sales Tax | Local Option<br>Use Tax | Gaming<br>Taxes & Fees | Total<br>(Memorandum<br>Only) |
|----------------------------|---------------|-------|------------------------|---------------------|--------------------|-------------------------|------------------------|-------------------------------|
| (continued from previous p | (a,h)<br>age) | (b,h) | (c,h)                  | (d,h)               | (e,h,i)            | (f,h)                   | (g,h)                  | Onlyj                         |
|                            | 0,            |       |                        |                     |                    |                         |                        |                               |
|                            | \$            |       |                        | 24,796              | 79,112             |                         |                        | 103,908                       |
| Dover                      |               |       |                        | 4,054               | 0                  |                         |                        | 4,054                         |
| Downing                    |               |       |                        | 13,185              | 0                  |                         |                        | 13,185                        |
| Drexel                     |               |       |                        | 37,981              | 222,920            |                         |                        | 260,901                       |
| Dudley                     |               |       |                        | 9,131               | 50,980             |                         |                        | 60,111                        |
| Duenweg                    |               |       |                        | 44,121              | 236,065            |                         |                        | 280,186                       |
| Duquesne                   |               |       |                        | 69,389              | 557,007            |                         |                        | 626,396                       |
| Dutchtown                  |               |       |                        | 3,700               | 4,106              |                         |                        | 7,806                         |
| Eagleville                 |               |       |                        | 12,437              | 364,790            |                         |                        | 377,227                       |
| East Lynne                 |               |       |                        | 11,926              | 16,682             |                         |                        | 28,608                        |
| Easton                     |               |       |                        | 9,210               | 10,255             |                         |                        | 19,465                        |
| East Prairie               |               |       |                        | 125,003             | 652,910            |                         |                        | 777,913                       |
| Edgar Springs              |               |       |                        | 8,187               | 27,547             |                         |                        | 35,734                        |
| Edgerton                   |               |       |                        | 21,490              | 22,062             |                         |                        | 43,552                        |
| Edina                      |               |       |                        | 46,286              | 139,687            |                         |                        | 185,973                       |
| Edmundson                  | 2,481         |       |                        | 32,825              | 1,015,579          | 7,873                   |                        | 1,058,758                     |
| Eldon                      | ,             |       |                        | 179,751             | 1,887,669          | ,                       |                        | 2,067,420                     |
| El Dorado Springs          |               |       |                        | 141,416             | 872,546            |                         |                        | 1,013,962                     |
| Ellington                  |               |       |                        | 38,847              | 439,369            |                         |                        | 478,216                       |
| Ellisville                 | 27,172        |       |                        | 359,463             | 2,807,652          |                         |                        | 3,194,287                     |
| Ellsinore                  |               |       |                        | 17,554              | 128,992            |                         |                        | 146,546                       |
| Elmer                      |               |       |                        | 3,149               | 0                  |                         |                        | 3,149                         |
| Elmira                     |               |       |                        | 1,968               | 0                  |                         |                        | 1,968                         |
| Elmo                       |               |       |                        | 6,612               | 0                  |                         |                        | 6,612                         |
| Elsberry                   |               |       |                        | 76,120              | 249,335            | 14,493                  |                        | 339,948                       |
| Emerald Beach              |               |       |                        | 8,974               | 0                  |                         |                        | 8,974                         |
| Eminence                   |               |       |                        | 23,615              | 226,958            |                         |                        | 250,573                       |
| Emma                       |               |       |                        | 9,171               | 15,966             |                         |                        | 25,137                        |
| Eolia                      |               |       |                        | 20,545              | 38,770             |                         |                        | 59,315                        |
| Essex                      |               |       |                        | 18,577              | 12,692             | 2,966                   |                        | 34,235                        |

See page 75 for an explanation of footnote references.

| City                       | Cigarette<br>Tax | County<br>Private Car<br>Tax | Financial<br>Inst. Tax | Fuel Tax<br>and Fee | Local<br>Sales Tax | Local Option<br>Use Tax | Riverboat<br>Gaming<br>Taxes & Fees | Total<br>(Memorandum |
|----------------------------|------------------|------------------------------|------------------------|---------------------|--------------------|-------------------------|-------------------------------------|----------------------|
| (continued from previo     | (a,h)            | (b,h)                        | (c,h)                  | (d,h)               | (e,h,i)            | (f,h)                   | (g,h)                               | Only)                |
| · · ·                      | 1 0 /            |                              |                        | • • • •             |                    |                         |                                     |                      |
| Ethel                      | \$               |                              |                        | <b>2,44</b> 0       | 0                  |                         |                                     | 2,440                |
| Eureka                     | 30,314           |                              |                        | 401,026             | 2,547,485          |                         |                                     | 2,978,825            |
| Everton                    |                  |                              |                        | 12,555              | 26,979<br>29,779   |                         |                                     | 39,534               |
| Ewing<br>Excelsior Estates |                  |                              |                        | 17,947              | 28,778<br>0        |                         |                                     | 46,725               |
| Excelsior Estates          |                  |                              |                        | 5,786               | 0                  |                         |                                     | 5,786                |
| Excelsior Springs          |                  |                              |                        | 436,252             | 5,998,985          | 442,755                 |                                     | 6,877,992            |
| Exeter                     |                  |                              |                        | 30,385              | 22,215             |                         |                                     | 52,600               |
| Fairfax                    |                  |                              |                        | 25,111              | 30,636             | 5,043                   |                                     | 60,790               |
| Fair Grove                 |                  |                              |                        | 54,827              | 360,632            |                         |                                     | 415,459              |
| Fair Play                  |                  |                              |                        | 18,695              | 40,596             |                         |                                     | 59,291               |
| Fairview                   |                  |                              |                        | 15,074              | 12,073             |                         |                                     | 27,147               |
| Farber                     |                  |                              |                        | 12,673              | 10,261             |                         |                                     | 22,934               |
| Farley                     |                  |                              |                        | 10,587              | 0                  |                         |                                     | 10,587               |
| Farmington                 |                  |                              |                        | 639,185             | 7,922,588          |                         |                                     | 8,561,773            |
| Fayette                    |                  |                              |                        | 105,796             | 265,653            | 25,546                  |                                     | 396,995              |
|                            |                  |                              |                        |                     |                    |                         |                                     |                      |
| Fenton                     | 11,966           |                              |                        | 158,301             | 4,129,988          |                         |                                     | 4,300,255            |
| Ferguson                   | 63,082           |                              |                        | 834,523             | 3,128,475          |                         |                                     | 4,026,080            |
| Ferrelview                 |                  |                              |                        | 17,751              | 17,423             |                         |                                     | 35,174               |
| Festus                     |                  |                              |                        | 456,640             | 6,471,579          |                         |                                     | 6,928,219            |
| Fidelity                   |                  |                              |                        | 10,115              | 0                  |                         |                                     | 10,115               |
| Fillmore                   |                  |                              |                        | 7,242               | 0                  |                         |                                     | 7,242                |
| Fisk                       |                  |                              |                        | 13,461              | 30,689             |                         |                                     | 44,150               |
| Fleming                    |                  |                              |                        | 5,038               | 0                  |                         |                                     | 5,038                |
| Flemington                 |                  |                              |                        | 5,825               | 0                  |                         |                                     | 5,825                |
| Flint Hill                 |                  |                              |                        | 20,663              | 76,217             |                         |                                     | 96,880               |
| Flordell Hills             | 2,446            |                              |                        | 32,353              | 54,957             | 10,380                  |                                     | 100,136              |
| Florissant                 | 155,179          |                              |                        | 2,052,871           | 7,195,562          | 10,000                  |                                     | 9,403,612            |
| Foley                      | 100,177          |                              |                        | 6,337               | 4,668              |                         |                                     | 11,005               |
| Fordland                   |                  |                              |                        | 31,487              | 43,529             |                         |                                     | 75,016               |
| Forest City                |                  |                              |                        | 10,548              | 8,704              |                         |                                     | 19,252               |
| 1 offore only              |                  |                              |                        | 10,010              | 0,701              |                         |                                     | 17,202               |

See page 75 for an explanation of footnote references.

| City                    | Cigarette<br>Tax<br>(a,h) | County<br>Private Car<br>Tax<br>(b,h) | Financial<br>Inst. Tax<br>(c,h) | Fuel Tax<br>and Fee<br>(d,h) | Local<br>Sales Tax<br>(e,h,i) | Local Option<br>Use Tax<br>(f,h) | Riverboat<br>Gaming<br>Taxes & Fees<br>(g,h) | Total<br>(Memorandum<br>Only) |
|-------------------------|---------------------------|---------------------------------------|---------------------------------|------------------------------|-------------------------------|----------------------------------|--|-------------------------------|
| (continued from previou |                           | (0,11)                                | (C,II)                          | (d,11)                       | (C,11,1)                      | (1,11)                           | (8,11)                                       | Olliy)                        |
| Foristell               | \$                        |                                       |                                 | 19,876                       | 553,604                       | 67,471                           |  | 640,951                       |
| Forsyth                 | Ψ                         |                                       |                                 | 88,754                       | 861,731                       | 07,171                           |  | 950,485                       |
| Fortescue               |                           |                                       |                                 | 1,259                        | 0                             |                                  |  | 1,259                         |
| Foster                  |                           |                                       |                                 | 4,605                        | 0                             |                                  |  | 4,605                         |
| Fountain N' Lakes       |                           |                                       |                                 | 6,494                        | 0                             |                                  |  | 6,494                         |
| Frankford               |                           |                                       |                                 | 12,713                       | 12,230                        |                                  |  | 24,943                        |
| Franklin                |                           |                                       |                                 | 3,739                        | 3,380                         |                                  |  | 7,119                         |
| Fredericktown           |                           |                                       |                                 | 156,844                      | 1,429,266                     |                                  |  | 1,586,110                     |
| Freeburg                |                           |                                       |                                 | 17,200                       | 115,186                       |                                  |  | 132,386                       |
| Freeman                 |                           |                                       |                                 | 18,971                       | 35,276                        |                                  |  | 54,247                        |
| Freistatt               |                           |                                       |                                 | 6,415                        | 0                             |                                  |  | 6,415                         |
| Fremont Hills           |                           |                                       |                                 | 32,510                       | 36,456                        | 4,373                            |  | 73,339                        |
| Frohna                  |                           |                                       |                                 | 9,997                        | 0                             |                                  |  | 9,997                         |
| Frontenac               | 10,359                    |                                       |                                 | 137,047                      | 2,610,112                     |                                  |  | 2,757,518                     |
| Fulton                  |                           |                                       |                                 | 503,398                      | 3,224,408                     |                                  |  | 3,727,806                     |
| Gainesville             |                           |                                       |                                 | 30,424                       | 268,002                       |                                  |  | 298,426                       |
| Galena                  |                           |                                       |                                 | 17,318                       | 37,779                        |                                  |  | 55,097                        |
| Gallatin                |                           |                                       |                                 | 70,295                       | 314,582                       | 29,774                           |  | 414,651                       |
| Galt                    |                           |                                       |                                 | 9,958                        | 0                             |                                  |  | 9,958                         |
| Garden City             |                           |                                       |                                 | 64,627                       | 247,553                       |                                  |  | 312,180                       |
| Gasconade               |                           |                                       |                                 | 8,777                        | 2,280                         |                                  |  | 11,057                        |
| Gentry                  |                           |                                       |                                 | 2,834                        | 0                             |                                  |  | 2,834                         |
| Gerald                  |                           |                                       |                                 | 52,937                       | 291,111                       |                                  |  | 344,048                       |
| Gerster                 |                           |                                       |                                 | 984                          | 384                           |                                  |  | 1,368                         |
| Gibbs                   |                           |                                       |                                 | 4,211                        | 0                             |                                  |  | 4,211                         |
| Gideon                  |                           |                                       |                                 | 43,019                       | 37,953                        |                                  |  | 80,972                        |
| Gilliam                 |                           |                                       |                                 | 7,754                        | 5,617                         |                                  |  | 13,371                        |
| Gilman City             |                           |                                       |                                 | 15,074                       | 27,587                        |                                  |  | 42,661                        |
| Gladstone               |                           |                                       |                                 | 1,000,105                    | 8,745,271                     | 473,453                          |  | 10,218,829                    |
| Glasgow                 |                           |                                       |                                 | 43,413                       | 182,396                       | 28,702                           |  | 254,511                       |

See page 75 for an explanation of footnote references.

| City                   | Cigarette<br>Tax<br>(a,h) | County<br>Private Car<br>Tax<br>(b,h) | Financial<br>Inst. Tax<br>(c,h) | Fuel Tax<br>and Fee<br>(d,h) | Local<br>Sales Tax<br>(e,h,i) | Local Option<br>Use Tax<br>(f,h) | Riverboat<br>Gaming<br>Taxes & Fees<br>(g,h) | Total<br>(Memorandum<br>Only) |
|------------------------|---------------------------|---------------------------------------|---------------------------------|------------------------------|-------------------------------|----------------------------------|--|-------------------------------|
| (continued from previo |                           | (0,11)                                | (C,11)                          | (0,11)                       | (0,11,1)                      | (1,11)                           | (8,11)                                       | Olity)                        |
| Glenaire               | \$                        |                                       |                                 | 21,450                       | 0                             |                                  |  | 21,450                        |
| Glenallen              | Ψ                         |                                       |                                 | 3,345                        | 0                             |                                  |  | 3,345                         |
| Glendale               | 17,628                    |                                       |                                 | 233,200                      | 552,845                       | 74,819                           |  | 878,492                       |
| Glen Echo Park         | 476                       |                                       |                                 | 6,297                        | 0                             | 71,017                           |  | 6,773                         |
| Glenwood               | 170                       |                                       |                                 | 7,714                        | 0                             |                                  |  | 7,714                         |
| Golden City            |                           |                                       |                                 | 30,109                       | 82,489                        |                                  |  | 112,598                       |
| Goodman                |                           |                                       |                                 | 49,120                       | 80,854                        |                                  |  | 129,974                       |
| Gordonville            |                           |                                       |                                 | 15,389                       | 13,432                        |                                  |  | 28,821                        |
| Gower                  |                           |                                       |                                 | 60,061                       | 111,813                       | 16,671                           |  | 188,545                       |
| Graham                 |                           |                                       |                                 | 6,730                        | 0                             |                                  |  | 6,730                         |
| Grain Valley           |                           |                                       |                                 | 505,917                      | 2,134,488                     |                                  |  | 2,640,405                     |
| Granby                 |                           |                                       |                                 | 83,991                       | 283,867                       |                                  |  | 367,858                       |
| Grand Falls Plaza      |                           |                                       |                                 | 4,487                        | 0                             |                                  |  | 4,487                         |
| Grandin                |                           |                                       |                                 | 9,564                        | 18,540                        |                                  |  | 28,104                        |
| Grand Pass             |                           |                                       |                                 | 2,598                        | 0                             |                                  |  | 2,598                         |
| Grandview              |                           |                                       |                                 | 963,304                      | 6,317,963                     |                                  |  | 7,281,267                     |
| Granger                |                           |                                       |                                 | 1,338                        | 0                             |                                  |  | 1,338                         |
| Grant City             |                           |                                       |                                 | 33,809                       | 165,932                       |                                  |  | 199,741                       |
| Grantwood              | 2,568                     |                                       |                                 | 33,967                       | 151,096                       | 10,898                           |  | 198,529                       |
| Gravois Mills          |                           |                                       |                                 | 5,668                        | 44,165                        |                                  |  | 49,833                        |
| Green Castle           |                           |                                       |                                 | 10,824                       | 2,672                         |                                  |  | 13,496                        |
| Green City             |                           |                                       |                                 | 25,859                       | 56,463                        |                                  |  | 82,322                        |
| Greendale              | 1,937                     |                                       |                                 | 25,622                       | 53,244                        |                                  |  | 80,803                        |
| Greenfield             |                           |                                       |                                 | 53,961                       | 175,934                       |                                  |  | 229,895                       |
| Green Park             | 7,801                     |                                       |                                 | 103,198                      | 484,163                       |                                  |  | 595,162                       |
| Green Ridge            |                           |                                       |                                 | 18,735                       | 40,129                        |                                  |  | 58,864                        |
| Greentop               |                           |                                       |                                 | 17,396                       | 40,191                        |                                  |  | 57,587                        |
| Greenville             |                           |                                       |                                 | 20,112                       | 96,375                        |                                  |  | 116,487                       |
| Greenwood              |                           |                                       |                                 | 205,492                      | 472,915                       |                                  |  | 678,407                       |
| Guilford               |                           |                                       |                                 | 3,345                        | 0                             |                                  |  | 3,345                         |

See page 75 for an explanation of footnote references.

| City   | Cigarette<br>Tax<br>(a,h) | County<br>Private Car<br>Tax<br>(b,h) | Financial<br>Inst. Tax<br>(c,h) | Fuel Tax<br>and Fee<br>(d,h)                      | Local<br>Sales Tax<br>(e,h,i)                         | Local Option<br>Use Tax<br>(f,h) | Riverboat<br>Gaming<br>Taxes & Fees<br>(g,h) | Total<br>(Memorandum<br>Only)                         |
|--|---------------------------|---------------------------------------|---------------------------------|---|---|----------------------------------|--|---|
| (continued from prev   |                           | (0,11)                                | (0,11)                          | (4,11)  | (0,11,1)  | (-,)                             |  | 01119)  |
| Gunn City<br>Hale<br>Half Way<br>Hallsville<br>Halltown              | \$                        |                                       |                                 | 4,644<br>16,491<br>6,809<br>58,684<br>6,809       | 0<br>54,218<br>14,783<br>109,969<br>0                 |                                  |  | 4,644<br>70,709<br>21,592<br>168,653<br>6,809         |
| Hamilton<br>Hanley Hills<br>Hannibal<br>Hardin<br>Harris             | 6,251                     |                                       |                                 | 71,200<br>82,693<br>705,150<br>22,395<br>2,401    | 389,647<br>140,468<br>7,028,948<br>23,913<br>0        | 373,842                          |  | 460,847<br>229,412<br>8,107,940<br>46,308<br>2,401    |
| Harrisburg<br>Harrisonville<br>Hartsburg<br>Hartville<br>Harwood     |                           |                                       |                                 | 10,469<br>394,335<br>4,054<br>24,127<br>1,850     | 31,113<br>4,088,704<br>5,393<br>106,207<br>0          |                                  |  | 41,582<br>4,483,039<br>9,447<br>130,334<br>1,850      |
| Hawk Point<br>Hayti<br>Hayti Heights<br>Haywood City<br>Hazelwood    | 76,471                    |                                       |                                 | 26,331<br>115,675<br>24,638<br>8,108<br>1,011,637 | 56,173<br>897,896<br>12,359<br>0<br>7,012,739         | 1,324,502                        |  | 82,504<br>1,013,571<br>36,997<br>8,108<br>9,425,349   |
| Henrietta<br>Herculaneum<br>Hermann<br>Hermitage<br>Higbee           |                           |                                       |                                 | 14,523<br>136,496<br>95,681<br>18,380<br>22,356   | 19,417<br>1,421,398<br>1,022,977<br>209,064<br>36,842 | 12,282                           |  | 33,940<br>1,557,894<br>1,118,658<br>239,726<br>59,198 |
| Higginsville<br>High Hill<br>Highlandville<br>Hillsboro<br>Hillsdale | 4,397                     |                                       |                                 | 188,804<br>7,675<br>35,856<br>111,031<br>58,172   | 1,426,309<br>9,518<br>85,710<br>482,538<br>98,816     |                                  |  | 1,615,113<br>17,193<br>121,566<br>593,569<br>161,385  |

See page 75 for an explanation of footnote references.

| City  | Cigarette<br>Tax<br>(a,h) | County<br>Private Car<br>Tax<br>(b,h) | Financial<br>Inst. Tax<br>(c,h) | Fuel Tax<br>and Fee<br>(d,h)                    | Local<br>Sales Tax<br>(e,h,i)                  | Local Option<br>Use Tax<br>(f,h) | Riverboat<br>Gaming<br>Taxes & Fees<br>(g,h) | Total<br>(Memorandum<br>Only)                       |
|---|---------------------------|---------------------------------------|---------------------------------|---|--|----------------------------------|--|---|
| (continued from previo  |                           | (0,11)                                | (C,II)                          | (u,11)  | (e,11,1)                                       | (1,11)                           | (g,11)                                       | Onlyj   |
| Hoberg<br>Holcomb<br>Holden                                     | \$                        |                                       |                                 | 2,204<br>24,993                                 | 0<br>42,743                                    | 20.490                           |  | 2,204<br>67,736                                     |
| Holland<br>Holliday   |                           |                                       |                                 | 88,636<br>9,013<br>5,392                        | 410,168<br>0<br>0                              | 30,489                           |  | 529,293<br>9,013<br>5,392                           |
| Hollister<br>Holt<br>Holts Summit<br>Homestead<br>Homestown     |                           |                                       |                                 | 174,202<br>17,593<br>127,798<br>7,281<br>5,943  | 2,280,417<br>177,514<br>1,035,367<br>0<br>997  | 278,838                          |  | 2,454,619<br>195,107<br>1,442,003<br>7,281<br>6,940 |
| Hopkins<br>Hornersville<br>Houston<br>Houston Lake<br>Houstonia |                           |                                       |                                 | 20,939<br>26,095<br>81,905<br>9,249<br>8,659    | 27,253<br>22,559<br>1,174,251<br>0<br>0        |                                  |  | 48,192<br>48,654<br>1,256,156<br>9,249<br>8,659     |
| Howardville<br>Hughesville<br>Humansville<br>Hume<br>Humphreys  |                           |                                       |                                 | 15,074<br>7,203<br>41,248<br>13,224<br>4,644    | 4,890<br>0<br>96,944<br>29,659<br>0            | 379                              |  | 20,343<br>7,203<br>138,192<br>42,883<br>4,644       |
| Hunnewell<br>Huntleigh<br>Huntsdale<br>Huntsville<br>Hurdland   | 994                       |                                       |                                 | 7,242<br>13,146<br>1,220<br>61,557<br>6,415     | 6,543<br>0<br>216<br>111,846<br>0              | 9,332                            |  | 13,785<br>14,140<br>1,436<br>182,735<br>6,415       |
| Hurley<br>Iatan<br>Iberia<br>Independence<br>Indian Point       |                           |                                       |                                 | 7,006<br>1,771<br>28,968<br>4,598,277<br>20,781 | 6,107<br>0<br>232,200<br>43,244,994<br>338,947 |                                  |  | 13,113<br>1,771<br>261,168<br>47,843,271<br>359,728 |

See page 75 for an explanation of footnote references.

| $\begin{array}{c c c c c c c c c c c c c c c c c c c $   | Only)       |
|--|-------------|
| Innsbrook       \$       21,726       44,879         Ionia       3,463       0         Irondale       17,515       15,221         Iron Mtn. Lake       29,007       20,404         Ironton       57,464       457,824         Jackson       541,497       4,413,152         Jackson       5,943       0         Jameson       5,235       0         Jamesport       20,624       94,236         Jamestown       15,192       0         Jane       10,371         Jasper       36,643       124,117         Jefferson City       1,695,534       21,604,578         Jennings       43,771       579,045       1,628,854 |             |
| Ionia $3,463$ 0Irondale $17,515$ $15,221$ Iron Mtn. Lake $29,007$ $20,404$ Ironton $57,464$ $457,824$ Jackson $541,497$ $4,413,152$ Jacksonville $5,943$ 0Jameson $5,235$ 0Jameson $20,624$ $94,236$ Jamestown $15,192$ 0Jane $10,371$ Jasper $36,643$ $124,117$ Jefferson City $1,695,534$ $21,604,578$ Jennings $43,771$ $579,045$ $1,628,854$   |             |
| Irondale $17,515$ $15,221$ Iron Mtn. Lake $29,007$ $20,404$ Ironton $57,464$ $457,824$ Jackson $541,497$ $4,413,152$ Jacksonville $5,943$ $0$ Jameson $5,235$ $0$ Jamesport $20,624$ $94,236$ Janestown $15,192$ $0$ Jane $10,371$ Jasper $36,643$ $124,117$ Jefferson City $1,695,534$ $21,604,578$ Jennings $43,771$ $579,045$ $1,628,854$   | 66,605      |
| Iron Mtn. Lake $29,007$ $20,404$ Ironton $57,464$ $457,824$ Jackson $541,497$ $4,413,152$ Jacksonville $5,943$ 0Jameson $5,235$ 0Jamesport $20,624$ $94,236$ Jamestown $15,192$ 0Jane $10,371$ Jasper $36,643$ $124,117$ Jefferson City $1,695,534$ $21,604,578$ Jennings $43,771$ $579,045$ $1,628,854$   | 3,463       |
| Ironton       57,464       457,824         Jackson       541,497       4,413,152         Jacksonville       5,943       0         Jameson       5,235       0         Jamesport       20,624       94,236         Jamestown       15,192       0         Jane       10,371         Jasper       36,643       124,117         Jefferson City       1,695,534       21,604,578         Jennings       43,771       579,045       1,628,854   | 32,736      |
| Jackson541,4974,413,152Jacksonville5,9430Jameson5,2350Jamesport20,62494,236Jamestown15,1920Jane10,371Jasper36,643124,117Jefferson City1,695,53421,604,578Jennings43,771579,0451,628,854  | 49,411      |
| Jacksonville       5,943       0         Jameson       5,235       0         Jamesport       20,624       94,236         Jamestown       15,192       0         Jane       10,371         Jasper       36,643       124,117         Jefferson City       1,695,534       21,604,578         Jennings       43,771       579,045       1,628,854  | 515,288     |
| Jameson       5,235       0         Jamesport       20,624       94,236         Jamestown       15,192       0         Jane       10,371         Jasper       36,643       124,117         Jefferson City       1,695,534       21,604,578         Jennings       43,771       579,045       1,628,854   | 4,954,649   |
| Jamesport       20,624       94,236         Jamestown       15,192       0         Jane       10,371         Jasper       36,643       124,117         Jefferson City       1,695,534       21,604,578         Jennings       43,771       579,045       1,628,854   | 5,943       |
| Jamestown     15,192     0       Jane     10,371       Jasper     36,643     124,117       Jefferson City     1,695,534     21,604,578       Jennings     43,771     579,045     1,628,854   | 5,235       |
| Jane10,371Jasper36,643124,117Jefferson City1,695,53421,604,578Jennings43,771579,0451,628,854   | 114,860     |
| Jasper36,643124,117Jefferson City1,695,53421,604,578Jennings43,771579,0451,628,854   | 15,192      |
| Jefferson City1,695,53421,604,578Jennings43,771579,0451,628,854  | 10,371      |
| Jennings 43,771 579,045 1,628,854  | 160,760     |
|  | 23,300,112  |
|  | 2,251,670   |
| Jeneo opringo  | 8,974       |
| Jonesburg 30,227 118,483   | 148,710     |
| Joplin 1,998,359 36,702,082  | 38,700,441  |
| Josephville 14,799 18,226  | 33,025      |
| Junction City 12,870 0   | 12,870      |
| Kahoka 81,787 275,669  | 357,456     |
| Kansas City 18,096,621 234,252,898 38,664,202 13,403,094   | 304,416,815 |
| Kearney 329,865 2,727,845  | 3,057,710   |
| Kelso 23,064 139,054   | 162,118     |
| Kennett 430,269 4,175,884  | 4,606,153   |
| Keytesville 18,538 33,471  | 52,009      |
| Kidder 12,713 8,539  | 21,252      |
| Kimberling City 94,461 720,392 45,449  | 860,302     |
| Kimmswick 6,179 79,619   | 85,798      |
| King City 39,870 193,038   | 232,908     |
| Kingdom City 5,038 606,856   | 611,894     |

See page 75 for an explanation of footnote references.

| City                      | Cigarette<br>Tax<br>(a,h) | County<br>Private Car<br>Tax<br>(b b) | Financial<br>Inst. Tax | Fuel Tax<br>and Fee | Local<br>Sales Tax | Local Option<br>Use Tax | Riverboat<br>Gaming<br>Taxes & Fees | Total<br>(Memorandum<br>Only) |
|---------------------------|---------------------------|---------------------------------------|------------------------|---------------------|--------------------|-------------------------|-------------------------------------|-------------------------------|
| (continued from previou   |                           | (b,h)                                 | (c,h)                  | (d,h)               | (e,h,i)            | (f,h)                   | (g,h)                               | Unly)                         |
|                           | 1 0 /                     |                                       |                        |                     | 0                  |                         |                                     | 10 (07                        |
| Kingston                  | \$                        |                                       |                        | 13,697              | 0                  |                         |                                     | 13,697                        |
| Kingsville                | 887                       |                                       |                        | 10,587              | 0                  |                         |                                     | 10,587                        |
| Kinloch<br>Kinloch        | 887                       |                                       |                        | 11,729<br>8,147     | 21,887             |                         |                                     | 34,503                        |
| Kirbyville<br>Kirlsonille |                           |                                       |                        |                     | 19,109             | 452 400                 |                                     | 27,256                        |
| Kirksville                |                           |                                       |                        | 688,974             | 6,061,601          | 453,422                 |                                     | 7,203,997                     |
| Kirkwood                  | 81,936                    |                                       |                        | 1,083,939           | 5,430,187          | 347,765                 |                                     | 6,943,827                     |
| Knob Noster               |                           |                                       |                        | 106,623             | 402,163            | 37,866                  |                                     | 546,652                       |
| Knox City                 |                           |                                       |                        | 8,501               | 0                  |                         |                                     | 8,501                         |
| Koshkonong                |                           |                                       |                        | 8,344               | 26,354             |                         |                                     | 34,698                        |
| La Belle                  |                           |                                       |                        | 25,977              | 41,841             |                         |                                     | 67,818                        |
| Laclede                   |                           |                                       |                        | 13,579              | 9,638              |                         |                                     | 23,217                        |
| Laddonia                  |                           |                                       |                        | 20,191              | 106,929            |                         |                                     | 127,120                       |
| Ladue                     | 25,351                    |                                       |                        | 335,375             | 1,899,619          |                         |                                     | 2,260,345                     |
| La Grange                 | ,                         |                                       |                        | 36,643              | 48,785             |                         | 1,721,454                           | 1,806,882                     |
| Lake Annette              |                           |                                       |                        | 3,936               | 0                  |                         | , ,                                 | 3,936                         |
| Lake Lafayette            |                           |                                       |                        | 12,870              | 0                  |                         |                                     | 12,870                        |
| Lake Lotawana             |                           |                                       |                        | 76,316              | 301,611            |                         |                                     | 377,927                       |
| Lake Mykee                |                           |                                       |                        | 13,775              | 0                  |                         |                                     | 13,775                        |
| Lake Ozark                |                           |                                       |                        | 62,423              | 2,962,708          |                         |                                     | 3,025,131                     |
| Lake St. Louis            |                           |                                       |                        | 572,472             | 6,587,036          |                         |                                     | 7,159,508                     |
| Lakeshire                 | 4,260                     |                                       |                        | 56,362              | 95,740             |                         |                                     | 156,362                       |
| Lake Tapawingo            | ,                         |                                       |                        | 28,732              | 0                  |                         |                                     | 28,732                        |
| Lake Tekakwitha           |                           |                                       |                        | 9,997               |                    |                         |                                     | 9,997                         |
| Lake Waukomis             |                           |                                       |                        | 34,242              | 0                  |                         |                                     | 34,242                        |
| Lake Winnebago            |                           |                                       |                        | 44,515              | 30,838             |                         |                                     | 75,353                        |
| Lamar                     |                           |                                       |                        | 178,374             | 1,469,486          |                         |                                     | 1,647,860                     |
| Lamar Heights             |                           |                                       |                        | 7,006               | 44,273             |                         |                                     | 51,279                        |
| La Monte                  |                           |                                       |                        | 44,869              | 93,771             |                         |                                     | 138,640                       |
| Lanagan                   |                           |                                       |                        | 16,491              | 18,434             |                         |                                     | 34,925                        |
| Lancaster                 |                           |                                       |                        | 28,653              | 77,423             |                         |                                     | 106,076                       |

See page 75 for an explanation of footnote references.

| City                        | Cigarette<br>Tax<br>(a,h) | County<br>Private Car<br>Tax<br>(b,h) | Financial<br>Inst. Tax<br>(c,h) | Fuel Tax<br>and Fee<br>(d,h) | Local<br>Sales Tax<br>(e,h,i) | Local Option<br>Use Tax<br>(f,h) | Riverboat<br>Gaming<br>Taxes & Fees<br>(g,h) | Total<br>(Memorandum<br>Only) |
|-----------------------------|---------------------------|---------------------------------------|---------------------------------|------------------------------|-------------------------------|----------------------------------|--|-------------------------------|
| (continued from previous pa |                           | (0,11)                                | (C,II)                          | (0,11)                       | (0,11,1)                      | (1,11)                           | (8,11)                                       | Olliy)                        |
|                             |                           |                                       |                                 | 53,764                       | 165,005                       |                                  |  | 218,769                       |
| La Plata \$<br>Laredo       |                           |                                       |                                 | 7,793                        | 105,005                       |                                  |  | 7,793                         |
| La Russell                  |                           |                                       |                                 | 4,487                        | 0                             |                                  |  | 4,487                         |
| Lathrop                     |                           |                                       |                                 | 82,102                       | 228,639                       |                                  |  | 310,741                       |
| Laurie                      |                           |                                       |                                 | 37,194                       | 774,464                       |                                  |  | 811,658                       |
| Laune                       |                           |                                       |                                 | 57,174                       | 777,707                       |                                  |  | 011,050                       |
| Lawson                      |                           |                                       |                                 | 97,334                       | 377,991                       |                                  |  | 475,325                       |
| Leadington                  |                           |                                       |                                 | 16,609                       | 454,963                       | 46,639                           |  | 518,211                       |
| Leadwood                    |                           |                                       |                                 | 50,458                       | 58,538                        |                                  |  | 108,996                       |
| Leasburg                    |                           |                                       |                                 | 13,303                       | 0                             |                                  |  | 13,303                        |
| Leawood                     |                           |                                       |                                 | 26,843                       | 23,854                        |                                  |  | 50,697                        |
| Lebanon                     |                           |                                       |                                 | 569,678                      | 7,144,879                     |                                  |  | 7,714,557                     |
| Lee's Summit                |                           |                                       |                                 | 3,595,969                    | 34,886,912                    |                                  |  | 38,482,881                    |
| Leeton                      |                           |                                       |                                 | 22,277                       | 49,274                        |                                  |  | 71,551                        |
| Leonard                     |                           |                                       |                                 | 2,401                        | 0                             |                                  |  | 2,401                         |
| Leslie                      |                           |                                       |                                 | 6,730                        | 0                             |                                  |  | 6,730                         |
| Levasy                      |                           |                                       |                                 | 3,267                        | 3,144                         |                                  |  | 6,411                         |
| Lewis & Clark Village       |                           |                                       |                                 | 5,195                        | 0                             |                                  |  | 5,195                         |
| Lewistown                   |                           |                                       |                                 | 21,017                       | 67,333                        |                                  |  | 88,350                        |
| Lexington                   |                           |                                       |                                 | 186,009                      | 920,148                       |                                  |  | 1,106,157                     |
| Liberal                     |                           |                                       |                                 | 29,873                       | 44,163                        |                                  |  | 74,036                        |
| Liberty                     |                           |                                       |                                 | 1,147,267                    | 13,008,532                    |                                  |  | 14,155,799                    |
| Licking                     |                           |                                       |                                 | 122,957                      | 556,722                       |                                  |  | 679,679                       |
| Lilbourn                    |                           |                                       |                                 | 46,837                       | 64,425                        | 2,689                            |  | 113,951                       |
| Lincoln                     |                           |                                       |                                 | 46,837                       | 155,048                       | 20,625                           |  | 222,510                       |
| Linn                        |                           |                                       |                                 | 57,424                       | 237,408                       | ~                                |  | 294,832                       |
| Linn Creek                  |                           |                                       |                                 | 9,603                        | 285,939                       | 44,198                           |  | 339,740                       |
| Linneus                     |                           |                                       |                                 | 10,942                       | 0                             |                                  |  | 10,942                        |
| Livonia                     |                           |                                       |                                 | 2,913                        | 0                             |                                  |  | 2,913                         |
| Loch Lloyd Village          |                           |                                       |                                 | 23,615                       | 0                             |                                  |  | 23,615                        |
| Lock Springs                |                           |                                       |                                 | 2,243                        | 0                             |                                  |  | 2,243                         |

See page 75 for an explanation of footnote references.

| City         (a,h)         (b,h)         (c,h)         (d,h)         (e,h,i)         (f,h)         (g,h)           (continued from previous page)         36,840         84,597         7,991         10000         10000         10000         10000         10000         10000         10000         10000         10000         10000         10000         10000         100000         100000         100000 | Total<br>(Memorandum |
|--|----------------------|
| Lockwood       \$       36,840       84,597       7,991         Lohman       6,415       0         Loma Linda       28,535       28,977         Lone Jack       41,327       215,503         Longtown       4,015       0         Louisburg       4,802       0         Louisiana       132,403       619,794       103,269         Lowry City       25,189       140,810       11,834         Lucerne       3,345       0       11,834         Ludlow       5,392       0       0         Lupus       1,299       0       0         Luray       3,896       0       0         MacKenzie       399       5,274       0         Macks Creek       14       14       14  | Only)                |
| Lohman       6,415       0         Loma Linda       28,535       28,977         Lone Jack       41,327       215,503         Longtown       4,015       0         Louisburg       4,802       0         Louisiana       132,403       619,794       103,269         Lowry City       25,189       140,810       11,834         Lucerne       3,345       0       1         Ludlow       5,392       0       0         Luray       3,896       0       1         Macke Creek       399       5,274       0  |                      |
| Loma Linda       28,535       28,977         Lone Jack       41,327       215,503         Longtown       4,015       0         Louisburg       4,802       0         Louisiana       132,403       619,794       103,269         Lowry City       25,189       140,810       11,834         Lucerne       3,345       0         Ludlow       5,392       0         Luray       3,896       0         MacKenzie       399       5,274       0         Macks Creek       14       14   | 129,428              |
| Lone Jack       41,327       215,503         Longtown       4,015       0         Louisburg       4,802       0         Louisiana       132,403       619,794       103,269         Lowry City       25,189       140,810       11,834         Lucerne       3,345       0         Ludlow       5,392       0         Luray       3,896       0         MacKenzie       399       5,274       0         Macks Creek       14       14  | 6,415                |
| Longtown       4,015       0         Louisburg       4,802       0         Louisiana       132,403       619,794       103,269         Lowry City       25,189       140,810       11,834         Lucerne       3,345       0         Ludlow       5,392       0         Luray       3,896       0         MacKenzie       399       5,274       0         Macks Creek       14       14   | 57,512               |
| Louisburg       4,802       0         Louisiana       132,403       619,794       103,269         Lowry City       25,189       140,810       11,834         Lucerne       3,345       0         Ludlow       5,392       0         Lupus       1,299       0         Luray       3,896       0         MacKenzie       399       5,274       0         Macks Creek       14       14  | 256,830              |
| Louisiana       132,403       619,794       103,269         Lowry City       25,189       140,810       11,834         Lucerne       3,345       0         Ludlow       5,392       0         Lupus       1,299       0         Luray       3,896       0         MacKenzie       399       5,274       0         Macks Creek       14       14  | 4,015                |
| Lowry City       25,189       140,810       11,834         Lucerne       3,345       0         Ludlow       5,392       0         Lupus       1,299       0         Luray       3,896       0         MacKenzie       399       5,274       0         Macks Creek       14       14  | 4,802                |
| Lucerne       3,345       0         Ludlow       5,392       0         Lupus       1,299       0         Luray       3,896       0         MacKenzie       399       5,274       0         Macks Creek       14       14   | 855,466              |
| Ludlow     5,392     0       Lupus     1,299     0       Luray     3,896     0       MacKenzie     399     5,274     0       Macks Creek     14  | 177,833              |
| Lupus       1,299       0         Luray       3,896       0         MacKenzie       399       5,274       0         Macks Creek       14   | 3,345                |
| Luray     3,896     0       MacKenzie     399     5,274     0       Macks Creek     14   | 5,392                |
| MacKenzie3995,2740Macks Creek14  | 1,299                |
| Macks Creek 14   | 3,896                |
|  | 5,673                |
| Macon 215 221 1 452 457  | 14                   |
| Macon 215,551 1,452,457  | 1,667,788            |
| Madison 21,805 30,112  | 51,917               |
| Maitland 13,500 17,224   | 30,724               |
| Malden 168,258 1,091,167   | 1,259,425            |
| Malta Bend 9,840 19,602  | 29,442               |
| Manchester 53,833 712,156 4,068,857  | 4,834,846            |
| Mansfield 51,009 224,454   | 275,463              |
| Maplewood 66,599 316,680 4,032,832 57,933  | 4,474,044            |
| Marble Hill 58,133 549,505   | 607,638              |
| Marceline 87,888 328,229   | 416,117              |
| Marionville 87,573 441,241   | 528,814              |
| Marlborough 10,036 85,763 231,174  | 326,973              |
| Marquand 7,990 25,328  | 33,318               |
| Marshall 514,221 2,628,072 148,621   | 3,290,914            |
| Marshfield 261,066 2,756,258   | 3,017,324            |
| Marston 19,797 187,361 31,502  | 238,660              |

See page 75 for an explanation of footnote references.

| City  | Cigarette<br>Tax<br>(a,h) | County<br>Private Car<br>Tax<br>(b,h) | Financial<br>Inst. Tax<br>(c,h) | Fuel Tax<br>and Fee<br>(d,h)                 | Local<br>Sales Tax<br>(e,h,i)           | Local Option<br>Use Tax<br>(f,h) | Riverboat<br>Gaming<br>Taxes & Fees<br>(g,h) | Total<br>(Memorandum<br>Only)                     |
|---|---------------------------|---------------------------------------|---------------------------------|--|---|----------------------------------|--|---|
| (continued from previo                                |                           | (0,11)                                | (C,II)                          | (0,11)                                       | (C,11,1)                                | (1,11)                           | (8,11)                                       | Omyj  |
| Marthasville<br>Martinsburg<br>Maryland Hgts.         | \$ 81,734                 |                                       |                                 | 44,711<br>11,965<br>1,081,262                | 179,577<br>39,679<br>4,559,474          | 20,411                           | 10,201,923                                   | 244,699<br>51,644<br>15,924,393                   |
| Maryville<br>Matthews                                 | - ,                       |                                       |                                 | 471,202<br>24,717                            | 4,401,145<br>540,666                    |                                  | - <b>y</b> - <b>y</b>                        | 4,872,347<br>565,383                              |
| Maysville<br>Mayview<br>McBaine                       |                           |                                       |                                 | 43,846<br>8,344<br>394                       | 148,476<br>737<br>0                     |                                  |  | 192,322<br>9,081<br>394                           |
| McCord Bend<br>McFall                                 |                           |                                       |                                 | 11,690<br>3,660                              | 0<br>0                                  |                                  |  | 11,690<br>3,660                                   |
| McKittrick<br>Meadville                               |                           |                                       |                                 | 2,401<br>18,184                              | 0<br>0<br>246 290                       | 22 (05                           |  | 2,401<br>18,184                                   |
| Memphis<br>Mendon<br>Mercer                           |                           |                                       |                                 | 71,711<br>6,730<br>12,516                    | 346,389<br>0<br>24,303                  | 23,685                           |  | 441,785<br>6,730<br>36,819                        |
| Merriam Woods<br>Merwin<br>Meta                       |                           |                                       |                                 | 69,311<br>2,283<br>9,013                     | 47,944<br>0<br>30,062                   |                                  |  | 117,255<br>2,283<br>39,075                        |
| Metz<br>Mexico  |                           |                                       |                                 | 1,928<br>454,317                             | 0<br>3,448,004                          |                                  |  | 1,928<br>3,902,321                                |
| Miami<br>Middletown<br>Milan<br>Milford<br>Millard    |                           |                                       |                                 | 6,888<br>6,573<br>77,143<br>1,023<br>3,503   | 0<br>18,816<br>233,489<br>0<br>0        |                                  |  | 6,888<br>25,389<br>310,632<br>1,023<br>3,503      |
| Miller<br>Mill Spring<br>Milo<br>Mindenmines<br>Miner |                           |                                       |                                 | 27,512<br>7,439<br>3,542<br>14,366<br>38,729 | 152,058<br>3,534<br>0<br>0<br>1,134,140 | 30,995                           |  | 179,570<br>10,973<br>3,542<br>14,366<br>1,203,864 |

See page 75 for an explanation of footnote references.

| City                    | Cigarette<br>Tax<br>(a,h) | County<br>Private Car<br>Tax<br>(b b) | Financial<br>Inst. Tax | Fuel Tax<br>and Fee | Local<br>Sales Tax | Local Option<br>Use Tax | Riverboat<br>Gaming<br>Taxes & Fees | Total<br>(Memorandum<br>Only) |
|-------------------------|---------------------------|---------------------------------------|------------------------|---------------------|--------------------|-------------------------|-------------------------------------|-------------------------------|
| (continued from previou |                           | (b,h)                                 | (c,h)                  | (d,h)               | (e,h,i)            | (f,h)                   | (g,h)                               | Only)                         |
| Mineral Point           | \$                        |                                       |                        | 13,815              | 0                  |                         |                                     | 13,815                        |
| Miramiquoa Park         | ψ                         |                                       |                        | 4,723               | 0                  |                         |                                     | 4,723                         |
| Missouri City           |                           |                                       |                        | 10,509              | 0                  |                         |                                     | 10,509                        |
| Moberly                 |                           |                                       |                        | 549,998             | 5,783,946          | 702,927                 |                                     | 7,036,871                     |
| Mokane                  |                           |                                       |                        | 7,281               | 11,661             | ,,                      |                                     | 18,942                        |
|                         |                           |                                       |                        |                     |                    |                         |                                     |                               |
| Moline Acres            | 7,847                     |                                       |                        | 96,114              | 191,524            |                         |                                     | 295,485                       |
| Monett                  |                           |                                       |                        | 349,230             | 3,481,373          |                         |                                     | 3,830,603                     |
| Monroe City             |                           |                                       |                        | 99,617              | 709,156            | 75,697                  |                                     | 884,470                       |
| Montgomery City         |                           |                                       |                        | 111,543             | 485,030            |                         |                                     | 596,573                       |
| Monticello              |                           |                                       |                        | 3,857               | 0                  |                         |                                     | 3,857                         |
| Montrose                |                           |                                       |                        | 15,114              | 58,440             |                         |                                     | 73,554                        |
| Mooresville             |                           |                                       |                        | 3,582               | 0                  |                         |                                     | 3,582                         |
| Morehouse               |                           |                                       |                        | 38,296              | 34,878             |                         |                                     | 73,174                        |
| Morley                  |                           |                                       |                        | 27,433              | 22,304             |                         |                                     | 49,737                        |
| Morrison                |                           |                                       |                        | 5,471               | 6,041              |                         |                                     | 11,512                        |
| Morrisville             |                           |                                       |                        | 15,271              | 18,040             |                         |                                     | 33,311                        |
| Mosby                   |                           |                                       |                        | 7,478               | 72,980             |                         |                                     | 80,458                        |
| Moscow Mills            |                           |                                       |                        | 98,751              | 491,263            |                         |                                     | 590,014                       |
| Mound City              |                           |                                       |                        | 45,617              | 249,580            |                         |                                     | 295,197                       |
| Mountain Grove          |                           |                                       |                        | 188,489             | 2,000,811          |                         |                                     | 2,189,300                     |
| Mountain View           |                           |                                       |                        | 107,016             | 1,089,551          |                         |                                     | 1,196,567                     |
| Moundville              |                           |                                       |                        | 4,880               | 0                  |                         |                                     | 4,880                         |
| Mount Leonard           |                           |                                       |                        | 3,424               | 0                  |                         |                                     | 3,424                         |
| Mount Moriah            |                           |                                       |                        | 3,424               | 0                  |                         |                                     | 3,424                         |
| Mount Vernon            |                           |                                       |                        | 180,066             | 1,614,123          |                         |                                     | 1,794,189                     |
| Napoleon                |                           |                                       |                        | 8,738               | 0                  |                         |                                     | 8,738                         |
| Naylor                  |                           |                                       |                        | 24,875              | 39,876             | 3,120                   |                                     | 67,871                        |
| Neck City               |                           |                                       |                        | 7,321               | 39,070<br>0        | 5,120                   |                                     | 7,321                         |
| Neelyville              |                           |                                       |                        | 19,010              | 19,245             |                         |                                     | 38,255                        |
| Nelson                  |                           |                                       |                        | 7,557               | 19,245             |                         |                                     | 7,557                         |
| 10015011                |                           |                                       |                        | 7,007               | 0                  |                         |                                     | 7,007                         |

See page 75 for an explanation of footnote references.

|                                | Cigarette<br>Tax | County<br>Private Car<br>Tax | Financial<br>Inst. Tax | Fuel Tax<br>and Fee | Local<br>Sales Tax | Local Option<br>Use Tax | Riverboat<br>Gaming<br>Taxes & Fees | Total<br>(Memorandum |
|--------------------------------|------------------|------------------------------|------------------------|---------------------|--------------------|-------------------------|-------------------------------------|----------------------|
| City<br>(continued from previo | (a,h)            | (b,h)                        | (c,h)                  | (d,h)               | (e,h,i)            | (f,h)                   | (g,h)                               | Only)                |
| (continued from previo         | ius page)        |                              |                        |                     |                    |                         |                                     |                      |
| Neosho                         | \$               |                              |                        | 465,810             | 6,238,145          |                         |                                     | 6,703,955            |
| Nevada                         |                  |                              |                        | 330,062             | 4,110,763          |                         |                                     | 4,440,825            |
| Newark                         |                  |                              |                        | 3,700               | 0                  |                         |                                     | 3,700                |
| New Bloomfield                 |                  |                              |                        | 26,331              | 51,446             |                         |                                     | 77,777               |
| Newburg                        |                  |                              |                        | 18,499              | 20,642             |                         |                                     | 39,141               |
| New Cambria                    |                  |                              |                        | 7,675               | 7,931              | 3,029                   |                                     | 18,635               |
| New Florence                   |                  |                              |                        | 30,267              | 193,666            |                         |                                     | 223,933              |
| New Franklin                   |                  |                              |                        | 42,862              | 108,648            |                         |                                     | 151,510              |
| New Hampton                    |                  |                              |                        | 11,453              | 0                  |                         |                                     | 11,453               |
| New Haven                      |                  |                              |                        | 82,220              | 569,705            |                         |                                     | 651,925              |
| New London                     |                  |                              |                        | 38,335              | 174,957            |                         |                                     | 213,292              |
| New Madrid                     |                  |                              |                        | 122,642             | 595,844            | 111,454                 |                                     | 829,940              |
| New Melle                      |                  |                              |                        | 18,695              | 138,464            | 6,683                   |                                     | 163,842              |
| Newtonia                       |                  |                              |                        | 7,832               | 0                  |                         |                                     | 7,832                |
| Newtown                        |                  |                              |                        | 7,203               | 0                  |                         |                                     | 7,203                |
| Niangua                        |                  |                              |                        | 15,940              | 24,061             |                         |                                     | 40,001               |
| Nixa                           |                  |                              |                        | 748,681             | 3,843,341          |                         |                                     | 4,592,022            |
| Noel                           |                  |                              |                        | 72,105              | 445,587            |                         |                                     | 517,692              |
| Norborne                       |                  |                              |                        | 27,866              | 49,522             |                         |                                     | 77,388               |
| Normandy                       | 38,197           |                              |                        | 197,108             | 247,045            | 63,239                  |                                     | 545,589              |
| North Kansas City              |                  |                              |                        | 166,758             | 5,142,482          |                         | 7,304,166                           | 12,613,406           |
| North Lilbourn                 |                  |                              |                        | 1,928               | 0                  |                         |                                     | 1,928                |
| Northmoor                      |                  |                              |                        | 12,792              | 105,163            |                         |                                     | 117,955              |
| Northwoods                     | 12,576           |                              |                        | 166,369             | 391,703            |                         |                                     | 570,648              |
| Norwood                        |                  |                              |                        | 26,173              | 55,094             |                         |                                     | 81,267               |
| Norwood Court                  | 2,853            |                              |                        | 37,745              | 64,117             |                         |                                     | 104,715              |
| Novelty                        |                  |                              |                        | 5,471               | 0                  |                         |                                     | 5,471                |
| Novinger                       |                  |                              |                        | 17,948              | 19,056             |                         |                                     | 37,004               |
| Oak Grove                      |                  |                              |                        | 306,801             | 2,216,456          |                         |                                     | 2,523,257            |
| Oak Grove Village              |                  |                              |                        | 20,034              | 336,661            |                         |                                     | 356,695              |

See page 75 for an explanation of footnote references.

| City                   | Cigarette<br>Tax<br>(a,h) | County<br>Private Car<br>Tax<br>(b,h) | Financial<br>Inst. Tax<br>(c,h) | Fuel Tax<br>and Fee<br>(d,h) | Local<br>Sales Tax<br>(e,h,i) | Local Option<br>Use Tax<br>(f,h) | Riverboat<br>Gaming<br>Taxes & Fees<br>(g,h) | Total<br>(Memorandum<br>Only) |
|------------------------|---------------------------|---------------------------------------|---------------------------------|------------------------------|-------------------------------|----------------------------------|--|-------------------------------|
| (continued from previo |                           | (~,-)                                 | (-,)                            | (-,)                         | (-,-,-)                       | (-))                             | (8)/   | 01297                         |
| Oakland                | \$ 4,109                  |                                       |                                 | 54,354                       | 142,338                       |                                  |  | 200,801                       |
| Oak Ridge              |                           |                                       |                                 | 9,564                        | 0                             |                                  |  | 9,564                         |
| Oaks                   |                           |                                       |                                 | 5,077                        | 7,630                         |                                  |  | 12,707                        |
| Oakview                |                           |                                       |                                 | 14,759                       | 183,062                       | 17,146                           |  | 214,967                       |
| Oakwood                |                           |                                       |                                 | 7,281                        | 0                             |                                  |  | 7,281                         |
| Oakwood Park           |                           |                                       |                                 | 7,399                        | 0                             |                                  |  | 7,399                         |
| Odessa                 |                           |                                       |                                 | 208,601                      | 1,262,280                     |                                  |  | 1,470,881                     |
| O'Fallon               |                           |                                       |                                 | 3,122,287                    | 24,202,625                    |                                  |  | 27,324,912                    |
| Old Appleton           |                           |                                       |                                 | 3,345                        | 0                             |                                  |  | 3,345                         |
| Old Monroe             |                           |                                       |                                 | 10,430                       | 51,926                        |                                  |  | 62,356                        |
| Olean                  |                           |                                       |                                 | 5,038                        | 0                             |                                  |  | 5,038                         |
| Olivette               | 23,351                    |                                       |                                 | 304,518                      | 1,345,457                     | 271,578                          |  | 1,944,904                     |
| Olympian Village       |                           |                                       |                                 | 30,464                       | 0                             |                                  |  | 30,464                        |
| Oran                   |                           |                                       |                                 | 50,930                       | 117,475                       |                                  |  | 168,405                       |
| Oregon                 |                           |                                       |                                 | 33,730                       | 0                             |                                  |  | 33,730                        |
| Oronogo                |                           |                                       |                                 | 93,713                       | 213,468                       |                                  |  | 307,181                       |
| Orrick                 |                           |                                       |                                 | 32,943                       | 65,122                        |                                  |  | 98,065                        |
| Osage Beach            |                           |                                       |                                 | 171,250                      | 9,363,901                     |                                  |  | 9,535,151                     |
| Osborn                 |                           |                                       |                                 | 16,649                       | 0                             |                                  |  | 16,649                        |
| Osceola                |                           |                                       |                                 | 37,273                       | 167,510                       |                                  |  | 204,783                       |
| Osgood                 |                           |                                       |                                 | 1,889                        | 0                             |                                  |  | 1,889                         |
| Otterville             |                           |                                       |                                 | 17,869                       | 23,006                        |                                  |  | 40,875                        |
| Overland               | 62,016                    |                                       |                                 | 632,179                      | 1,028,297                     |                                  |  | 1,722,492                     |
| Owensville             |                           |                                       |                                 | 105,324                      | 1,644,092                     |                                  |  | 1,749,416                     |
| Ozark                  |                           |                                       |                                 | 701,372                      | 6,091,695                     |                                  |  | 6,793,067                     |
| Pacific                | 20,832                    |                                       |                                 | 275,590                      | 1,293,369                     |                                  |  | 1,589,791                     |
| Pagedale               | 9,830                     |                                       |                                 | 130,041                      | 338,516                       |                                  |  | 478,387                       |
| Palmyra                |                           |                                       |                                 | 141,494                      | 848,314                       | 141,427                          |  | 1,131,235                     |
| Paris                  |                           |                                       |                                 | 48,018                       | 261,609                       |                                  |  | 309,627                       |
| Park Hills             |                           |                                       |                                 | 344,743                      | 2,261,824                     |                                  |  | 2,606,567                     |

See page 75 for an explanation of footnote references.

| Continued from previous page)         Continued from previous page         Continued from previous page <thcontinued from="" page<="" previous="" th="">         Continued from previ</thcontinued> | City           | Cigarette<br>Tax<br>(a,h) | County<br>Private Car<br>Tax<br>(b,h) | Financial<br>Inst. Tax<br>(c,h) | Fuel Tax<br>and Fee<br>(d,h) | Local<br>Sales Tax<br>(e,h,i) | Local Option<br>Use Tax<br>(f,h) | Riverboat<br>Gaming<br>Taxes & Fees<br>(g,h) | Total<br>(Memorandum<br>Only) |
|---|----------------|---------------------------|---------------------------------------|---------------------------------|------------------------------|-------------------------------|----------------------------------|--|-------------------------------|
| Parkvälle       218,598 $1,703,773$ 1,92         Parkway       17,278       56,044       17         Parma       28,063       41,709       2,989       16         Parnell       7,517       0       17       10       17         Pasadena Park       1,398       18,499       31,423       16       16         Passola       4,251       0       16       <   |                |                           | (0,11)                                | (0,11)                          | (0,11)                       | (0,11,1)                      | (1,11)                           | (8,11)                                       | Omyj                          |
| Parkvälle       218,598 $1,703,773$ 1,92         Parkway       17,278       56,044       17         Parma       28,063       41,709       2,989       16         Parnell       7,517       0       17       10       17         Pasadena Park       1,398       18,499       31,423       16       16         Passola       4,251       0       16       <   | Parkdale       | \$                        |                                       |                                 | 6 691                        | 0                             |                                  |  | 6,691                         |
| $\begin{array}{c c c c c c c c c c c c c c c c c c c $  |                | T                         |                                       |                                 |                              |                               |                                  |  | 1,922,371                     |
| Parma $28,063$ $41,769$ $2,989$ Parnell $7,517$ $0$ Pasadena Hills $2,767$ $36,604$ $62,178$ $11,744$ $1$ Pasadena Park $1,398$ $18,499$ $31,423$ $36,604$ $62,178$ $11,744$ $1$ Passoia $4,251$ $0$ $7,517$ $0$ $7,517$ $100$ Passoia $4,251$ $0$ $7,517$ $0$ $7,930$ $4,084$ $31,697$ $20,039$ $4,084$ $31,697$ $20,039$ $4,084$ $31,697$ $20,039$ $4,084$ $31,697$ $20,039$ $4,084$ $31,697$ $30,31$ $0$ $91,68,950$ $104,970$ $1,3,697$ $30,277$ $32,32,753$ $32,90,229$ $306,582$ $3,92$ $32,32,755$ $3,290,229$ $306,582$ $3,92$ $39,92$ <td></td> <td></td> <td></td> <td></td> <td></td> <td></td> <td></td> <td></td> <td>73,322</td>  |                |                           |                                       |                                 |                              |                               |                                  |  | 73,322                        |
| Parnell $7,517$ $0$ Pasadena Hills $2,767$ $36,604$ $62,178$ $11,744$ $1$ Pasadena Park $1,398$ $18,499$ $31,423$ $1$ Pascola $4,251$ $0$ $1$ $1$ Passola $4,251$ $0$ $1$ $1$ Passaic $13,307$ $20,039$ $4,084$ $2$ Paynesville $3,031$ $0$ $104,970$ $1,33$ Perculiar $181,365$ $1,068,950$ $104,970$ $1,33$ Penermon $2,519$ $0$ $104,970$ $1,33$ Percy $27,276$ $132,887$ $11,74$ $10,990$ $13,990$ Percy $27,276$ $132,887$ $11,990$ $11,590$ $105,990$ $104,970$ $10,990$ $11,590$ $11,590$ $11,590$ $11,590$ $11,590$ $11,590$ $11,290$ $11,290$ $11,290$ $11,290$ $11,290$ $11,290$ $11,290$ $11,290$ $11,290$ $11,290$ $11,290$ $11,290$ $11,290$ $11,290$ $11,290$ <td>2</td> <td></td> <td></td> <td></td> <td></td> <td></td> <td>2,989</td> <td></td> <td>72,821</td>   | 2              |                           |                                       |                                 |                              |                               | 2,989                            |  | 72,821                        |
| Pasadena Park1,398 $18,499$ $31,423$ Pascola $4,251$ 0Passaic $1,338$ 0Pattonsburg $13,697$ $20,039$ $4,084$ Paynesville $3,031$ 0Peculiar $181,365$ $1,068,950$ $104,970$ $1,33$ Penrron $2,519$ 0Perry $27,276$ $132,887$ 16Perry $27,276$ $132,887$ 16Pickering $6,297$ 015Pickering $6,297$ 012Pierpont Village $27,741$ 17Piot Grove $30,227$ $67,199$ $11,470$ 14Pilot Grove $30,227$ $67,199$ $11,470$ 14Pilot Knob $29,362$ $157,836$ 11  |                |                           |                                       |                                 |                              |                               |                                  |  | 7,517                         |
| Pascola       4,251       0         Passaic       1,338       0         Pattonsburg       13,697       20,039       4,084       2         Paynesville       3,031       0       9       13,555       104,970       1,33         Peculiar       181,365       1,068,950       104,970       1,33         Penermon       2,519       0       10         Perry       27,276       132,887       10         Perryville       323,725       3,290,229       306,582       3,92         Pevely       215,843       1,301,119       1,5         Phillipsburg       7,950       20,526       22         Pickering       6,297       0       22         Pierce City       50,851       226,998       22         Pierpont Vilage       2,741       2       2         Pietor Krove       30,227       67,199       11,470       11         Pilot Knob       29,362       157,836       11  | Pasadena Hills | 2,767                     |                                       |                                 | 36,604                       | 62,178                        | 11,744                           |  | 113,293                       |
| Passic $1,338$ 0Pattonsburg $13,697$ $20,039$ $4,084$ Paynesville $3,031$ 0Peculiar $181,365$ $1,068,950$ $104,970$ $1,31$ Penermon $2,519$ 010Perry $27,276$ $132,887$ 10Perryville $215,843$ $1,301,119$ 1,5Pililipsburg $7,950$ $20,526$ 20Pickering $6,297$ 012Pierce City $50,851$ $226,998$ 22Pierport Vilage $2,741$ 11,47011Pilot Grove $30,227$ $67,199$ $11,470$ 11Pilot Knob $22,362$ $157,836$ 11   |                | 1,398                     |                                       |                                 | 18,499                       | 31,423                        |                                  |  | 51,320                        |
| Pattonsburg       13,697       20,039       4,084       1         Paynesville       3,031       0       1       1         Peculiar       181,365       1,068,950       104,970       1,3         Penermon       2,519       0       0       1         Perry       27,276       132,887       16         Perryville       323,725       3,290,229       306,582       3,99         Pevely       215,843       1,301,119       1,5         Phillipsburg       7,950       20,526       1       1         Pickering       6,297       0       1       1         Pierdonott       77,812       1,150,980       1,22       1       1         Pierce City       50,851       226,998       22       2       2         Pierport Village       2,741       <  |                |                           |                                       |                                 |                              |                               |                                  |  | 4,251                         |
| Paynesville       3,031       0         Peculiar       181,365       1,068,950       104,970       1,3         Penermon       2,519       0       10         Perry       27,276       132,887       10         Perryville       323,725       3,290,229       306,582       3,92         Pevely       215,843       1,301,119       1,5         Phillipsburg       7,950       20,526       12         Pickering       6,297       0       12         Pierpont Village       27,7812       1,150,980       1,22         Pierpont Village       2,741       22       21         Piot Grove       30,227       67,199       11,470       11         Pilot Knob       29,362       157,836       11  |                |                           |                                       |                                 |                              |                               |                                  |  | 1,338                         |
| Peculiar $181,365$ $1,068,950$ $104,970$ $1,3.970$ Penermon $2,519$ $0$ Perry $27,276$ $132,887$ $1000000000000000000000000000000000000$  | Pattonsburg    |                           |                                       |                                 | 13,697                       | 20,039                        | 4,084                            |  | 37,820                        |
| Penermon $2,519$ 0Perry $27,276$ $132,887$ 10Perryville $323,725$ $3,290,229$ $306,582$ $3,920$ Pevely $215,843$ $1,301,119$ $1,5$ Phillipsburg $7,950$ $20,526$ $20,526$ $20,526$ Pickering $6,297$ 0 $1,22$ Piedmont $77,812$ $1,150,980$ $1,22$ Pierce City $22,741$ $22,741$ $11,470$ $10$ Pidt Grove $30,227$ $67,199$ $11,470$ $10$ Pilot Knob $29,362$ $157,836$ $11470$ $11470$   |                |                           |                                       |                                 |                              |                               |                                  |  | 3,031                         |
| $\begin{array}{cccccccccccccccccccccccccccccccccccc$  |                |                           |                                       |                                 |                              | 1,068,950                     | 104,970                          |  | 1,355,285                     |
| Perryville       323,725       3,290,229       306,582       3,99         Pevely       215,843       1,301,119       1,5         Phillipsburg       7,950       20,526       1         Pickering       6,297       0       1         Piedmont       77,812       1,150,980       1,22         Pierce City       50,851       226,998       2         Pierpont Village       2,741       1         Pilot Grove       30,227       67,199       11,470         Pilot Knob       29,362       157,836       14   |                |                           |                                       |                                 |                              |                               |                                  |  | 2,519                         |
| Pevely       215,843       1,301,119       1,5         Phillipsburg       7,950       20,526       20         Pickering       6,297       0       1,2         Piedmont       77,812       1,150,980       1,2         Pierce City       50,851       226,998       2         Pierpont Village       2,741       1         Pilot Grove       30,227       67,199       11,470         Pilot Knob       29,362       157,836       14   | 5              |                           |                                       |                                 |                              |                               |                                  |  | 160,163                       |
| Phillipsburg       7,950       20,526       1         Pickering       6,297       0       1,22         Piedmont       77,812       1,150,980       1,22         Pierce City       50,851       226,998       22         Pierpont Village       2,741       1       1         Pilot Grove       30,227       67,199       11,470       10         Pilot Knob       29,362       157,836       14   | Perryville     |                           |                                       |                                 | 323,725                      | 3,290,229                     | 306,582                          |  | 3,920,536                     |
| Pickering       6,297       0         Piedmont       77,812       1,150,980       1,22         Pierce City       50,851       226,998       22         Pierpont Village       2,741       11,470       10         Pilot Grove       30,227       67,199       11,470       10         Pilot Knob       29,362       157,836       13  | 2              |                           |                                       |                                 |                              |                               |                                  |  | 1,516,962                     |
| Piedmont       77,812       1,150,980       1,22         Pierce City       50,851       226,998       22         Pierpont Village       2,741       11,470       10         Pilot Grove       30,227       67,199       11,470       10         Pilot Knob       29,362       157,836       11  |                |                           |                                       |                                 |                              |                               |                                  |  | 28,476                        |
| Pierce City       50,851       226,998       2         Pierpont Village       2,741       7       7         Pilot Grove       30,227       67,199       11,470       10         Pilot Knob       29,362       157,836       15  |                |                           |                                       |                                 |                              |                               |                                  |  | 6,297                         |
| Pierpont Village2,741Pilot Grove30,22767,19911,47010Pilot Knob29,362157,836157  |                |                           |                                       |                                 |                              |                               |                                  |  | 1,228,792                     |
| Pilot Grove30,22767,19911,47010Pilot Knob29,362157,836157   | Pierce City    |                           |                                       |                                 | 50,851                       | 226,998                       |                                  |  | 277,849                       |
| Pilot Knob 29,362 157,836 16  |                |                           |                                       |                                 |                              |                               |                                  |  | 2,741                         |
|   |                |                           |                                       |                                 |                              |                               | 11,470                           |  | 108,896                       |
| Pine Lawn 30.151 128.900 264.933 4  |                |                           |                                       |                                 |                              |                               |                                  |  | 187,198                       |
|   |                | 30,151                    |                                       |                                 | 128,900                      | 264,933                       |                                  |  | 423,984                       |
| Pineville 31,133 208,060 713,762 9.   | Pineville      |                           |                                       |                                 | 31,133                       | 208,060                       | 713,762                          |  | 952,955                       |
| Plato 2,950   |                |                           |                                       |                                 |                              |                               |                                  |  | 2,950                         |
|   |                |                           |                                       |                                 |                              |                               |                                  |  | 2,583,895                     |
|   |                |                           |                                       |                                 |                              |                               |                                  |  | 141,588                       |
|   | 0              |                           |                                       |                                 |                              |                               | 31,833                           |  | 472,367                       |
| Pleasant Hill 319,317 1,920,664 2,2   | Pleasant Hill  |                           |                                       |                                 | 319,317                      | 1,920,664                     |                                  |  | 2,239,981                     |

See page 75 for an explanation of footnote references.

| City                        | Cigarette<br>Tax<br>(a,h) | County<br>Private Car<br>Tax<br>(b,h) | Financial<br>Inst. Tax<br>(c,h) | Fuel Tax<br>and Fee<br>(d,h) | Local<br>Sales Tax<br>(e,h,i) | Local Option<br>Use Tax<br>(f,h) | Riverboat<br>Gaming<br>Taxes & Fees<br>(g,h) | Total<br>(Memorandum<br>Only) |
|-----------------------------|---------------------------|---------------------------------------|---------------------------------|------------------------------|-------------------------------|----------------------------------|--|-------------------------------|
| (continued from previous pa |                           | (0,11)                                | (C,II)                          | (0,11)                       | (0,11,1)                      | (1,11)                           | (8,11)                                       | Only                          |
| Pleasant Hope               | \$                        |                                       |                                 | 24,166                       | 107,943                       | 8,461                            |  | 140,570                       |
| Pleasant Valley             | r'                        |                                       |                                 | 116,541                      | 1,167,022                     | 0,101                            |  | 1,283,563                     |
| Pocahontas                  |                           |                                       |                                 | 4,487                        | 0                             |                                  |  | 4,487                         |
| Pollock                     |                           |                                       |                                 | 3,503                        | 0                             |                                  |  | 3,503                         |
| Polo                        |                           |                                       |                                 | 22,631                       | 112,358                       |                                  |  | 134,989                       |
|                             |                           |                                       |                                 |                              |                               |                                  |  |                               |
| Poplar Bluff                |                           |                                       |                                 | 670,003                      | 11,213,684                    |                                  |  | 11,883,687                    |
| Portage Des Sioux           |                           |                                       |                                 | 12,910                       | 22,633                        |                                  |  | 35,543                        |
| Portageville                |                           |                                       |                                 | 127,050                      | 651,919                       |                                  |  | 778,969                       |
| Potosi                      |                           |                                       |                                 | 104,694                      | 1,344,961                     |                                  |  | 1,449,655                     |
| Powersville                 |                           |                                       |                                 | 2,361                        | 0                             |                                  |  | 2,361                         |
| Prairie Home                |                           |                                       |                                 | 11,020                       | 0                             |                                  |  | 11,020                        |
| Prathersville               |                           |                                       |                                 | 4,880                        | Ő                             |                                  |  | 4,880                         |
| Preston                     |                           |                                       |                                 | 8,777                        | 16,724                        |                                  |  | 25,501                        |
| Princeton                   |                           |                                       |                                 | 45,892                       | 179,222                       |                                  |  | 225,114                       |
| Purcell                     |                           |                                       |                                 | 16,058                       | 10,071                        |                                  |  | 26,129                        |
| Purdin                      |                           |                                       |                                 | 7,478                        | 0                             |                                  |  | 7,478                         |
| Purdy                       |                           |                                       |                                 | 43,216                       | 146,277                       |                                  |  | 189,493                       |
| Puxico                      |                           |                                       |                                 | 34,675                       |                               |                                  |  | 189,199                       |
|                             |                           |                                       |                                 | 23,536                       | 154,524                       |                                  |  |                               |
| Queen City                  |                           |                                       |                                 |                              | 121,911                       |                                  |  | 145,447                       |
| Qulin                       |                           |                                       |                                 | 18,026                       | 64,343                        |                                  |  | 82,369                        |
| Randolph                    |                           |                                       |                                 | 2,047                        | 71,996                        |                                  |  | 74,043                        |
| Ravenwood                   |                           |                                       |                                 | 17,318                       | 0                             |                                  |  | 17,318                        |
| Raymondville                |                           |                                       |                                 | 14,287                       | 0                             |                                  |  | 14,287                        |
| Raymore                     |                           |                                       |                                 | 755,923                      | 7,038,272                     |                                  |  | 7,794,195                     |
| Raytown                     |                           |                                       |                                 | 1,162,105                    | 8,959,206                     |                                  |  | 10,121,311                    |
| Rea                         |                           |                                       |                                 | 1,968                        | 0                             |                                  |  | 1,968                         |
| Redings Mill                |                           |                                       |                                 | 5,943                        | 4,564                         |                                  |  | 10,507                        |
| Reeds                       |                           |                                       |                                 | 3,739                        | 0                             |                                  |  | 3,739                         |
| Reeds Spring                |                           |                                       |                                 | 35,934                       | 140,570                       |                                  |  | 176,504                       |
| Renick                      |                           |                                       |                                 | 6,770                        | 0                             |                                  |  | 6,770                         |

See page 75 for an explanation of footnote references.

| City                     | Cigarette<br>Tax<br>(a,h) | County<br>Private Car<br>Tax<br>(b,h) | Financial<br>Inst. Tax<br>(c,h) | Fuel Tax<br>and Fee<br>(d,h) | Local<br>Sales Tax<br>(e,h,i) | Local Option<br>Use Tax<br>(f,h) | Riverboat<br>Gaming<br>Taxes & Fees<br>(g,h) | Total<br>(Memorandum<br>Only) |
|--------------------------|---------------------------|---------------------------------------|---------------------------------|------------------------------|-------------------------------|----------------------------------|--|-------------------------------|
| (continued from previous |                           | (0,11)                                | (0,11)                          | (0,11)                       | (0,11,1)                      | (1,11)                           | (8,11)                                       | Olify                         |
| Rensselaer Village       | \$                        |                                       |                                 | 8,974                        | 0                             |                                  |  | 8,974                         |
| Republic                 | Т.                        |                                       |                                 | 580,580                      | 5,604,326                     |                                  |  | 6,184,906                     |
| Revere                   |                           |                                       |                                 | 3,109                        | 0                             |                                  |  | 3,109                         |
| Rhineland                |                           |                                       |                                 | 5,589                        | 5,607                         |                                  |  | 11,196                        |
| Richards                 |                           |                                       |                                 | 3,778                        | 0                             |                                  |  | 3,778                         |
| Rich Hill                |                           |                                       |                                 | 54,945                       | 159,999                       |                                  |  | 214,944                       |
| Richland                 |                           |                                       |                                 | 73,325                       | 394,275                       |                                  |  | 467,600                       |
| Richmond                 |                           |                                       |                                 | 228,162                      | 1,972,739                     |                                  |  | 2,200,901                     |
| Richmond Heights         | 75,957                    |                                       |                                 | 338,603                      | 5,857,635                     | 9,221                            |  | 6,281,416                     |
| Ridgely                  |                           |                                       |                                 | 4,093                        | 0                             |                                  |  | 4,093                         |
| Ridgeway                 |                           |                                       |                                 | 18,262                       | 20,827                        |                                  |  | 39,089                        |
| Risco                    |                           |                                       |                                 | 13,618                       | 12,600                        |                                  |  | 26,218                        |
| Ritchey                  |                           |                                       |                                 | 3,227                        | 0                             |                                  |  | 3,227                         |
| River Bend               |                           |                                       |                                 | 394                          | 32,490                        |                                  |  | 32,884                        |
| Riverside                |                           |                                       |                                 | 115,596                      | 1,291,104                     | 360,821                          | 6,528,706                                    | 8,296,227                     |
| Riverview                | 8,497                     |                                       |                                 | 112,408                      | 190,946                       | 36,064                           |  | 347,915                       |
| Rocheport                |                           |                                       |                                 | 9,407                        | 35,471                        |                                  |  | 44,878                        |
| Rockaway Beach           |                           |                                       |                                 | 33,101                       | 88,086                        |                                  |  | 121,187                       |
| Rock Hill                | 22,705                    |                                       |                                 | 182,428                      | 1,167,572                     |                                  |  | 1,372,705                     |
| Rock Port                |                           |                                       |                                 | 51,875                       | 402,280                       | 25,567                           |  | 479,722                       |
| Rockville                |                           |                                       |                                 | 6,533                        | 7,496                         |                                  |  | 14,029                        |
| Rogersville              |                           |                                       |                                 | 120,949                      | 730,736                       |                                  |  | 851,685                       |
| Rolla                    |                           |                                       |                                 | 769,817                      | 9,041,437                     |                                  |  | 9,811,254                     |
| Roscoe                   |                           |                                       |                                 | 4,880                        | 0                             |                                  |  | 4,880                         |
| Rosebud                  |                           |                                       |                                 | 16,098                       | 96,322                        |                                  |  | 112,420                       |
| Rosendale                |                           |                                       |                                 | 5,628                        | 0                             |                                  |  | 5,628                         |
| Rothville                |                           |                                       |                                 | 3,896                        | 0                             |                                  |  | 3,896                         |
| Rush Hill                |                           |                                       |                                 | 5,943                        | 0                             |                                  |  | 5,943                         |
| Rushville                |                           |                                       |                                 | 11,926                       | 0                             |                                  |  | 11,926                        |
| Russellville             |                           |                                       |                                 | 31,762                       | 44,927                        |                                  |  | 76,689                        |

See page 75 for an explanation of footnote references.

| City   | Cigarette<br>Tax<br>(a,h) | County<br>Private Car<br>Tax<br>(b,h) | Financial<br>Inst. Tax<br>(c,h) | Fuel Tax<br>and Fee<br>(d,h)        | Local<br>Sales Tax<br>(e,h,i)      | Local Option<br>Use Tax<br>(f,h) | Riverboat<br>Gaming<br>Taxes & Fees<br>(g,h) | Total<br>(Memorandum<br>Only)           |
|--|---------------------------|---------------------------------------|---------------------------------|-------------------------------------|------------------------------------|----------------------------------|--|---|
| (continued from previo                           |                           |                                       |                                 |                                     | (-) ))                             |                                  | 0, 1   | /                                       |
| Rutledge<br>St. Ann                              | \$<br>42,370              |                                       |                                 | <b>4,2</b> 90<br>512,450            | 18,906<br>1,842,336                |                                  |  | 23,196<br>2,397,156                     |
| St. Charles<br>St. Clair<br>St. Elizabeth        |                           |                                       |                                 | 2,589,567<br>185,930<br>13,224      | 18,585,402<br>1,160,572<br>31,474  |                                  | 11,522,118                                   | 32,697,087<br>1,346,502<br>44,698       |
| St. James<br>St. John<br>St. Joseph              | 21,683                    |                                       |                                 | 165,936<br>256,501<br>3,021,961     | 1,188,455<br>827,754<br>37,883,314 | 2,933,410                        | 1,998,593                                    | 1,354,391<br>1,105,938<br>45,837,278    |
| St. Louis<br>St. Martins                         |                           | 48,902                                | 645,714                         | 13,179,086<br>44,869                | 183,892,977<br>78,007              | 29,168,061                       | 6,757,421                                    | 233,692,161<br>122,876                  |
| St. Mary<br>St. Paul<br>St. Peters               |                           |                                       |                                 | 14,169<br>71,987<br>2,069,284       | 40,854<br>0<br>29,503,828          |                                  |  | 55,023<br>71,987<br>31,573,112          |
| St. Robert<br>St. Thomas                         |                           |                                       |                                 | 170,817<br>10,351                   | 5,121,940<br>14,431                |                                  |  | 5,292,757<br>24,782                     |
| Ste. Genevieve<br>Saddlebrooke<br>Saginaw        |                           |                                       |                                 | 173,572<br>7,950<br>11,690          | 1,277,897<br>17,841<br>18,364      | 129,659                          |  | 1,581,128<br>25,791<br>30,054           |
| Salem<br>Salisbury                               |                           |                                       |                                 | 194,826<br>63,682                   | 1,909,659<br>305,727               | 29,993                           |  | 2,104,485<br>399,402                    |
| Sarcoxie<br>Savannah<br>Schell City<br>Scotsdale |                           |                                       |                                 | 52,347<br>199,037<br>9,800<br>8,738 | 337,973<br>844,808<br>0<br>11,349  |                                  |  | 390,320<br>1,043,845<br>9,800<br>20,087 |
| Scott City<br>Sedalia<br>Sedgewickville          |                           |                                       |                                 | 179,672<br>841,765<br>6,809         | 895,109<br>11,825,459<br>0         | 406,095                          |  | 1,074,781<br>13,073,319<br>6,809        |
| Seligman<br>Senath<br>Seneca                     |                           |                                       |                                 | 33,494<br>69,547<br>91,942          | 256,661<br>153,933<br>567,651      |                                  |  | 290,155<br>223,480<br>659,593           |

See page 75 for an explanation of footnote references.

| City                    | Cigarette<br>Tax<br>(a,h) | County<br>Private Car<br>Tax<br>(b,h) | Financial<br>Inst. Tax<br>(c,h) | Fuel Tax<br>and Fee<br>(d,h) | Local<br>Sales Tax<br>(e,h,i) | Local Option<br>Use Tax<br>(f,h) | Riverboat<br>Gaming<br>Taxes & Fees<br>(g,h) | Total<br>(Memorandum<br>Only) |
|-------------------------|---------------------------|---------------------------------------|---------------------------------|------------------------------|-------------------------------|----------------------------------|--|-------------------------------|
| (continued from previou |                           | (0,11)                                | (C,II)                          | (u,11)                       | (6,11,1)                      | (1,11)                           | (8,11)                                       | Only                          |
|                         | \$                        |                                       |                                 | 75,608                       | 478,708                       |                                  |  | 554,316                       |
| Seymour<br>Shelbina     | Ą                         |                                       |                                 | 67,067                       | 423,642                       |                                  |  | 490,709                       |
| Shelbyville             |                           |                                       |                                 | 21,726                       | 35,553                        | 3,566                            |  | 60,845                        |
| Sheldon                 |                           |                                       |                                 | 21,720                       | 42,274                        | 5,500                            |  | 63,646                        |
| Sheridan                |                           |                                       |                                 | 7,675                        | +2,274<br>0                   |                                  |  | 7,675                         |
| Shendan                 |                           |                                       |                                 | 7,075                        | 0                             |                                  |  | 7,075                         |
| Shoal Creek Drive       |                           |                                       |                                 | 13,264                       | 12,776                        |                                  |  | 26,040                        |
| Shoal Creek Estates     |                           |                                       |                                 | 3,778                        | 0                             |                                  |  | 3,778                         |
| Shrewsbury              | 96,985                    |                                       |                                 | 246,149                      | 1,654,435                     |                                  |  | 1,997,569                     |
| Sibley                  |                           |                                       |                                 | 14,051                       | 0                             |                                  |  | 14,051                        |
| Sikeston                |                           |                                       |                                 | 642,255                      | 7,956,232                     |                                  |  | 8,598,487                     |
| Silex                   |                           |                                       |                                 | 7,360                        | 28,910                        | 4,933                            |  | 41,203                        |
| Silver Creek            |                           |                                       |                                 |                              | 20                            |                                  |  | 20                            |
| Skidmore                |                           |                                       |                                 | 11,178                       | 12,696                        |                                  |  | 23,874                        |
| Slater                  |                           |                                       |                                 | 73,050                       | 234,642                       | 59,792                           |  | 367,484                       |
| Smithton                |                           |                                       |                                 | 22,434                       | 19,947                        |                                  |  | 42,381                        |
| Smithville              |                           |                                       |                                 | 331,597                      | 1,384,792                     | 149,456                          |  | 1,865,845                     |
| South Gifford           |                           |                                       |                                 | 1,968                        | 0                             |                                  |  | 1,968                         |
| South Gorin             |                           |                                       |                                 | 3,582                        | 0                             |                                  |  | 3,582                         |
| South Greenfield        |                           |                                       |                                 | 3,542                        | 0                             |                                  |  | 3,542                         |
| South Lineville         |                           |                                       |                                 | 1,102                        | 0                             |                                  |  | 1,102                         |
| South West City         |                           |                                       |                                 | 38,178                       | 239,931                       | 68,119                           |  | 346,228                       |
| Sparta                  |                           |                                       |                                 | 69,114                       | 243,039                       |                                  |  | 312,153                       |
| Spickard                |                           |                                       |                                 | 9,997                        | 4,507                         |                                  |  | 14,504                        |
| Springfield             |                           |                                       |                                 | 6,277,635                    | 92,850,923                    | 6,901,541                        |  | 106,030,099                   |
| Stanberry               |                           |                                       |                                 | 46,640                       | 165,816                       |                                  |  | 212,456                       |
| Stark City              |                           |                                       |                                 | 5,471                        | 0                             |                                  |  | 5,471                         |
| Steele                  |                           |                                       |                                 | 85,487                       | 373,791                       |                                  |  | 459,278                       |
| Steelville              |                           |                                       |                                 | 64,627                       | 643,233                       |                                  |  | 707,860                       |
| Stella                  |                           |                                       |                                 | 6,219                        | 3,425                         |                                  |  | 9,644                         |
| Stewartsville           |                           |                                       |                                 | 29,519                       | 136,163                       |                                  |  | 165,682                       |
|                         |                           | •                                     |                                 | ·                            | ·                             |                                  |  |                               |

See page 75 for an explanation of footnote references.

| City                   | Cigarette<br>Tax<br>(a,h) | County<br>Private Car<br>Tax<br>(b,h) | Financial<br>Inst. Tax | Fuel Tax<br>and Fee<br>(d,h) | Local<br>Sales Tax | Local Option<br>Use Tax | Riverboat<br>Gaming<br>Taxes & Fees | Total<br>(Memorandum<br>Only) |
|------------------------|---------------------------|---------------------------------------|------------------------|------------------------------|--------------------|-------------------------|-------------------------------------|-------------------------------|
| (continued from previo |                           | (D,N)                                 | (c,h)                  | (d,n)                        | (e,h,i)            | (f,h)                   | (g,h)                               | Only)                         |
| (continued from previo | ue puse)                  |                                       |                        |                              |                    |                         |                                     |                               |
| Stockton               | \$                        |                                       |                        | 71,593                       | 636,512            | 40,414                  |                                     | 748,519                       |
| Stotesbury             |                           |                                       |                        | 708                          | 0                  |                         |                                     | 708                           |
| Stotts City            |                           |                                       |                        | 8,659                        | 0                  |                         |                                     | 8,659                         |
| Stoutland              |                           |                                       |                        | 7,557                        | 11,235             |                         |                                     | 18,792                        |
| Stoutsville            |                           |                                       |                        | 1,417                        | 0                  |                         |                                     | 1,417                         |
| Stover                 |                           |                                       |                        | 43,058                       | 187,518            |                         |                                     | 230,576                       |
| Strafford              |                           |                                       |                        | 92,808                       | 663,024            |                         |                                     | 755,832                       |
| Strasburg              |                           |                                       |                        | 5,550                        | 2,798              |                         |                                     | 8,348                         |
| Sturgeon               |                           |                                       |                        | 34,321                       | 117,795            |                         |                                     | 152,116                       |
| Sugar Creek            |                           |                                       |                        | 131,655                      | 742,647            | 64,999                  |                                     | 939,301                       |
| Sullivan               |                           |                                       |                        | 278,699                      | 3,144,341          |                         |                                     | 3,423,040                     |
| Summersville           |                           |                                       |                        | 19,758                       | 92,261             |                         |                                     | 112,019                       |
| Sumner                 |                           |                                       |                        | 4,015                        | 0                  |                         |                                     | 4,015                         |
| Sunrise Beach          |                           |                                       |                        | 16,964                       | 685,059            | 47,154                  |                                     | 749,177                       |
| Sunset Hills           | 25,277                    |                                       |                        | 334,391                      | 2,337,560          |                         |                                     | 2,697,228                     |
| Sweet Springs          |                           |                                       |                        | 58,408                       | 319,706            | 30,079                  |                                     | 408,193                       |
| Sycamore Hills         | 1,987                     |                                       |                        | 26,292                       | 0                  |                         |                                     | 28,279                        |
| Syracuse               |                           |                                       |                        | 6,770                        | 0                  |                         |                                     | 6,770                         |
| Tallapoosa             |                           |                                       |                        | 6,612                        | 0                  |                         |                                     | 6,612                         |
| Taneyville             |                           |                                       |                        | 15,586                       | 9,660              |                         |                                     | 25,246                        |
| Taos                   |                           |                                       |                        | 34,557                       | 29,891             |                         |                                     | 64,448                        |
| Tarkio                 |                           |                                       |                        | 62,305                       | 308,572            |                         |                                     | 370,877                       |
| Thayer                 |                           |                                       |                        | 88,282                       | 998,544            |                         |                                     | 1,086,826                     |
| Theodosia              |                           |                                       |                        | 9,564                        | 106,461            |                         |                                     | 116,025                       |
| Tightwad               |                           |                                       |                        | 2,716                        | 0                  |                         |                                     | 2,716                         |
| Tina                   |                           |                                       |                        | 6,179                        | 0                  |                         |                                     | 6,179                         |
| Tindall                |                           |                                       |                        | 3,031                        | 0                  |                         |                                     | 3,031                         |
| Tipton                 |                           |                                       |                        | 128,388                      | 516,338            |                         |                                     | 644,726                       |
| Town and Country       | 32,176                    |                                       |                        | 425,664                      | 2,720,762          |                         |                                     | 3,178,602                     |
| Town of Rives          |                           |                                       |                        | 2,480                        | 0                  |                         |                                     | 2,480                         |

See page 75 for an explanation of footnote references.

| City                    | Cigarette<br>Tax<br>(a,h) | County<br>Private Car<br>Tax<br>(b,h) | Financial<br>Inst. Tax<br>(c,h) | Fuel Tax<br>and Fee<br>(d,h) | Local<br>Sales Tax<br>(e,h,i) | Local Option<br>Use Tax<br>(f,h) | Riverboat<br>Gaming<br>Taxes & Fees<br>(g,h) | Total<br>(Memorandum<br>Only) |
|-------------------------|---------------------------|---------------------------------------|---------------------------------|------------------------------|-------------------------------|----------------------------------|--|-------------------------------|
| (continued from previou |                           | (0,11)                                | (0,11)                          | (0,11)                       | (C,11,1)                      | (1,11)                           | (8,11)                                       | Omyj                          |
|                         |                           |                                       |                                 |                              |                               |                                  |  |                               |
| Tracy                   | \$                        |                                       |                                 | 8,187                        | 36,333                        |                                  |  | 44,520                        |
| Trenton                 |                           |                                       |                                 | 236,192                      | 1,591,572                     |                                  |  | 1,827,764                     |
| Trimble                 |                           |                                       |                                 | 25,426                       | 53,442                        |                                  |  | 78,868                        |
| Triplett                |                           |                                       |                                 | 1,614                        | 0                             |                                  |  | 1,614                         |
| Troy                    |                           |                                       |                                 | 414,841                      | 5,172,685                     |                                  |  | 5,587,526                     |
| Truesdale               |                           |                                       |                                 | 28,811                       | 176,842                       |                                  |  | 205,653                       |
| Truxton                 |                           |                                       |                                 | 3,582                        | 0                             |                                  |  | 3,582                         |
| Turney                  |                           |                                       |                                 | 5,825                        | 0                             |                                  |  | 5,825                         |
| Tuscumbia               |                           |                                       |                                 | 7,990                        | 13,174                        |                                  |  | 21,164                        |
| Twin Bridges            |                           |                                       |                                 | 1,102                        | 0                             |                                  |  | 1,102                         |
| Twin Oaks               | 1,166                     |                                       |                                 | 15,429                       | 522,403                       |                                  |  | 538,998                       |
| Umber View Heights      | 1,100                     |                                       |                                 | 1,889                        | 0                             |                                  |  | 1,889                         |
| Union                   |                           |                                       |                                 | 401,616                      | 3,772,282                     |                                  |  | 4,173,898                     |
| Union Star              |                           |                                       |                                 | 17,200                       | 0                             |                                  |  | 17,200                        |
| Unionville              |                           |                                       |                                 | 73,404                       | 341,916                       |                                  |  | 415,320                       |
| TT ' TT'11              |                           |                                       |                                 | • • • • •                    | <b>27</b> 404                 |                                  |  | 21.207                        |
| Unity Village           | 100.175                   |                                       |                                 | 3,896                        | 27,401                        |                                  |  | 31,297                        |
| University City         | 109,477                   |                                       |                                 | 1,392,157                    | 5,056,000                     | 446,651                          |  | 7,004,285                     |
| Uplands Park            | 1,324                     |                                       |                                 | 17,515                       | 29,752                        | 5,619                            |  | 54,210                        |
| Urbana                  |                           |                                       |                                 | 16,413                       | 78,667                        |                                  |  | 95,080                        |
| Urich                   |                           |                                       |                                 | 19,876                       | 155,662                       |                                  |  | 175,538                       |
| Utica                   |                           |                                       |                                 | 10,587                       | 0                             |                                  |  | 10,587                        |
| Valley Park             | 20,654                    |                                       |                                 | 273,228                      | 1,297,599                     |                                  |  | 1,591,481                     |
| Van Buren               |                           |                                       |                                 | 32,235                       | 304,205                       |                                  |  | 336,440                       |
| Vandalia                |                           |                                       |                                 | 153,460                      | 457,116                       |                                  |  | 610,576                       |
| Vandiver                |                           |                                       |                                 | 2,794                        | 72,302                        |                                  |  | 75,096                        |
| Vanduser                |                           |                                       |                                 | 10,509                       | 0                             |                                  |  | 10,509                        |
| Velda City              |                           |                                       |                                 | , /                          | 94,938                        |                                  |  | 94,938                        |
| Velda Village           | 4,225                     |                                       |                                 | 41,523                       | 0                             |                                  |  | 45,748                        |
| Velda Village Hills     | 3,139                     |                                       |                                 | 55,889                       | 70,535                        |                                  |  | 129,563                       |
| Verona                  |                           |                                       |                                 | 24,363                       | 69,063                        |                                  |  | 93,426                        |
|                         |                           |                                       |                                 | ,. 50                        | ,                             |                                  |  | ,.=0                          |

See page 75 for an explanation of footnote references.

|                                    | Cigarette<br>Tax | County<br>Private Car<br>Tax | Financial<br>Inst. Tax | Fuel Tax<br>and Fee | Local<br>Sales Tax | Local Option<br>Use Tax | Riverboat<br>Gaming<br>Taxes & Fees | Total<br>(Memorandum |
|------------------------------------|------------------|------------------------------|------------------------|---------------------|--------------------|-------------------------|-------------------------------------|----------------------|
| City<br>(continued from previous p | (a,h)            | (b,h)                        | (c,h)                  | (d,h)               | (e,h,i)            | (f,h)                   | (g,h)                               | Only)                |
| (containada from providado p       |                  |                              |                        |                     |                    |                         |                                     |                      |
| Versailles                         | \$               |                              |                        | 97,688              | 1,315,244          |                         |                                     | 1,412,932            |
| Viburnum                           |                  |                              |                        | 27,276              | 88,294             |                         |                                     | 115,570              |
| Vienna                             |                  |                              |                        | 24,009              | 167,645            | 10,946                  |                                     | 202,600              |
| Village of Aullville               |                  |                              |                        | 3,936               | 0                  |                         |                                     | 3,936                |
| Village of Four Seasons            |                  |                              |                        | 87,258              | 300,825            |                         |                                     | 388,083              |
| Village of Pinhook                 |                  |                              |                        | 1,181               | 0                  |                         |                                     | 1,181                |
| Village of Plato                   |                  |                              |                        | 4,291               | 0                  |                         |                                     | 4,291                |
| Village of West Sullivan           |                  |                              |                        | 4,684               | 0                  |                         |                                     | 4,684                |
| Vinita Park                        | 5,593            |                              |                        | 73,994              | 250,069            | 13,672                  |                                     | 343,328              |
| Vinita Terrace                     | 824              |                              |                        | 10,902              | 18,520             |                         |                                     | 30,246               |
| Vista                              |                  |                              |                        | 2,125               | 0                  |                         |                                     | 2,125                |
| Waco                               |                  |                              |                        | 3,424               | 0                  |                         |                                     | 3,424                |
| Walker                             |                  |                              |                        | 10,627              | 0                  |                         |                                     | 10,627               |
| Walnut Grove                       |                  |                              |                        | 26,173              | 46,496             | 5,866                   |                                     | 78,535               |
| Wardell                            |                  |                              |                        | 16,806              | 17,739             | ,                       |                                     | 34,545               |
| Wardsville                         |                  |                              |                        | 59,274              | 65,234             |                         |                                     | 124,508              |
| Warrensburg                        |                  |                              |                        | 741,439             | 6,080,823          | 427,647                 |                                     | 7,249,909            |
| Warrenton                          |                  |                              |                        | 310,147             | 2,633,327          |                         |                                     | 2,943,474            |
| Warsaw                             |                  |                              |                        | 83,716              | 2,085,073          | 90,776                  |                                     | 2,259,565            |
| Warson Woods                       | 5,837            |                              |                        | 77,222              | 388,876            | · · · <b>,</b> · · ·    |                                     | 471,935              |
| Washburn                           |                  |                              |                        | 17,121              | 58,563             |                         |                                     | 75,684               |
| Washington                         |                  |                              |                        | 550,313             | 8,743,569          | 499,696                 |                                     | 9,793,578            |
| Watson                             |                  |                              |                        | 3,936               | 0                  |                         |                                     | 3,936                |
| Waverly                            |                  |                              |                        | 33,415              | 101,542            |                         |                                     | 134,957              |
| Wayland                            |                  |                              |                        | 20,978              | 95,058             |                         |                                     | 116,036              |
| Waynesville                        |                  |                              |                        | 190,102             | 1,269,377          |                         |                                     | 1,459,479            |
| Weatherby                          |                  |                              |                        | 4,211               | 0                  |                         |                                     | 4,211                |
| Weatherby Lake                     |                  |                              |                        | 67,815              | Ő                  |                         |                                     | 67,815               |
| Weaubleau                          |                  |                              |                        | 16,452              | 45,595             |                         |                                     | 62,047               |
| Webb City                          |                  |                              |                        | 432,788             | 4,360,840          |                         |                                     | 4,793,628            |

See page 75 for an explanation of footnote references.

| City   | Cigarette<br>Tax<br>(a,h) | County<br>Private Car<br>Tax<br>(b,h) | Financial<br>Inst. Tax<br>(c,h) | Fuel Tax<br>and Fee<br>(d,h)                      | Local<br>Sales Tax<br>(e,h,i)                    | Local Option<br>Use Tax<br>(f,h) | Riverboat<br>Gaming<br>Taxes & Fees<br>(g,h) | Total<br>(Memorandum<br>Only)                       |
|--|---------------------------|---------------------------------------|---------------------------------|---|--|----------------------------------|--|---|
| (continued from previou  |                           |                                       |                                 |   |  |                                  |  |   |
| Webster Groves<br>Weldon Spring<br>Weldon Spring Hgts.<br>Wellington<br>Wellston | \$ 68,414<br>6,881        |                                       |                                 | 905,053<br>214,229<br>3,582<br>31,959<br>91,037   | 3,060,983<br>333,190<br>0<br>154,642             |                                  |  | 4,034,450<br>547,419<br>3,582<br>31,959<br>252,560  |
| Wellsville<br>Wentworth<br>Wentzville<br>Westboro<br>West Alton                  |                           |                                       |                                 | 47,899<br>5,786<br>1,144,157<br>5,550<br>20,545   | 86,256<br>0<br>17,188,409<br>0<br>406,024        | 801,513                          |  | 134,155<br>5,786<br>19,134,079<br>5,550<br>426,569  |
| West Line<br>Weston<br>Westphalia<br>West Plains<br>West Sullivan                |                           |                                       |                                 | 3,818<br>64,588<br>15,310<br>471,753              | 0<br>513,960<br>43,515<br>6,351,545<br>121,886   | 131,051<br>17,333                |  | 3,818<br>709,599<br>76,158<br>6,823,298<br>121,886  |
| Westwood<br>Wheatland<br>Wheaton<br>Wheeling<br>Whiteside                        | 827                       |                                       |                                 | 10,942<br>14,602<br>27,394<br>10,666<br>2,952     | $0 \\ 108,450 \\ 88,548 \\ 0 \\ 0 \\ 0$          |                                  |  | 11,769<br>123,052<br>115,942<br>10,666<br>2,952     |
| Whitewater<br>Wilbur Park<br>Wildwood<br>Willard<br>Williamsville                | 1,401<br>105,669          |                                       |                                 | 4,920<br>18,538<br>1,397,903<br>208,129<br>13,461 | 0<br>31,490<br>2,374,589<br>961,851<br>48,770    | 55,759                           |  | 4,920<br>51,429<br>3,878,161<br>1,225,739<br>62,231 |
| Willow Springs<br>Wilson City<br>Winchester<br>Windsor<br>Windsor Place          | 4,603                     |                                       |                                 | 85,959<br>4,526<br>60,888<br>114,180<br>8,698     | $1,123,525 \\ 0 \\ 103,429 \\ 329,660 \\ 48,927$ |                                  |  | 1,209,484<br>4,526<br>168,920<br>443,840<br>57,625  |

See page 75 for an explanation of footnote references.

| City<br>(continued from previo | Cigarette<br>Tax<br>(a,h)<br>us page) | County<br>Private Car<br>Tax<br>(b,h) | Financial<br>Inst. Tax<br>(c,h) | Fuel Tax<br>and Fee<br>(d,h) | Local<br>Sales Tax<br>(e,h,i) | Local Option<br>Use Tax<br>(f,h) | Riverboat<br>Gaming<br>Taxes & Fees<br>(g,h) | Total<br>(Memorandum<br>Only) |
|--------------------------------|---------------------------------------|---------------------------------------|---------------------------------|------------------------------|-------------------------------|----------------------------------|--|-------------------------------|
| Winfield<br>Winona             | \$                                    |                                       |                                 | 55,260<br>52,544             | 236,511<br>223,980            |                                  |  | 291,771<br>276,524            |
| Winston                        |                                       |                                       |                                 | 10,194                       | 223,500                       |                                  |  | 10,194                        |
| Woods Heights                  |                                       |                                       |                                 | 28,220                       | 36,998                        | 2,528                            |  | 67,746                        |
| Woodson Terrace                | 12,088                                |                                       |                                 | 159,914                      | 1,536,691                     | 51,306                           |  | 1,759,999                     |
| Wooldridge                     |                                       |                                       |                                 | 2,401                        | 0                             |                                  |  | 2,401                         |
| Worth                          |                                       |                                       |                                 | 2,480                        | 0                             |                                  |  | 2,480                         |
| Worthington                    |                                       |                                       |                                 | 3,188                        | 0                             |                                  |  | 3,188                         |
| Wright City                    |                                       |                                       |                                 | 122,760                      | 538,400                       |                                  |  | 661,160                       |
| Wyaconda                       |                                       |                                       |                                 | 8,934                        | 7,316                         |                                  |  | 16,250                        |
| Wyatt                          |                                       |                                       |                                 | 12,555                       | 12,491                        |                                  |  | 25,046                        |
| Zalma                          |                                       |                                       |                                 | 4,802                        | 0                             |                                  |  | 4,802                         |
| TOTALS                         | \$ 2,376,881                          | 48,902                                | 645,714                         | 155,369,739                  | 1,505,677,759                 | 90,766,430                       | 67,839,752                                   | 1,822,725,177                 |

(a) See page 5 for a description of cigarette tax. The cigarette tax distribution to Jackson County is distributed to cities within Jackson County by Jackson County and thus are not included on this schedule. The Missouri Department of Revenue distributes St. Louis County cigarette tax to cities within St. Louis County. These distributions are included on this schedule. The total cigarette tax distribution to St. Louis County is included on the "Tax Distribution Summary - Counties" schedule beginning on page 40.

(b) See page 106 for a description of county private car tax.

(c) See page 108 for a description of financial institutions tax. Cities are possible recipients of the tax.

(d) See pages 8, 25, and 28 for a description of fuel tax and fee. The fuel tax and fee amounts include motor fuel tax, vehicle sales tax, and vehicle/driver and motor fuel fees.

(e) See page 13 for a description of local sales tax.

(f) See page 13 for a description of local option use tax.

(g) See page 16 and 32 for a description of riverboat gaming gross receipt tax and admission fees.

(h) The total of tax distributions to cities, counties, and other political subdivisions shown on the respective summaries will not equal tax collections shown on pages 5 through 8 and 13 because of a one to twelve month lag in distributions, investment interest, a 1 to 2 percent collection fee, and vehicle/driver and motor fuel fees that are not included in the tax collections schedules. These fee collections are shown on pages 25, 26, and 28 through 31.

(i) St. Louis County is responsible for distributing the general city sales and use tax to the cities within St. Louis County. The amounts distributed to St. Louis County are included on the "Tax and Fee Distribution Summary - Counties" schedule beginning on page 40.

Missouri Department of Revenue

# Tax Distribution Other Political Subdivisions

Fiscal Year Ended June 30, 2016

This schedule provides fiscal year data on the various tax and fee distributions made by the Department of Revenue to other political subdivisions throughout the state of Missouri.



|                                      | Local<br>Sales Tax                     |   |     | Local<br>Sales Tax |  |     | Local<br>Sales Tax |
|--------------------------------------|--|---|-----|--------------------|--|-----|--------------------|
| District                             | (a,b)                                  | District                                  |     | (a,b)              | District   |     | (a,b)              |
| Ambulance Districts                  |  | Ambulance Districts (Continued)           |     |                    | Fire Protection Districts                            |     |                    |
| Adair County Ambulance District      | \$ 1,124,014                           | Noel T. Adams Ambulance District          | \$  | 486,572            | Antonia Fire Protection District                     | \$  | 361,038            |
| Andrew County Ambulance District     | 485,582                                | North Crawford County Ambulance District  |     | 696,271            | Bourbon County Fire Protection District              | "   | 135,995            |
| Audrain Ambulance District           | 1,006,240                              | North Jefferson County Ambulance District |     | 1,371,641          | Central Jackson County Fire Protection District      |     | 4,115,471          |
| Ava Ambulance District               | 444,389                                | Oregon County Ambulance District          |     | 438,702            | High Ridge Fire Protection District                  |     | 1,711,788          |
| Barton County Ambulance District     | 548,034                                | Osage Ambulance District                  |     | 328,067            | Hillsboro Fire Protection District                   |     | 127,692            |
| Big River Ambulance District         | 616,373                                | Owensville Area Ambulance District        |     | <b>442,45</b> 0    | Inter City Fire Protection District                  |     | 62,502             |
| Caldwell County Ambulance District   | 270,006                                | Ozark County Ambulance District           |     | 308,952            | Orrick Fire Protection District                      |     | 23,396             |
| Callaway County Ambulance District   | 1,910,807                              | Pettis County Ambulance District          |     | 2,951,166          | Pleasant Hill Fire Protection District               |     | 376,294            |
| Cam-MO Ambulance District            | 739,132                                | Pulaski County Ambulance District         |     | 1,915,001          | Prairie Township Fire District                       |     | 106,283            |
| Cameron Ambulance District           | 675,375                                | Randolph County Ambulance District        |     | 1,427,278          | Rock Comm Fire Protection District                   |     | 3,723,568          |
| Cedar County Ambulance District      | 532,353                                | Ray County Ambulance District             |     | 725,476            | St. Clair Fire Protection District                   |     | 350,899            |
| Cole Camp Ambulance District         | 109,893                                | Rock Township Ambulance District          |     | 2,211,260          | Smithville Area Fire Protection District             |     | 524,202            |
| Cooper County Ambulance District     | 439,970                                | Salt River Ambulance District             |     | 208,733            | SNI Valley Fire Protection District                  |     | 655,314            |
| Dade County Ambulance District       | 227,793                                | South Berry County Ambulance District     |     | 404,071            | S Metropolitan Fire Protection District              |     | 1,487,299          |
| Gerald Area Ambulance District       | 182,883                                | St. Clair Ambulance District              |     | 445,913            | Southern Stone Fire District                         |     | 1,761,122          |
| Hermann Area Ambulance District      | 385,613                                | St. James Ambulance District              |     | 383,261            | Sullivan Fire Protection District                    |     | 1,066,162          |
| Iron County Ambulance District       | 431,761                                | St. Francois County Ambulance District    |     | 3,847,215          | Union Fire Protection District                       |     | 1,112,755          |
| Joachim Plattin Ambulance District   | 3,063,116                              | Ste. Genevieve County Ambulance District  |     | 889,371            | <b>Total Fire Protection Districts:</b>              | \$  | 17,701,780         |
| Lewis County Ambulance District      | 312,229                                | Steelville Ambulance District             |     | 224,383            |  |     |                    |
| Lincoln County Ambulance District    | 2,556,546                              | Taney County Ambulance District           |     | 3,925,934          | Hospital Districts                                   |     |                    |
|                                      |  |   |     |                    | Iron County Hospital District                        | \$  | 417,350            |
| Linn County Ambulance District       | 626,232                                | Tri-County Ambulance District             |     | 169,391            |  |     |                    |
| Maries Osage Ambulance District      | 188,647                                | VanFar Ambulance District                 |     | 164,497            | Public Library Districts                             |     |                    |
| Marion County Ambulance District     | 2,081,971                              | Valle Ambulance District                  |     | 601,202            | Poplar Bluff Public Library District                 | \$  | 1,227,514          |
| Meramec Ambulance District           | 849,925                                | Warsaw Lincoln Ambulance District         |     | 702,842            |  |     |                    |
| Mid-Missouri Ambulance District      | 1,444,346                              | Washington Area Ambulance District        |     | 1,785,382          | <b>Regional Jail Districts</b><br>Daviess/Dekalb RJD | \$  | 1,058,124          |
| Miller County Ambulance District     | 1,338,065                              | Washington County Ambulance District      |     | 814,290            |  | ` — | _,,_               |
| Monroe City Ambulance District       | 218,445                                | Total Ambulance Districts:                | \$  | 53,054,189         | <b>Regional Recreation District</b>                  |     |                    |
| New Haven Ambulance District         | 179,583                                |   | Ť — | 00,00 1,107        | Boone County Fairground RRD                          | \$  | 3,528              |
| New Madrid County Ambulance District | 979,541                                |   |     |                    | boole county I anground Red                          | ♥   | 5,520              |
| Nodaway County Ambulance District    | 1,216,004                              | Emergency Service Districts               |     |                    | Tourism Community Districts                          |     |                    |
|                                      | -,,-,-,-,-,-,-,-,-,-,-,-,-,-,-,-,-,-,- | Christian County EMG Service              | \$  | 1,913,830          | Branson/Lakes Area TCED                              | \$  | 8,217,319          |
|                                      |  | Jefferson County EMG Service              |     | 9,029,540          |  |     |                    |
|                                      |  | Macon County EMG Service                  |     | 554,627            | Zoological Districts                                 |     |                    |
|                                      |  | Moniteau County EMG Service               |     | 873,203            | Kansas City Zoological District                      | \$  | 17,239,588         |
|                                      |  | Warren County EMG Service                 |     | 1,441,828          |  |     |                    |
|                                      |  | Total Emergency Service Districts:        | \$  | 13,813,028         |  |     |                    |

See page 82 for an explanation of footnote references.

(continued on next page)

|                                      | Local<br>Sales Tax |   | Local<br>Sales Tax |  |
|--------------------------------------|--------------------|---|--------------------|--|
| District                             | (a,b)              | District                                      | (a,b)              | District                               |
| (continued from previous page)       |                    |   |                    |  |
| Transportation Development Districts |                    | Transportation Develop. Districts (Continued) |                    | Transportation Develop. Districts (Con |
| 1030 Woodcrest Terrace Dr            | \$ (e)             | Commons of Hazel Hill TDD \$                  | (e)                | Highway 367 and Parker Road TDD        |
| 10700 Pear Tree Lane TDD             | (e)                | Conley Road TDD                               | 2,512,440          | Highway 71 and 291 Partner Prog. TDD   |
| 1200 Main South Loop TDD             | 951,479            | Cornerstone Pointe TDD                        | (e)                | Hillsboro Lake Terrace TDD             |
| 1225 Washington TDD                  | 77,494             | Coronado Drive TDD                            | 484,079            | Horseshoe Bend Ped TDD                 |
| 1717 Market Place TDD                | 144,707            | Country Club Plaza TDD                        | 1,277,465          | Hospital Interchange TDD               |
| 1831/2000 Sidney Street TDD          | (e)                | Crackerneck Creek TDD                         | 395,550            | Hutchings Farm TDD                     |
| 210 Highway TDD                      | 253,736            | Cross Creek TDD                               | 53,487             | I-44 and Highway 47 Triangle TDD       |
| 2118 Chouteau TDD                    | (e)                | Crestwood Point TDD                           | (e)                | I-49 & 275th Street TDD                |
| 212 S Grand TDD                      | (e)                | Crowne Plaza TDD                              | (e)                | I-470 and 350 TDD                      |
| 370 MO Bottom Taussig TDD            | 907,567            | Dardenne Town Square TDD                      | 317,079            | I-70 and Adams Dairy Parkway TDD       |
| 39th Street TDD                      | 0/0 254            | Des Peres Corners TDD                         | 470.970            | Later St Diver NI Terry Willow TDD     |
| 620 Market TDD                       | 969,354            |   | 470,879            | Inter St Plaza N Town Village TDD      |
|                                      | (e)                | Dierbergs Des Peres TDD                       | (e)                | KC Downtown Streetcar TDD              |
| 71 Highway and 150 Highway TDD       | (e)                | Dierbergs Osage Beach TDD                     | 212,057            | Kingsmill TDD                          |
| Adams Farm TDD                       | 1,162,227          | Douglas Square TDD                            | 178,285            | Koch Plaza TDD                         |
| Arnold Retail Corr TDD               | 2,911,165          | Douglas Station TDD                           | 67,953             | Lake of the Woods TDD                  |
| Ballwin Town Center TDD              | 137,547            | East Gateway TDD                              | (e)                | Laurel TDD                             |
| Belton-Cass Regional TDD             | 903,067            | East-West Arterial TDD                        | (e)                | Lindbergh E Concord TDD                |
| Belton Town Centre TDD               | 847,574            | Ehrhardt Properties TDD                       | 55,022             | Loop Trolley TDD                       |
| Big Bend Crossing TDD                | (e)                | Elm Grove TDD                                 | (e)                | Lucas and Hunt Chandler TDD            |
| Boonville Riverfront TDD             | 43,015             | Euclid Buckingham TDD                         | (e)                | M150 and 135th Street TDD              |
| Boscherts Landing TDD                | 69,524             | Eureka Commercial Pk TDD                      | 13,643             | Magnolia TDD                           |
| Bowman TDD                           | (e)                | Eureka Old Town TDD                           | 40,341             | Manchester Highlands TDD               |
| Branson Landing TDD                  | 1,256,408          | Farris Family TDD                             | 93,784             | Mark Twain Mall TDD                    |
| Brentwood Blvd/Clayton Rd            | (e)                | Fenton Crossing TDD                           | (e)                | Market at McKnight 1 TDD               |
| Brentwood/Eager TDD                  | (e)                | Francis Place TDD                             | 278,517            | Meadows TDD                            |
| Briarcliff Parkway Highway 9 TDD     | 118,053            | Fulton South Business 54 TDD                  | 51,808             | Megan Shoppe's TDD                     |
| Bridgeton NWP TDD                    | (e)                | Gravois Bluffs TDD                            | 3,226,577          | Meramec Sta and Highway 141 TDD        |
| Broadway Carrie TDD                  | (e)                | Grindstone Plaza TDD                          | 591,238            | Merchants Laclede TDD                  |
| Broadway Fairview TDD                | 319,710            | Hampton/Berthold TDD                          | (e)                | Mexico Road TDD                        |
| Broadway Hotel TDD                   | 372,063            | Hanley Eager Road TDD                         | 476,873            | Mid Rivers N TDD                       |
| CB5421 5975 TDD                      | 218,262            | Hanley Road Corridor TDD                      | 5,965,917          | Neosho TDD                             |
| Centene Plaza TDD                    | 108,798            | Hanley Station TDD                            | 119,583            | New Longview TDD                       |
| Centerstate TDD                      | 327,701            | Harrisonville Market PL A TDD                 |                    | Newco TDD                              |
| Cheshire TDD                         | 72,711             | Harrisonville Market PL B TDD                 | (e)<br>73,160      | North Outer Forty TDD                  |
| City Hospital Laundry TDD            | (e)                | Harrisonville Towne Center TDD                | 137,384            | Northwoods TDD                         |
|                                      |                    |   | 4 000 450          |  |
| City Hospital Powerhouse             | (e)                | Hawk Ridge TDD                                | 1,223,453          | Oak Grove TDD                          |
| Chesterfield Valley TDD              | 2,908,316          | Hawthorne Development TDD                     | 495,917            | OHM Woodson Terrace TDD                |
| Clarkson Kehr Mill TDD               | (e)                | Highlands TDD                                 | (e)                | Olive Boulevard TDD                    |
| College Station TDD                  | (e)                | HWY 141/67 TDD                                | (e)                | Olive Graeser TDD                      |
| Columbia Mall TDD                    | 768,318            | Highway 21 TDD                                | (e)                | Osage Station TDD                      |

See page 82 for an explanation of footnote references.

|   | Local     |
|---|-----------|
|   | Sales Tax |
| _ | (a,b)     |

#### ontinued)

\$ 74,076 1,076,634 (e) (e) (e) 40,028 95,612 (e) 2,272,159 (e) 683,851 5,524,269 (e) 119,451 73,176 (e) (e) 799,815 (e) 763,069 (e) 1,546,230 658,092 240,640 419,441 (e) 165,624 (e) 307,215 79,022 585,015 68,592 375,517 302,845 (e) (e) (e) 452,720 95,434 (e) (continued on next page)

|   | Local        |  |      | ocal      |                                  |
|---|--------------|--|------|-----------|----------------------------------|
|   | Sales Tax    |  |      | s Tax     |                                  |
| District                                | (a,b)        | District                                   | (a   | ,b)       | District                         |
| (continued from previous page)          |              |  |      |           |                                  |
| Transportation Develop. Districts (Cont | inued)       | Transportation Develop. Districts (Continu | ied) |           | School Districts                 |
| Ozark Centre TDD                        | \$ 1,061,679 | Stardust Mung Diamond TDD                  | \$   | (e)       | Cameron R-1 School District      |
| Park Hills TDD                          | (e)          | Station Plaza TDD                          |      | 35,611    | Center School District           |
| Park Plaza TDD                          | (e)          | Stone Ridge TDD                            |      | 491,021   | Columbia Board of Education      |
| Parkville Commons TDD                   | 403,407      | Strother Interchange TDD                   |      | 222,710   | Jefferson City School District   |
| Pershall Road TDD                       | (e)          | Toad Cove Complex TDD                      |      | (e)       | Kansas City School District      |
|   |              | Toad Cove Resort TDD                       |      | (e)       | Parkway School District          |
| Platte County MO S 1 TDD                | 1,440,150    | Tower TDD                                  |      | (e)       | Pattonville School District      |
| Platte County MO S II TDD               | 338,871      | Town and Country Cross TDD                 |      | 514,252   | Rockwood School District         |
| Platte Valley Plaza TDD                 | 16,885       | Town and Country Village TDD               |      | (e)       | Springfield R-12 School District |
| Poplar Bluff Conference Center TDD      | (e)          | Tremont Square TDD                         |      | 167,517   | University City School Districts |
| Poplar Bluff Regional TDD               | 3,352,787    | 1  |      | ,         | , ,                              |
| 1 0                                     |              | Truman Boulevard TDD                       |      | (e)       |                                  |
| Prewitt Point TDD                       | 770,823      | Truman's Marketplace TDD                   |      | 73,531    | Total School Districts:          |
| Railway Exchange Building TDD           | 5,845        | Tuileries Plaza TDD                        |      | 280,664   | (Total Memorandum Only)          |
| Raintree Lake Village TDD               | 51,275       | University Place TDD                       |      | (e)       | ×                                |
| Raintree North TDD                      | 180,850      | US Hwy 36 Int 72 Corr TDD                  |      | 3,321,689 |                                  |
| Raytown Highway 350 TDD                 | (e)          |  |      |           |                                  |
| , , ,                                   |              | US Hwy 50/63 Cityview TDD                  |      | (e)       |                                  |
| Residence Inn St. Louis Downtown TDD    | (e)          | US Hwy 65 Truman Dam TDD                   |      | 214,238   |                                  |
| Ridgecrest TDD                          | (e)          | Washington Avenue TDD                      |      | (e)       |                                  |
| Rock Bridge Center TDD                  | 329,626      | Wentzville TDD                             |      | 454,802   |                                  |
| Salt Lick Road TDD                      | 219,653      | Wentzville II TDD                          |      | 99,864    |                                  |
| Seven Trails Drive TDD                  | (e)          |  |      |           |                                  |
|   |              | Wentzville III TDD                         |      | 145,577   |                                  |
| Shoppe's at Cross Keys TDD              | 695,477      | Wentzville Parkway 1 TDD                   |      | 186,252   |                                  |
| Shoppe's at Hilltop TDD                 | (e)          | Winghaven TDD                              |      | 183,034   |                                  |
| Shoppe's at Stadium TDD                 | 767,724      |  |      |           |                                  |
| Shoppe's Old Webster TDD                | 26,084       |  |      |           |                                  |
| Southtown TDD                           | 145,410      | Total Transportation Develop. Districts:   | \$ 7 | 0,078,192 |                                  |
|   |              | (Total Memorandum Only)                    |      |           |                                  |
| South Manchester TDD                    | 121,940      |  |      |           |                                  |
| St. Charles Riverfront TDD              | 279,278      |  |      |           |                                  |
| St. Charles Rock Road TDD               | 434,676      |  |      |           |                                  |
| St. Cyr Road TDD                        | (e)          |  |      |           |                                  |
| St. John Crossing TDD                   | 65,169       |  |      |           |                                  |
| St. John's Church Road TDD              | 762,412      |  |      |           |                                  |
| St. Joseph Gateway TDD                  | (e)          |  |      |           |                                  |
| St. Louis Convention Center Hotel TDD   | 412,273      |  |      |           |                                  |
| St. Louis Food Hub TDD                  | (e)          |  |      |           |                                  |
| Stadium Corridor A TDD                  | 325,322      |  |      |           |                                  |

See page 82 for an explanation of footnote references.

| <br>County<br>Stock (b,d)                                    |
|--|
| \$<br>65,461<br>298,844<br>461,467<br>3,355,910<br>1,224,636 |
| 1,108,500<br>241,537<br>64,681<br>470,184<br>4,102           |
| \$   |

7,295,322

|                                 | Local      | Local<br>Option | Total                |  | Local<br>Sales Tax   | Local<br>Option | Total                |
|---------------------------------|------------|-----------------|----------------------|--|----------------------|-----------------|----------------------|
| District                        | Sales Tax  | Use Tax         | (Memorandum<br>Only) | District   | Sales Tax<br>(a,b,e) | Use Tax         | (Memorandum<br>Only) |
| (continued from previous page)  | (a,b,e)    | (b,c,e)         | Only)                | District   | (a,D,e)              | (b,c,e)         | Only)                |
| (continued from previous page)  |            |                 |                      |  |                      |                 |                      |
| Community Improvement Districts |            |                 |                      | Community Improvement Districts (Continued           | 1)                   |                 |                      |
| 58 Highway Regional Market CID  | \$ 131,149 | 3,499           | 134,648              | Business Loop CID                                    | \$ 20,292            | 7               | 20,299               |
| 63 Bypass CID                   | 51,837     | 838             | 52,675               | Capital Mall CID                                     | 767,810              | 5,574           | 773,384              |
| 210 Highway CID                 | 238,870    |                 | 238,870              | Carrie Ave CID                                       | (e)                  | ,               | 0                    |
| 212 S. Grand CID                | (e)        | (e)             | 0                    | Chambers West Florissant CID                         | 56,013               | 207             | 56,220               |
| 620 Market CID                  | (e)<br>(e) | (e)             | ů<br>0               | Cheshire Annex CID                                   | (e)                  | (e)             | 0                    |
|                                 |            |                 |                      |  |                      |                 |                      |
| 840 E Taylor CID                | (e)        | (e)             | 0                    | Cheshire CID   | 41,724               | 392             | 42,116               |
| 901 South 291 CID               | (e)        | (e)             | 0                    | Chesterfield Blue Valley                             | 1,318,913            | 11,583          | 1,330,496            |
| 10100 Watson Road CID           | (e)        |                 | 0                    | Chouteau Crossing CID                                | (e)                  | (e)             | 0                    |
| 10700 Pear Tree Lane CID        | 220,946    | 638             | 221,584              | City Hospital Powerhouse                             | (e)                  |                 | 0                    |
| 1100 Washington Ave CID         | (e)        |                 | 0                    | City Hospital RPA2 CID 1                             | (e)                  | (e)             | 0                    |
|                                 |            |                 |                      |  |                      |                 |                      |
| 1133 Washington Ave CID         | (e)        | (e)             | 0                    | College Station CID                                  | 23,798               |                 | 23,798               |
| 1201 Washington CID             | 9,341      | 2,361           | 11,702               | Colonial Marketplace CID                             | 295,194              |                 | 295,194              |
| 1225 Washington CID             | 77,495     | 144             | 77,639               | Commercial St CID                                    | 39,263               | 234             | 39,497               |
| 1601 S. Jefferson CID           | 35,175     | 34              | 35,209               | Cook Crossings CID                                   | (e)                  |                 | 0                    |
| 1831/2000 Sidney Street         | (e)        | (e)             | 0                    | Cozens MLK Grand CID                                 | 41,098               | 2,045           | 43,143               |
| 2017 Chouteau CID               | 55,336     | 782             | 56,118               | Crackerneck Center CID                               | (e)                  |                 | 0                    |
| 2317 Belt CID                   |            | 102             | 0                    | Crestwood Square CID                                 | 79,183               | 1,247           | 80,430               |
| 2350 South Grand CID            | (e)<br>(e) | (e)             | 0                    | Crossroads Shopping Center CID                       | 88,327               | 862             | 89,189               |
| 4840 CID                        |            |                 | 0                    | Crowne Plaza CID                                     |                      | 002             | 0,109                |
| 5050 Main CID                   | (e)<br>(e) | (e)<br>(e)      | 0                    | Cupples Station Blding 9                             | (e)<br>(e)           | (e)             | 0                    |
|                                 |            |                 | 0                    | Supples station biang y                              |                      | (0)             | 0                    |
| 8750 Manchester Road CID        | 53,321     | 3,042           | 56,363               | CWE Business CID                                     | 900,318              | 2,456           | 902,774              |
| Adie/St. Charles Rock Road CID  | (e)        | (e)             | 0                    | Daniele CID  | (e)                  | (e)             | 0                    |
| Airport Plaza CID               | 64,566     |                 | 64,566               | Deer Creek Center CID                                | 217,087              | 524             | 217,611              |
| American Center CID             | 32,598     |                 | 32,598               | Delmar/Delcrest CID                                  | (e)                  |                 | 0                    |
| Antioch Center CID              | 436,280    |                 | 436,280              | Ditzler CID  | (e)                  | (e)             | 0                    |
| Ballpark Village CID            | 376,410    | 3,283           | 379,693              | Downtown CID   | 632,379              | 11,112          | 643,491              |
| Bear Creek CID                  | 366,407    | 5,205           | 366,407              | Downtown Cape Girardeau                              | 150,650              | 11,112          | 150,650              |
| Belleau CID                     |            | 2 0 0 0         | 41,185               | Downtown Excelsior SPGS                              |                      | 21              |                      |
|                                 | 37,363     | 3,822           |                      | Downtown Excelsior SPGS<br>Downtown Lee's Summit CID | 31,482               | 31              | 31,513               |
| Bethany 136 CID                 | 48,698     | 89              | 48,787               |  | 276,322              | 3,986           | 280,308              |
| Big Spring Plaza CID            | 55,194     | 2,672           | 57,866               | Downtown Springfield CID                             | 167,679              | 2,246           | 169,925              |
| Biltmore East CID               | 106,622    | 204             | 106,826              | Eagles Landing CID                                   | (e)                  | (e)             | 0                    |
| Black Mountain CID              | (e)        |                 | 0                    | East Ashland Plaza CID                               | (e)                  | (e)             | 0                    |
| Blue Jay Crossing CID           | 82,626     | 269             | 82,895               | East Hills CID                                       | 712,103              | 10,094          | 722,197              |
| Blue Parkway & Colbern Road     | (e)        |                 | 0                    | East Main & Highway 47 CID                           | 55,161               | 1,217           | 56,378               |
| Branson Hills Infra Fac CID     | 24,147     |                 | 24,147               | East Osage CID                                       | 152,894              | 1,129           | 154,023              |
| Brentwood Blvd/Clayton Rd       | (e)        | (e)             | 0                    | Ellisville Marketplace                               | (e)                  | (e)             | 0                    |
| Bridgeton NWP CID               | (c)<br>(e) | (C)             | 0                    | Ellsinore Herren Ave CID                             | (c)<br>(e)           |                 | 0                    |
| Bridgewood Plaza CID            | (c)<br>(e) |                 | 0                    | Elm and 370 CID                                      | 15,109               | 1,349           | 16,458               |
| Broadway Hotel CID              | 372,063    |                 | 372,063              | Elms Hotel CID                                       |                      |                 | 0                    |
| Brywood Centre CID              | 238,313    | 442             | 238,755              | Euclid South CID                                     | (e)<br>245,344       | (e)<br>432      | 245,776              |
| brywood Centre CHD              | 230,315    | 442             | 230,133              |  | 240,044              | 452             | 243,770              |

See page 82 for an explanation of footnote references.

|   | Local<br>Sales Tax | Local<br>Option<br>Use Tax | Total<br>(Memorandum |   | Local<br>Sales Tax | Local<br>Option<br>Use Tax | Total<br>(Memorandum |
|---|--------------------|----------------------------|----------------------|---|--------------------|----------------------------|----------------------|
| District                                    | (a,b)              | (b,c)                      | Only)                | District                                    | (a,b)              | (b,c)                      | Only)                |
| (continued from previous page)              |                    |                            |                      |   |                    |                            |                      |
| Community Improvement Districts (Continued) |                    |                            |                      | Community Improvement Districts (Continued) |                    |                            |                      |
| Eureka Pointe CID                           | \$ 53,096          |                            | 53,096               | Kelly Town Plaza CID                        | \$ 3,316           | 13                         | 3,329                |
| Flintlock Plaza CID                         | 136,278            | 214                        | 136,492              | Kenrick Plaza CID                           | 276,465            | 23,768                     | 300,233              |
| Flintlock Shoppes CID                       | 259,490            | 1,455                      | 260,945              | Lacledes Landing CID                        | 74,567             | 1,131                      | 75,698               |
| Flori Drive CID                             | (e)                | (e)                        | 0                    | Landing Mall CID                            | 101,327            | 321                        | 101,648              |
| Forsyth Associates CID                      | (e)                |                            | 0                    | Landing River Center CID                    | (e)                |                            | 0                    |
| Forum Plaza CID                             | 126,450            | 182                        | 126,632              | Langsford Plaza CID                         | 37,621             | 222                        | 37,843               |
| Fountain Lakes CID                          | (e)                | (e)                        | 0                    | Laurel CID                                  | (e)                |                            | 0                    |
| Fountain Lakes Comm Center                  | (e)                |                            | 0                    | Lebanon Marketplace CID                     | 24,759             |                            | 24,759               |
| Fountain Plaza CID                          | 267,120            | 4,088                      | 271,208              | Leerjak CID                                 | (e)                |                            | 0                    |
| Fountains CID                               | 46,593             |                            | 46,593               | Lemay CID                                   | 156,921            |                            | 156,921              |
| Foxwood Village CID                         | (e)                |                            | 0                    | Liberty Commons CID                         | 71,796             |                            | 71,796               |
| Georgian Square CID                         | (e)                | (e)                        | 0                    | Liberty Corners CID                         | 254,522            | 476                        | 254,998              |
| Grain Valley Marketplace                    | (e)                | (e)                        | 0                    | Liberty Triangle CID                        | 823,613            | 7,743                      | 831,356              |
| Grant Center CID                            | 42,302             | 457                        | 42,759               | Liberty Tri Shop Center CID                 | 203,148            | 1,315                      | 204,463              |
| Greenview CID                               | 24,283             |                            | 24,283               | Lincoln Crossing CID                        | 78,450             | 2,628                      | 81,078               |
| Grove CID                                   | 232,739            | 2,231                      | 234,970              | Logan Estates CID                           |                    | (e)                        | 0                    |
| Hadley Township South 2 CID                 | (e)                |                            | 0                    | Loughborough Commons CID                    | 630,167            |                            | 630,167              |
| Hail Ridge CID                              | (e)                |                            | 0                    | Magnolia CID                                | (e)                | (e)                        | 0                    |
| Hampton/Berthold CID                        | (e)                |                            | 0                    | Manchester Ballas CID                       | 1,987,516          | 15,885                     | 2,003,401            |
| Hayti Ventures CID                          | (e)                | (e)                        | 0                    | Manchester Lindbergh SE CID                 | (e)                | (e)                        | 0                    |
| Hazelwood Commerce Center CID               | (e)                | (e)                        | 0                    | Maple Valley Plaza CID                      | (e)                | (e)                        | 0                    |
| High Ridge Commons CID                      | 698,693            |                            | 698,693              | Market at McKnight CID                      | 164,815            | 1,615                      | 166,430              |
| Highway 50 & Todd George CID                | 57,950             | 1,536                      | 59,486               | Mary Mart CID                               | 34,095             | 251                        | 34,346               |
| Highway 100 CID                             | (e)                | (e)                        | 0                    | Mayfair Plaza CID                           | 148,388            | 1,054                      | 149,442              |
| Highway 166 CID                             | (e)                |                            | 0                    | McCroskey Street CID                        | 40,915             | 805                        | 41,720               |
| Highway 350 CID                             | 566,407            | 5,955                      | 572,362              | McNutt Road Corridor CID                    | 407,336            |                            | 407,336              |
| Highway J and 17th Street CID               | (e)                |                            | 0                    | Meadowbrook Village CID                     | 53,255             | 28                         | 53,283               |
| Highlandville CID                           | (e)                |                            | 0                    | Metro N Square And Common                   | 136,565            | 1,674                      | 138,239              |
| Hilltop CID                                 | 1,193,744          |                            | 1,193,744            | Midwest Plaza CID                           | 13,019             |                            | 13,019               |
| Hilltop Village Center CID                  | 7,089              |                            | 7,089                | Mid Rivers Commons CID                      | (e)                | (e)                        | 0                    |
| Historic Downtown Branson CID               | 450,877            |                            | 450,877              | Miner Gateway CID                           | 50,605             | 723                        | 51,328               |
| Hope Valley CID                             | 60,360             | 789                        | 61,149               | Moberly Crossings CID                       | 26,021             | 205                        | 26,226               |
| I-470 Square CID                            | 294,827            |                            | 294,827              | Mountain Farm CID                           | (e)                | (e)                        | 0                    |
| Independence Avenue CID                     | 736,014            | 4,255                      | 740,269              | NWP CID                                     | (e)                |                            | 0                    |
| Independence Event Center CID               | 5,729,140          |                            | 5,729,140            | Noland Fashion Square CID                   | 14,008             | 5                          | 14,013               |
| James River Commons CID                     | 1,376,515          | 4,511                      | 1,381,026            | Noland Road CID                             | 1,333,540          |                            | 1,333,540            |
| Jennings Station Road CID                   | (e)                |                            | 0                    | North 763 CID                               | (e)                |                            | 0                    |
| Jeter Farm CID                              |                    | (e)                        | 0                    | North Broadway Carrie CID                   | (e)                | (e)                        | 0                    |
| Kansas Battlefield CID                      | 168,320            | 1,305                      | 169,625              | N County Festival Square                    | 202,701            | 547                        | 203,248              |
| Kearney West Side CID                       | 89,100             |                            | 89,100               | North Oak Village CID                       | 343,996            | 11,835                     | 355,831              |

See page 82 for an explanation of footnote references.

|   | Local<br>Sales Tax | Local<br>Option<br>Use Tax | Total<br>(Memorandum |   | Local<br>Sales Tax | Local<br>Option<br>Use Tax | Total<br>(Memorandum |
|---|--------------------|----------------------------|----------------------|---|--------------------|----------------------------|----------------------|
| District                                    | (a,b)              | (b,c)                      | Only)                | District                                    | (a,b)              | (b,c)                      | Only)                |
| (continued from previous page)              |                    |                            |                      | (continued from previous page)              |                    |                            |                      |
| Community Improvement Districts (Continued) |                    |                            |                      | Community Improvement Districts (Continued) |                    |                            |                      |
| North Oaks Plaza Shopping Center CID        | \$ 110,097         | 372                        | 110,469              | Shops at James River CID                    | \$ 136,347         |                            | 136,347              |
| Northmoor Associates CID                    | 19,579             | 704                        | 20,283               | Skelly CID                                  | 84,351             | 1,904                      | 86,255               |
| Northwest Area CID                          | 101,434            | 739                        | 102,173              | Soda Fountain Square CID                    | 33,797             | 233                        | 34,030               |
| Oak Barry CID                               | 349,174            | 3,230                      | 352,404              | South 160 CID                               | 127,263            |                            | 127,263              |
| Oaks at Woods Chapel CID                    | (e)                | (e)                        | 0                    | South 63 Corridor CID                       | 92,160             |                            | 92,160               |
| OHM Woodson Terrace Commu                   | (e)                | (e)                        | 0                    | South Grand CID                             | 128,129            | 566                        | 128,695              |
| Old Foundation CID                          | (e)                | (e)                        | 0                    | South Highway 67 CID                        | (e)                |                            | 0                    |
| Old Town Cottleville CID                    | 120,432            | 93                         | 120,525              | Southdale Center CIB                        | 46,455             | 1,329                      | 47,784               |
| Orpheum Theatre CID                         | (e)                |                            | 0                    | Southern Hills CID                          | 564,217            |                            | 564,217              |
| Osage Commercial Area CID                   | 115,301            | 344                        | 115,645              | Southtowne CID                              | 323,235            | 14,382                     | 337,617              |
| Ozora CID                                   | (e)                |                            | 0                    | St. Charles Rock Road CID                   | 153,321            | 3,042                      | 156,363              |
| Ozark Bar-B-Que CID                         | (e)                |                            | 0                    | St. Joseph Downtown CID                     | 86,277             |                            | 86,277               |
| Paddock Forest CID                          | 76,790             | 728                        | 77,518               | St. Louis Convention Center Hotel 3 CID     | 412,273            |                            | 412,273              |
| Park Pacific CID                            | (e)                | (e)                        | 0                    | Strafford Plaza CID                         | (e)                |                            | 0                    |
| Parkville Old Towne Market CID              | 53,502             | 823                        | 54,325               | Stoneybrooke CID                            | (e)                | (e)                        | 0                    |
| Peachtree CID                               | 7,305              | 1,169                      | 8,474                | SueMandy Drive 1 CID                        | (e)                | (e)                        | 0                    |
| Peach Tree CID                              | (e)                |                            | 0                    | SueMandy Drive 2 CID                        | (e)                | (e)                        | 0                    |
| Phoenix Center I CID                        | 344,264            |                            | 344,264              | SueMandy Mid Rivers CID                     | 1,085,992          | 12,630                     | 1,098,622            |
| Phoenix Center II CID                       | 462,675            |                            | 462,675              | Sullivan Marketplace CID                    | 25,176             | 200                        | 25,376               |
| Platte City Market CID                      | 158,974            | 127                        | 159,101              | Summit Fair CID                             | 702,051            |                            | 702,051              |
| Plattner CID                                | (e)                |                            | 0                    | Sunrise Beach Market Cntr                   | (e)                |                            | 0                    |
| Plaza at Noah's Ark CID                     | 299,126            | 1,444                      | 300,570              | Sunrise Farms CID                           | (e)                |                            | 0                    |
| Plaza East CID                              | 78,826             | 7                          | 78,833               | Syndicate Trust CID                         | (e)                |                            | 0                    |
| Plaza on Blvd Jennings CID                  | 200,568            | 834                        | 201,402              | Telegraph Crossing North                    | 50,373             | 464                        | 50,837               |
| Railway Exchange Building CID               | 27,542             | 882                        | 28,424               | The Commons CID                             | 24,881             |                            | 24,881               |
| Raintree 150 Center CID                     | 59,002             |                            | 59,002               | Tiffany Landing CID                         | (e)                |                            | 0                    |
| Raymore Galleria CID                        | 72,121             |                            | 72,121               | Toad Cove Complex CID                       | (e)                |                            | 0                    |
| Raytown Crossing Center CID                 | (e)                |                            | 0                    | Toad Cove Resort CID                        | (e)                |                            | 0                    |
| Raytown Square CID                          | 181,316            | 1,868                      | 183,184              | Tori Pines Commons CID                      | 2,521              | 3,483                      | 6,004                |
| Red Bridge CID                              | 84,877             | 761                        | 85,638               | Town and Country Village CID                | (e)                | (e)                        | 0                    |
| Richardson Crossing CID                     | 19,573             |                            | 19,573               | Town Plaza CID                              | 149,597            | 6,895                      | 156,492              |
| Ridgecrest CID                              | (e)                | (e)                        | 0                    | Troost Avenue CID                           | 244,912            | 1,991                      | 246,903              |
| Ritter Plaza CID                            | (e)                |                            | 0                    | Truman's Marketplace CID                    | 220,593            |                            | 220,593              |
| Riverfront Hotel CID                        | 496,840            | 8,307                      | 505,147              | Truman Road CID                             | 110,149            | 1,482                      | 111,631              |
| Rogers Plaza CID                            | (e)                |                            | 0                    | Truman Village CID                          |                    | 1,067                      | 1,067                |
| Rt. 141 Marshall Road CID                   | (e)                |                            | 0                    | Twin City Mall CID                          | 191,290            |                            | 191,290              |
| Sappington Square CID                       | (e)                |                            | 0                    | Union CID                                   | (e)                | (e)                        | 0                    |
| SCZ Development District Inc. CID           | (e)                |                            | 0                    | Union Station CID                           | 365,309            | 10,994                     | 376,303              |
| Shoppes at Kearney CID                      | 293,779            | 97                         | 293,876              | Veteran's Memorial Parkway CID              | (e)                |                            | 0                    |
| Shops on Blue Parkway CID                   | 130,540            | 1,163                      | 131,703              | Viaduct Commercial Area CID                 | 62,634             | 801                        | 63,435               |

See page 82 for an explanation of footnote references.

| District                              |    | Local<br>Sales Tax<br>(a,b) | Local<br>Option<br>Use Tax<br>(b,c) | Total<br>(Memorandum<br>Only) | District   | Local<br>Sales Tax<br>(a,b) | Local<br>Option<br>Use Tax<br>(b,c) | Total<br>(Memorandum<br>Only) |
|---------------------------------------|----|-----------------------------|-------------------------------------|-------------------------------|--|-----------------------------|-------------------------------------|-------------------------------|
| (continued from previous page)        |    |                             |                                     |                               |  |                             |                                     |                               |
| Victoria Crossings CID                | \$ | 6,839                       | 772                                 | 7,611                         | Martin City CDD  | \$<br>351,278               | 10,803                              | 362,081                       |
| Viking Conference Center CID          |    | 62,695                      | 8                                   | 62,703                        | Performing Arts CDD                                      | 218,939                     | 15,004                              | 233,943                       |
| Villages CID                          |    | 182,063                     | 3,416                               | 185,479                       | Residence Inn Downtown/St. Louis CDD                     | 57,157                      |                                     | 57,157                        |
| Vintage Plaza CID                     |    | 75,920                      | 627                                 | 76,547                        | Springdale CDD   | 34,417                      | 3,842                               | 38,259                        |
| Waldo CID                             |    | 611,239                     | 17,507                              | 628,746                       | St. Charles Riverfront CDD                               | 280,369                     | 52,369                              | 332,738                       |
| Ward Parkway Shop Center CID          |    | 1,464,183                   | 11,549                              | 1,475,732                     | Westport CDD   | <br>503,825                 | 2,126                               | 505,951                       |
| Waterbury Storm Water CID             |    | 25,152                      | 452                                 | 25,604                        |  |                             |                                     |                               |
| Watson-Laclede Station Road CID       |    | 39,716                      | 71                                  | 39,787                        |  |                             |                                     |                               |
| Wentzville Bluffs CID                 |    | 94,714                      | 2,618                               | 97,332                        | <b>Total Community Development Districts:</b>            | \$<br>3,589,226             | 178,899                             | 3,768,125                     |
| West Clay Extension CID               |    | 250,192                     |                                     | 250,192                       | (Totals Memorandum Only)                                 |                             |                                     |                               |
| West Pearce CID                       |    | (e)                         | (e)                                 | 0                             |  |                             |                                     |                               |
| Westgate CID                          |    | 45,572                      |                                     | 45,572                        | Port Improvement Districts                               |                             |                                     |                               |
| Wilson Creek Market Place CID         |    | (e)                         | (e)                                 | 0                             | Kansas City, MO District 1 PID                           | (e)                         | (e)                                 | 0                             |
| Windsor Place CID                     |    | 37,930                      | 551                                 | 38,481                        | Kansas City, MO District 2 PID                           | (e)                         | (e)                                 | 0                             |
| Y Highway Market Place                |    | (e)                         | (e)                                 | 0                             | St. Louis County PID                                     | <br>117,466                 |                                     | 117,466                       |
| Zumbehl Road/Hwy 94 CID               |    | 40,001                      | 3,144                               | 43,145                        | Total Port Improvement Districts:                        | \$<br>117,466               | 0                                   | 117,466                       |
|                                       |    |                             |                                     |                               | (Total Memorandum Only)                                  | <br>                        |                                     |                               |
| Total Community Improvement Districts |    |                             |                                     |                               |  |                             |                                     |                               |
| (Total Memoandum Only)                | \$ | 41,976,890                  | 303,938                             | 42,280,828                    |  |                             |                                     |                               |
| Community Development Districts       |    |                             |                                     |                               | District Totals by Tax Type:<br>(Totals Memorandum Only) |                             |                                     |                               |
| 3 Trails Village CDD                  | \$ |                             |                                     | 0                             |  |                             |                                     |                               |
| 39th Street CDD                       | ę  | (e)<br>169,949              | (e)<br>2,738                        | 172,687                       | Local Sales Tax:   |                             | \$                                  | 228,494,194                   |
| Branson Hills CDD                     |    | 942,874                     | 2,750                               | 942,874                       | Local Option Use Tax:                                    |                             | 4                                   | 482,837                       |
| Brookside CDD                         |    | 409,466                     | 14,517                              | 423,983                       | County Stock Tax:  |                             |                                     | 7,295,322                     |
| Bryan Road CDD                        |    | 23,323                      | 70                                  | 23,393                        | County Stock Tax.  |                             | -                                   | 1,273,322                     |
|                                       |    | 25,525                      | 70                                  | 25,575                        | District Totals:   |                             | \$                                  | 236,272,353                   |
| Caledonia CDD                         |    | 7,919                       | 8,343                               | 16,262                        |  |                             | •                                   |                               |
| Crossings CDD                         |    | 100,899                     | 3,725                               | 104,624                       |  |                             |                                     |                               |
| Grandview Crossing CDD                |    | 2,643                       | 17,842                              | 20,485                        |  |                             |                                     |                               |
| KC International Airport CDD          |    | 471,183                     | 43,612                              | 514,795                       |  |                             |                                     |                               |
| Lake Lotawana CDD                     |    | 14,985                      | 3,908                               | 18,893                        |  |                             |                                     |                               |

(a) See page 13 for a description of local sales tax.

(b) The total of tax distributions to counties, cities, and other local political subdivisions shown on the respective summaries will not equal tax collections shown on pages 5 through 8 and 13, because of a one to twelve month lag in distributions, investment interest, a 1 to 2 percent collection fee, and vehicle/driver and motor fuel fees that are not included in the tax collection schedules. These fee collections are shown on pages 25, 26, and 28 through 31.

(c) See page 13 for a description of local option use tax.

(d) See page 108 for a description of county stock insurance included in the Financial Institutions Tax Fund description.

(e) To preserve confidentiality, amounts are not reported because there are less than six taxpayers in the district.

### **Missouri Department of Revenue**

# Budgetary and Expenditure Comparison Schedules

Fiscal Year Ended June 30, 2016

The following schedules provide original and final appropriations and a comparison to actual expenditures. Also included are comparative Department expenditures by fund, budget subclass, division, and program specific distributions.



|  |                    | 2016                                  |                                 |               |                                 |                           | (in thousands of dollars) 2015  |                                 |            |   |  |
|--|--------------------|---------------------------------------|---------------------------------|---------------|---------------------------------|---------------------------|---------------------------------|---------------------------------|------------|---|--|
|  |                    | Original                              | Final                           | Governor's    | Actual                          | Lapsed                    | Original                        | Final                           | Governor's |   |  |
|  |                    | Appropriation                         | Appropriation                   | Reserve       | Expenditure                     | Balances                  | Appropriation                   | Appropriation                   | Reserve    | Е |  |
| GENERAL FUND (0101)  |                    |                                       |                                 |               |                                 |                           |                                 |                                 |            |   |  |
| Personal Service   | \$                 | 29,640                                | 29,665                          | 850           | 28,051                          | 764                       | 29,052                          | 29,052                          | 793        |   |  |
| Expense and Equipment  |                    | 5,011                                 | 4,986                           | 167           | 4,232                           | 587                       | 4,492                           | 4,492                           | 213        |   |  |
| Postage  |                    | 5,495                                 | 5,495                           | 155           | 5,340                           | 0                         | 5,736                           | 5,736                           | 172        |   |  |
| Tax Integrated System  |                    | 13,000                                | 13,000                          | 2,700         | 7,903                           | 2,397                     | 13,000                          | 13,000                          | 390        |   |  |
| Appropriated Tax Credits   |                    | 1,400                                 | 1,400                           | 42            | 363                             | 995                       |                                 |                                 |            |   |  |
| County Stock Insurance   |                    | 661                                   | 661                             |               | 114                             | 547                       | 661                             | 661                             |            |   |  |
| Debt Offset Tax Credits  |                    | 260                                   | 260                             |               | 69                              | 191                       | 260                             | 260                             |            |   |  |
| Emblem Use Fee Distribution  |                    | 1                                     | 1                               |               | 1                               | 0                         | 1                               | 1                               |            |   |  |
| Fees to Counties and Collection Agency Fees  |                    | 3,300                                 | 3,300                           |               | 2,926                           | 374                       | 3,165                           | 3,300                           |            |   |  |
| MoDEX  |                    | 250                                   | 250                             | 250           |                                 | 0                         |                                 |                                 |            |   |  |
| Payment of Dues to the Multistate Tax Commission   |                    | 212                                   | 212                             | 6             | 206                             | 0                         | 155                             | 155                             | 5          |   |  |
| Payment of Fees to Counties for Liens  |                    | 465                                   | 465                             |               | 275                             | 190                       | 465                             | 465                             |            |   |  |
| Refunds for Overpayment of Tax   |                    | 1,394,400 E                           | 1,414,400                       |               | 1,404,699                       | 9,701                     | 1,312,000 E                     | 1,312,000                       |            |   |  |
| General Fund Total   | \$                 | 1,454,095                             | 1,474,095                       | <b>4,</b> 170 | 1,454,179                       | 15,746                    | 1,368,987                       | 1,369,122                       | 1,573      |   |  |
| CHILD ENFORCEMENT COLLECTIONS FUR  | ND (0169           | ))                                    |                                 |               |                                 |                           |                                 |                                 |            |   |  |
| <b>CHILD ENFORCEMENT COLLECTIONS FU</b><br>Personal Service<br>Expense and Equipment   | <br>ND (0169<br>\$ | <b>)</b><br>26<br>2,090               | 26<br>2,090                     |               | 23<br>1,343                     | 3<br>747                  | 25<br>2,090                     | 25<br>2,090                     |            |   |  |
| Personal Service   |                    | 26                                    |                                 | 0             |                                 |                           |                                 |                                 | 0          |   |  |
| Personal Service<br>Expense and Equipment  | \$<br>             | 26<br>2,090                           | 2,090                           | 0             | 1,343                           | 747                       | 2,090                           | 2,090                           | 0          |   |  |
| Personal Service<br>Expense and Equipment<br>Child Enforcement Collections Fund Total  | \$<br>             | 26<br>2,090                           | 2,090                           | 0             | 1,343                           | 747                       | 2,090                           | 2,090                           | 0          |   |  |
| Personal Service<br>Expense and Equipment<br>Child Enforcement Collections Fund Total<br>CONSERVATION COMMISSION FUND (0609)   | \$<br>\$           | 26<br>2,090<br>2,116                  | 2,090<br>2,116                  | 0             | 1,343                           | 747                       | 2,090                           | 2,090<br>2,115                  | 0          |   |  |
| Personal Service<br>Expense and Equipment<br>Child Enforcement Collections Fund Total<br>CONSERVATION COMMISSION FUND (0609)<br>Personal Service   | \$<br>\$           | 26<br>2,090<br>2,116<br>566           | 2,090<br>2,116<br>566           | 0             | 1,343<br>1,366<br>563           | 747<br>750<br>3           | 2,090<br>2,115<br>563           | 2,090<br>2,115<br>563           | 0          |   |  |
| Personal Service<br>Expense and Equipment<br>Child Enforcement Collections Fund Total<br>CONSERVATION COMMISSION FUND (0609)<br>Personal Service<br>Expense and Equipment  | \$<br>\$           | 26<br>2,090<br>2,116<br>566           | 2,090<br>2,116<br>566           | 0             | 1,343<br>1,366<br>563           | 747<br>750<br>3<br>3      | 2,090<br>2,115<br>563           | 2,090<br>2,115<br>563           | 0          |   |  |
| Personal Service<br>Expense and Equipment<br>Child Enforcement Collections Fund Total<br>CONSERVATION COMMISSION FUND (0609)<br>Personal Service<br>Expense and Equipment<br>Postage                                       | \$<br>\$<br>\$     | 26<br>2,090<br>2,116<br>566<br>8<br>1 | 2,090<br>2,116<br>566<br>8<br>1 |               | 1,343<br>1,366<br>563<br>5<br>1 | 747<br>750<br>3<br>3<br>0 | 2,090<br>2,115<br>563<br>8<br>1 | 2,090<br>2,115<br>563<br>8<br>1 |            |   |  |
| Personal Service<br>Expense and Equipment<br>Child Enforcement Collections Fund Total<br>CONSERVATION COMMISSION FUND (0609)<br>Personal Service<br>Expense and Equipment<br>Postage<br>Conservation Commission Fund Total | \$<br>\$<br>\$     | 26<br>2,090<br>2,116<br>566<br>8<br>1 | 2,090<br>2,116<br>566<br>8<br>1 |               | 1,343<br>1,366<br>563<br>5<br>1 | 747<br>750<br>3<br>3<br>0 | 2,090<br>2,115<br>563<br>8<br>1 | 2,090<br>2,115<br>563<br>8<br>1 |            |   |  |

Appropriations designated with an "E" represent open-ended appropriations.

| Actual      | Lapsed   |
|-------------|----------|
| Expenditure | Balances |
|             |          |
|             |          |
|             |          |
| 27,988      | 271      |
| 3,711       | 568      |
| 5,562       | 2        |
| 8,293       | 4,317    |
| ,           | 0        |
| 103         | 558      |
| 66          | 194      |
| 1           | 0        |
| 2,952       | 348      |
| 2,952       | 0        |
| 150         | 0        |
| 263         | 202      |
| 1,222,501   | 89,499   |
| 1,222,301   | 69,499   |
| 1,271,590   | 95,959   |
|             |          |
|             |          |
|             |          |
|             |          |
| 25          | 0        |
| 1,332       | 758      |
|             |          |
| 1,357       | 758      |
|             |          |
|             |          |
|             |          |
|             |          |
| 563         | 0        |
|             | 8        |
| 1           | 0        |
|             |          |
| 564         | 8        |
|             |          |
|             |          |
|             |          |
|             |          |
| 823         | 341      |
|             |          |
| 823         | 341      |
| 025         | 541      |

|  |                           |                        | 2017                          | (in thousands         | s of dollars)      |                           | 2045                   |                               |   |
|--|---------------------------|------------------------|-------------------------------|-----------------------|--------------------|---------------------------|------------------------|-------------------------------|---|
|  | Original<br>Appropriation | Final<br>Appropriation | 2016<br>Governor's<br>Reserve | Actual<br>Expenditure | Lapsed<br>Balances | Original<br>Appropriation | Final<br>Appropriation | 2015<br>Governor's<br>Reserve | E |
| (continued from previous page)<br>DEPARTMENT OF REVENUE FEDERAL FUNI     | D (0132)                  |                        |                               |                       |                    |                           |                        |                               |   |
| Personal Service<br>Expense and Equipment                                | \$ 264<br>                | 264<br>3,842           |                               | 140<br>2,393          | 124<br>1,449       | 263<br>3,842              | 263<br>3,842           |                               |   |
| Department of Revenue Federal Fund Total                                 | \$4,106                   | 4,106                  | 0                             | 2,533                 | 1,573              | 4,105                     | 4,105                  | 0                             |   |
| DEPARTMENT OF REVENUE SPECIALTY PLA                                      | TE FUND (0775)            |                        |                               |                       |                    |                           |                        |                               |   |
| Personal Service<br>Expense and Equipment<br>Refunds of Specialty Plates | \$ 7<br>10<br>5           | 7<br>10<br>6           |                               | 5                     | 7<br>10<br>1       | 7<br>10<br>5              | 7<br>10<br>5           |                               |   |
| Department of Revenue Specialty Plate Fund Total                         | \$22                      | 23                     | 0                             | 5                     | 18                 | 22                        | 22                     | 0                             |   |
| FAIR SHARE FUND (0687)   |                           |                        |                               |                       |                    |                           |                        |                               |   |
| Refunds of Tobacco and Cigarette Tax                                     | \$11                      | 11                     |                               | 4                     | 7                  | 11                        | 11                     |                               |   |
| Fair Share Fund Total  | \$11                      | 11                     | 0                             | 4                     | 7                  | 11                        | 11                     | 0                             |   |
| FEDERAL AND OTHER FUNDS (0285, 0286, 0569                                | 2)                        |                        |                               |                       |                    |                           |                        |                               |   |
| Refunds of Taxes and Fees Credited to Federal and Other Funds            | \$ <u>40</u>              | 39                     |                               |                       | 39                 | 40                        | 40                     |                               |   |
| Federal and Other Funds Total  | \$40                      | 39                     | 0                             | 0                     | 39                 | 40                        | 40                     | 0                             |   |
| HEALTH INITIATIVES FUND (0275)   |                           |                        |                               |                       |                    |                           |                        |                               |   |
| Personal Service<br>Expense and Equipment<br>Postage                     | \$ 52<br>4<br>5           | 52<br>4<br>5           | 2                             | 49<br>3<br>5          | 1<br>1<br>0        | 52<br>4<br>5              | 52<br>4<br>5           | 2                             |   |
| Refunds of Tobacco and Cigarette Tax                                     | 125                       | 125                    |                               | 7                     | 118                | 25                        | 125                    |                               |   |
| Health Initiatives Fund Total  | \$ 186                    | 186                    | 2                             | 64                    | 120                | 86                        | 186                    | 2                             |   |
|  |                           |                        |                               |                       |                    |                           |                        |                               |   |

Appropriations designated with an "E" represent open-ended appropriations.

| Actual      | Lapsed   |
|-------------|----------|
| Expenditure | Balances |
|             |          |
|             |          |
|             |          |
|             |          |
| 115         | 148      |
| 2,389       | 1,453    |
| 2 504       | 1 601    |
| 2,504       | 1,601    |
|             |          |
|             |          |
|             |          |
|             | 7        |
|             | 10       |
| 5           | 0        |
|             |          |
| 5           | 17       |
|             |          |
|             |          |
|             |          |
|             |          |
| 4           | 7        |
| 4           | 7        |
| 7           | 1        |
|             |          |
|             |          |
|             |          |
|             |          |
|             | 40       |
|             |          |
| 0           | 40       |
|             |          |
|             |          |
|             |          |
|             |          |
| 49          | 1        |
| _           | 4        |
| 5           | 0        |
| 8           | 117      |
| 60          | 122      |
| 62          | 122      |

|  |            |                          |                        | 2016                  |                       | (in thousand       | ls of dollars)            |                        | 2015                 |
|--|------------|--------------------------|------------------------|-----------------------|-----------------------|--------------------|---------------------------|------------------------|----------------------|
|  | Α          | Original<br>ppropriation | Final<br>Appropriation | Governor's<br>Reserve | Actual<br>Expenditure | Lapsed<br>Balances | Original<br>Appropriation | Final<br>Appropriation | Governor's Reserve E |
| (continued from previous page)<br>INCOME TAX DESIGNATIONS (0700-0716, 09 | 915, 0987) |                          |                        |                       |                       |                    |                           |                        |                      |
| Income Tax Designations Distributions                                    | \$         | 50                       | 50                     |                       | 36                    | 14                 | 50                        | 50                     |                      |
| Income Tax Designations Fund Total                                       | \$         | 50                       | 50                     | 0                     | 36                    | 14                 | 50                        | 50                     | 0                    |
| MOTOR FUEL TAX FUND (0673, 0952)   |            |                          |                        |                       |                       |                    |                           |                        |                      |
| Refunds for Aviation Trust Fund  | \$         | 50                       | 50                     |                       | 6                     | 44                 | 50                        | 50                     |                      |
| Distributions of Funds Accruing<br>to the Motor Fuel Tax Fund            |            | 188,000                  | 188,000                |                       | 185,676               | 2,324              | 188,000                   | 188,000                |                      |
| Motor Fuel Tax Fund Total  | \$         | 188,050                  | 188,050                | 0                     | 185,682               | 2,368              | 188,050                   | 188,050                | 0                    |
| MOTOR VEHICLE COMMISSION FUND (05  | 588)       |                          |                        |                       |                       |                    |                           |                        |                      |
| Personal Service   | \$         | 648                      | 648                    |                       | 522                   | 126                | 644                       | 644                    |                      |
| Expense and Equipment<br>Postage   |            | 274<br>44                | 274<br>44              |                       | 215<br>44             | 59<br>0            | 274<br>44                 | 274<br>44              |                      |
| Refunds of Fees Credited to Motor Vehicle<br>Commission Fund             |            | 5                        | 5                      |                       | 4                     | 1                  | 5                         | 5                      |                      |
| Motor Vehicle Commission Fund Total                                      | \$         | 971                      | 971                    | 0                     | 785                   | 186                | 967                       | 967                    | 0                    |
| PETROLEUM INSPECTION FUND (0662)   |            |                          |                        |                       |                       |                    |                           |                        |                      |
| Personal Service   | \$         | 34                       | 34                     |                       | 27                    | 7                  | 34                        | 34                     |                      |
| Expense and Equipment  |            | 3                        | 3                      |                       | 1                     | 2                  | 3                         | 3                      |                      |
| Petroleum Inspection Fund Total  | \$         | 37                       | 37                     | 0                     | 28                    | 9                  | 37                        | 37                     | 0                    |
| PETROLEUM STORAGE TANK<br>INSURANCE FUND (0585)                          |            |                          |                        |                       |                       |                    |                           |                        |                      |
| Personal Service<br>Expense and Equipment                                | \$         | 28<br>1                  | 28<br>1                |                       | 26                    | 2<br>1             | 28<br>1                   | 28<br>1                |                      |
| Petroleum Storage Tank Insurance Fund Total                              | \$         | 29                       | 29                     | 0                     | 26                    | 3                  | 29                        | 29                     | 0                    |
| 5  |            |                          |                        |                       |                       |                    |                           |                        |                      |

Appropriations designated with an "E" represent open-ended appropriations.

|   |         |  |  |                       |  | (in thousand                   | s of dollars)                                  |  |                       |   |
|---|---------|--|--|-----------------------|--|--------------------------------|--|--|-----------------------|---|
|   | _       |  |  | 2016                  |  |                                | ·  |  | 2015                  |   |
|   |         | Original<br>Appropriation                      | Final<br>Appropriation                     | Governor's<br>Reserve | Actual<br>Expenditure                    | Lapsed<br>Balances             | Original<br>Appropriation                      | Final<br>Appropriation                     | Governor's<br>Reserve | E |
| (continued from previous page)<br>STATE HIGHWAYS AND TRANSPORTATION<br>DEPARTMENT FUND (0644)   |         |  |  |                       |  |                                |  |  |                       |   |
| Personal Service<br>Expense and Equipment<br>Postage<br>Refunds of Any Tax or Fee Credited to State Highways<br>and Transportation Department Fund<br>Refunds of Motor Fuel Tax | \$<br>5 | 7,081<br>4,338<br>2,171<br>2,291 E<br>10,914 E | 7,081<br>4,338<br>2,171<br>2,291<br>10,914 | 193<br>150<br>65      | 6,841<br>4,049<br>2,106<br>448<br>10,047 | 47<br>139<br>0<br>1,843<br>867 | 7,018<br>4,310<br>2,287<br>2,291 E<br>10,914 E | 7,018<br>4,310<br>2,287<br>2,291<br>10,914 | 192<br>149<br>69      |   |
| State Highways and Transportation<br>Department Fund Total  | \$      | 26,795   | 26,795                                     | 408                   | 23,491                                   | 2,896                          | 26,820   | 26,820                                     | 410                   |   |
| STATE SCHOOL MONEY FUND (0616)  |         |  |  |                       |  |                                |  |  |                       |   |
| Refunds of Tobacco and Cigarette Tax  | \$      | 25   | 25   |                       | 9  | 16                             | 25   | 25   |                       |   |
| State School Money Fund Total   | \$      | 25   | 25   | 0                     | 9  | 16                             | 25   | 25   | 0                     |   |
| TOBACCO CONTROL ENFORCEMENT (0984   | )       |  |  |                       |  |                                |  |  |                       |   |
| Personal Service<br>Expense and Equipment   | \$      | 41<br>3  | 41<br>3                                    |                       |  | 41<br>3                        | 41   | 41<br>3                                    |                       |   |
| Tobacco Control Enforcement Fund Total  | \$      | 44   | 44   | 0                     | 0  | 44                             | 44   | 44   | 0                     |   |
| WORKERS' COMPENSATION FUND (0652)   |         |  |  |                       |  |                                |  |  |                       |   |
| Refunds - Overpayment and Errors of the<br>Workers' Compensation Fund   | \$      | 2,000  | 2,000                                      |                       | 309                                      | 1,691                          | 2,000  | 2,000                                      |                       |   |
| Workers' Compensation Fund Total  | \$      | 2,000  | 2,000                                      | 0                     | 309                                      | 1,691                          | 2,000  | 2,000                                      | 0                     |   |
| TOTAL BUDGETED<br>GOVERNMENTAL FUNDS  | \$      | 1,680,316                                      | 1,700,316                                  | 4,580                 | 1,669,993                                | 25,743                         | 1,595,124                                      | 1,595,359                                  | 1,985                 |   |

Appropriations designated with an "E" represent open-ended appropriations.

| Actual      | Lapsed   |
|-------------|----------|
| Expenditure | Balances |
|             |          |
|             |          |
|             |          |
|             |          |
|             |          |
| 6,749       | 77       |
| 4,011       | 150      |
| 2,218       | 0        |
|             |          |
| 404         | 1,887    |
| 10,578      | 336      |
|             |          |
| 23,960      | 2,450    |
|             |          |
|             |          |
|             |          |
|             |          |
| 9           | 16       |
|             |          |
| 9           | 16       |
|             |          |
|             |          |
|             |          |
|             |          |
|             | 41       |
|             | 3        |
|             |          |
| 0           | 44       |
|             |          |
|             |          |
|             |          |
|             |          |
|             |          |
| 118         | 1,882    |
| <b>.</b>    |          |
| 118         | 1,882    |
|             |          |
|             |          |
|             |          |
| 1,486,959   | 106,415  |
|             |          |

#### DEPARTMENT OF REVENUE EXPENSE AND EQUIPMENT EXPENDITURES BY SUBCLASS FOR THE LAST TEN FISCAL YEARS (2007 - 2016)

|                                     | 2016<br>(b) | 2015<br>(b) | 2014<br>(b) | 2013<br>(b) | 2012   | 2011   | 2010   | 2009   | 2008   | 2007<br>(a) |
|-------------------------------------|-------------|-------------|-------------|-------------|--------|--------|--------|--------|--------|-------------|
| Travel                              | \$ 197      | 197         | 195         | 177         | 211    | 185    | 233    | 261    | 289    | 303         |
| Fuel and Utilities                  |             |             |             |             |        |        |        |        |        |             |
| Supplies                            | 12,506      | 12,059      | 11,765      | 11,155      | 10,793 | 12,342 | 11,040 | 9,542  | 10,392 | 9,699       |
| Professional Development            | 396         | 340         | 319         | 363         | 315    | 278    | 267    | 287    | 287    | 314         |
| Communication Services and Supplies | 710         | 700         | 718         | 664         | 719    | 659    | 636    | 714    | 648    | 632         |
| Professional Services               | 16,298      | 16,273      | 34,392      | 22,036      | 9,389  | 9,445  | 8,830  | 14,953 | 15,650 | 11,933      |
| Maintenance and Repair Services     | 287         | 281         | 236         | 594         | 481    | 432    | 446    | 568    | 317    | 361         |
| Janitorial Services                 |             |             |             |             |        |        |        |        | 1      | 1           |
| Computer Equipment                  | 258         | 53          | 283         | 317         | 126    | 342    | 85     | 98     | 1,155  | 1,182       |
| Office Equipment                    | 118         | 298         | 453         | 77          | 99     | 209    | 44     | 141    | 508    | 601         |
| Other Equipment                     | 265         | 779         | 491         | 140         | 285    | 57     | 48     | 41     | 598    | 280         |
| Property\Lease\Rental               | 6           | 11          | 11          | 17          | 31     | 19     | 106    | 18     | 74     | 35          |
| Other Expenses                      | 6           | 5           | 4           | 4           | 10     | 7      | 7      | 7      | 26     | 43          |
| Total                               | \$ 31,047   | 30,996      | 48,867      | 35,544      | 22,459 | 23,975 | 21,742 | 26,630 | 29,945 | 25,384      |

(in thousands of dollars)

(a) In Fiscal Year 2007, the Department's information technology staff was consolidated with the Office of Administration. Personal service and expense and equipment were transferred to the Office of Administration

(b) The Department's Taxation Division expended \$12 million in Fiscal Year 2013, \$26 million in Fiscal Year 2014, \$8 million in Fiscal Year 2015, and \$8 million in Fiscal Year 2016 for an integrated tax system.

#### DEPARTMENT OF REVENUE GENERAL GOVERNMENTAL EXPENDITURES BY DIVISION FOR FISCAL YEARS 2010-2016

|   | (in thousands of dollars) |        |            |            |        |        |            |                    |  |
|---|---------------------------|--------|------------|------------|--------|--------|------------|--------------------|--|
|   | 2016                      | 2015   | 2014       | 2013       | 2012   | 2011   | 2010       | 2007 -<br>2009 (a) |  |
| Administration Division (b)   |                           |        |            |            |        |        |            |                    |  |
| Personal Service  | \$<br>3,340               | 3,338  | 3,234      | 3,507      | 3,431  | 3,743  | 4,040      |                    |  |
| Expense and Equipment   | 11,568                    | 11,900 | 11,499     | 11,712     | 10,968 | 12,162 | 10,878     |                    |  |
| Total   | \$<br>14,908              | 15,238 | 14,733     | 15,219     | 14,399 | 15,905 | 14,918     |                    |  |
| Legal Services Division (b)   |                           |        |            |            |        |        |            |                    |  |
| Personal Service  | \$<br>3,953               | 3,814  | 3,755      | 3,718      | 3,646  | 3,719  | 3,787      |                    |  |
| Expense and Equipment   | 326                       | 334    | 406        | 403        | 381    | 358    | 331        |                    |  |
| Total   | \$<br>4,279               | 4,148  | 4,161      | 4,121      | 4,027  | 4,077  | 4,118      |                    |  |
| Motor Vehicle and Driver Licensing Division (b)                         |                           |        |            |            |        |        |            |                    |  |
| Personal Service  | \$<br>8,473               | 8,484  | 8,174      | 8,812      | 8,081  | 8,317  | 8,878      |                    |  |
| Expense and Equipment   | 5,869                     | 5,592  | 5,889      | 6,399      | 5,823  | 6,213  | 5,782      |                    |  |
| Total   | \$<br>14,342              | 14,076 | 14,063     | 15,211     | 13,904 | 14,530 | 14,660     |                    |  |
| Taxation Division (b)   |                           |        |            |            |        |        |            |                    |  |
| Personal Service  | \$<br>20,478              | 20,400 | 21,465     | 20,617     | 20,912 | 20,562 | 20,532     |                    |  |
| Expense and Equipment   | 1,974                     | 1,511  | 1,592      | 1,551      | 2,008  | 2,365  | 1,961      |                    |  |
| Tax Integrated System   | 7,903                     | 8,293  | 25,835     | 12,000     |        |        |            |                    |  |
| Fees to Counties and Collection Agency Fees                             | 2,926                     | 2,952  | 3,223      | 3,065      | 2,693  | 2,343  | 2,415      |                    |  |
| Payment of Fees to Counties for Liens<br>Multistate Tax Commission Dues | 275                       | 264    | 273<br>150 | 264<br>150 | 428    | 376    | 225<br>150 |                    |  |
| Mulustate Tax Commission Dues   | 206                       | 150    | 150        | 150        | 158    | 158    | 150        |                    |  |
| Total   | \$<br>33,762              | 33,570 | 52,538     | 37,647     | 26,199 | 25,804 | 25,283     |                    |  |
| Total Personal Service  | \$<br>36,244              | 36,036 | 36,628     | 36,654     | 36,070 | 36,341 | 37,237     |                    |  |
| Total Expense and Equipment   | 31,047                    | 30,996 | 48,867     | 35,544     | 22,459 | 23,975 | 21,742     |                    |  |
| TOTAL EXPENDITURES  | \$<br>67,291              | 67,032 | 85,495     | 72,198     | 58,529 | 60,316 | 58,979     |                    |  |

(a) Effective July 1, 2005 (beginning of Fiscal Year 2006), the Department underwent a major reorganization. The organizational expenditures for Fiscal Year 2007-2009 are shown on page 89.

(b) Effective July 1, 2009 (beginning of Fiscal Year 2010), the Department reorganized. The Divisions of Taxation and Motor Vehicle and Driver Licensing were re-established and bureaus moved between or from the Administration and Legal Divisions to other divisions.

#### DEPARTMENT OF REVENUE GENERAL GOVERNMENTAL EXPENDITURES BY DIVISION FOR FISCAL YEARS (2007-2009)

|  | (in th       |        |          |
|--|--------------|--------|----------|
| (a)  | 2009         | 2008   | 2007 (b) |
| Customer Services Division                         | <br>         |        |          |
| Personal Service                                   |              |        |          |
| Taxation   | \$<br>13,713 | 13,523 | 13,404   |
| Motor Vehicle, Driver License, Customer Assistance | 10,708       | 10,213 | 11,034   |
| Expense and Equipment                              |              |        |          |
| Taxation   | 1,991        | 2,547  | 8,207    |
| Motor Vehicle, Driver License, Customer Assistance | 7,251        | 9,747  | 6,889    |
| Fees to Counties and Collection Agency Fees        | 3,928        | 3,380  | 2,717    |
| Payment of Fees to Counties for Liens              | 186          | 192    | 173      |
| Contingency Payments                               |              |        |          |
| Tax Data Matching                                  |              |        |          |
| Payment of Dues to the Multistate Tax Commission   | 158          | 163    | 163      |
| Total  | \$<br>37,935 | 39,765 | 42,587   |
| Fiscal Services Division                           |              |        |          |
| Personal Service                                   | \$<br>9,750  | 9,026  | 9,671    |
| Expense and Equipment (c)                          | 12,827       | 13,619 | 6,894    |
| Total  | \$<br>22,577 | 22,645 | 16,565   |
| Legal Services Division                            |              |        |          |
| Personal Service                                   | \$<br>4,453  | 4,456  | 4,299    |
| Expense and Equipment                              | 289          | 297    | 341      |
| Total  | \$<br>4,742  | 4,753  | 4,640    |
| Total Personal Service                             | \$<br>38,624 | 37,218 | 38,408   |
| Total Expense and Equipment                        | <br>26,630   | 29,945 | 25,384   |
| TOTAL EXPENDITURES                                 | \$<br>65,254 | 67,163 | 63,792   |

(a) Effective July 1, 2005 (beginning of Fiscal Year 2006), the Department underwent a major reorganization. Fiscal Years 2010 through 2016 divisional expenditures are shown on page 88.

(b) In Fiscal Year 2007, the Department's information technology staff was consolidated with the Office of Administration. Personal service and expense and equipment funds were transferred to the Office of Administration.

(c) In Fiscal Years 2008 and 2009, the Division of Fiscal Services incurred the Child Support Enforcement expenses that were previously reported by the Taxation Bureau.

#### DEPARTMENT OF REVENUE GENERAL GOVERNMENTAL EXPENDITURES BY FUND (PERSONAL SERVICE AND EXPENSE AND EQUIPMENT) FOR THE LAST TEN FISCAL YEARS (2007 - 2016)

|   | -  | (in thousands of dollars) |          |          |          |        |        |        |        |    |  |  |
|---|----|---------------------------|----------|----------|----------|--------|--------|--------|--------|----|--|--|
|   |    | 2016 (b)                  | 2015 (b) | 2014 (b) | 2013 (b) | 2012   | 2011   | 2010   | 2009   | 20 |  |  |
| General Fund (0101)   | \$ | 48,933                    | 48,921   | 66,960   | 52,674   | 40,672 | 41,408 | 39,756 | 45,497 |    |  |  |
| Child Support Enforcement<br>Collections Fund (0169)                |    | 1,366                     | 1,357    | 1,494    | 1,753    | 1,812  | 1,811  | 1,820  | 1,929  |    |  |  |
| Conservation Commission Fund (0609)                                 |    | 569                       | 564      | 534      | 508      | 531    | 500    | 544    | 553    |    |  |  |
| Department of Revenue<br>Federal Fund (0132)                        |    | 2,533                     | 2,503    | 2,846    | 4,271    | 3,521  | 3,611  | 3,331  | 3,675  |    |  |  |
| Department of Revenue<br>Information Fund (0619)                    |    |                           |          |          | 6        |        | 682    | 798    | 773    |    |  |  |
| Department of Revenue<br>Specialty Plate (0775)                     |    |                           |          |          | 2        |        |        |        | 4      |    |  |  |
| Division of Aging-Elderly Home<br>Delivered Meals Trust Fund (0296) |    |                           |          |          | 9        |        | 12     | 12     | 12     |    |  |  |
| Federal Budget Stabilization (2000)                                 |    |                           |          |          |          |        |        | 90     |        |    |  |  |
| Health Initiatives Fund (0275)                                      |    | 58                        | 54       | 50       | 50       | 64     | 56     | 54     | 52     |    |  |  |
| Motor Vehicle Commission Fund (0588)                                |    | 781                       | 605      | 397      | 458      | 370    | 691    | 773    | 1,112  |    |  |  |
| Petroleum Inspection Fund (0662)                                    |    | 29                        | 24       | 23       | 18       | 27     | 30     | 30     | 35     |    |  |  |
| Petroleum Storage Tank<br>Insurance Fund (0585)                     |    | 26                        | 26       | 24       | 25       | 23     | 26     | 25     | 25     |    |  |  |
| State Highways and Transportation<br>Department Fund (0644)         |    | 12,996                    | 12,978   | 13,153   | 12,394   | 11,509 | 11,489 | 11,746 | 11,587 |    |  |  |
| Tobacco Control Enforcement<br>Fund (984)                           |    |                           |          | 14       | 30       |        |        |        |        |    |  |  |
| Total   | \$ | 67,291                    | 67,032   | 85,495   | 72,198   | 58,529 | 60,316 | 58,979 | 65,254 | (  |  |  |

(a) In Fiscal Year 2007, the Department's information technology staff was consolidated with the Office of Administration. Personal service and expense and equipment funds were transferred to the Office of Administration.

(b) The Department's Taxation Division expended \$12 million in Fiscal Year 2013, \$26 million in Fiscal Year 2014, \$8 million in Fiscal Year 2015, and \$8 million in Fiscal Year 2016 for an integrated tax system.

| 2008   | 2007 (a) |
|--------|----------|
| 47,416 | 45,571   |
| 1,979  | 2,058    |
| 527    | 517      |
| 4,081  | 3,578    |
| 682    | 699      |
|        | 3        |
| 12     | 11       |
| 46     | 50       |
| 1,096  | 804      |
| 30     | 30       |
| 24     | 37       |
| 11,270 | 10,434   |
|        |          |
| 67,163 | 63,792   |

#### DEPARTMENT OF REVENUE PROGRAM SPECIFIC DISTRIBUTIONS FOR THE LAST TEN FISCAL YEARS (2007 - 2016)

|  | (in thousands of dollars) |           |           |           |           |           |           |           |           |           |
|--|---------------------------|-----------|-----------|-----------|-----------|-----------|-----------|-----------|-----------|-----------|
|  | 2016                      | 2015      | 2014      | 2013      | 2012      | 2011      | 2010      | 2009      | 2008      | 2007      |
| Refunds for Overpayment of Tax   | \$ 1,404,699              | 1,222,501 | 1,278,422 | 1,178,920 | 1,278,159 | 1,336,625 | 1,468,754 | 1,440,487 | 1,257,997 | 1,207,944 |
| Appropriated Tax Credits   | 363                       |           |           |           |           |           |           |           |           |           |
| County Stock Insurance Tax   | 114                       | 103       | 82        | 203       | 644       | 1,135     | 1,295     | 1,508     | 835       | 2,615     |
| Refunds for Aviation Trust Fund  | 6                         | 6         | 20        | 4         | 9         | 6         | 5         | 58        | 16        | 26        |
| Distribution of Funds Accruing<br>to the Motor Fuel Tax Fund                   | 185,676                   | 185,263   | 178,451   | 177,321   | 180,130   | 183,887   | 182,147   | 181,390   | 189,735   | 188,864   |
| Distribution of Income Tax Check-offs  | 36                        | 35        | 33        | 25        | 32        | 34        | 39        | 30        | 28        | 30        |
| Distribution of Homestead Preservation Tax Credit                              |                           |           |           |           |           | 774       | 2,489     | 91        | 1,056     | 2,953     |
| Refunds of Any Tax or Fee Credited to the<br>State Highways and Transportation |                           |           |           |           |           |           |           |           |           |           |
| Department Fund  | 448                       | 404       | 850       | 1,552     | 1,561     | 1,335     | 1,309     | 1,321     | 1,599     | 2,210     |
| Refunds of Tobacco and Cigarette Tax   | 20                        | 21        | 50        | 27        | 20        | 146       | 20        | 4         | 44        | 31        |
| Refunds of Motor Fuel Tax  | 10,047                    | 10,578    | 9,119     | 7,838     | 10,031    | 10,237    | 10,559    | 11,297    | 9,325     | 8,908     |
| Refunds of Fees Credited to<br>Motor Vehicle Commission Fund                   | 4                         | 4         | 3         | 6         | 3         | 6         |           | 1         | 3         | 3         |
| Refunds-Overpayment and Errors of<br>the Workers' Compensation Fund            | 309                       | 118       | 66        | 514       | 244       | 2,202     | 505       | 2,058     | 1,271     | 78        |
| Refunds-Federal and Other Funds  |                           |           | 14        | 18        | 8         | 12        | 13        | 9         | 11        | 15        |
| Refunds-Debt Offset  | 907                       | 823       | 866       | 893       | 836       | 837       | 359       | 262       | 286       | 250       |
| Debt Offset Tax Credits  | 69                        | 66        | 99        | 211       | 424       | 160       | 260       | 238       | 227       | 658       |
| Refunds of Specialty Plates  | 5                         | 5         |           | 5         |           |           |           |           | 15        |           |
| Distribution of Emblem Use Fee   | 1                         | 1         | 1         | 1         | 1         |           |           |           |           |           |
| Total Program Specific Distributions   | \$ 1,602,704              | 1,419,928 | 1,468,076 | 1,367,538 | 1,472,102 | 1,537,396 | 1,667,754 | 1,638,754 | 1,462,448 | 1,414,585 |

Missouri Department of Revenue

## Fund Descriptions Fiscal Year Ended June 30, 2016

The Fund Descriptions provide detail information about the state and non-state funds and the collections the Department of Revenue deposits to these funds.



## STATE FUND DESCRIPTIONS

#### **GENERAL FUND**

The General Fund is the state of Missouri's primary operating fund. In Fiscal Year 2016, the Department of Revenue received approximately 71 percent of its operational funding from the General Fund.

#### AMERICAN RED CROSS TRUST FUND

The American Red Cross Trust Fund, as authorized by Section 143.1013, RSMo, receives contributions that individuals or corporations designate on income tax returns. The Department distributes the collections and accrued interest to the American Red Cross semiannually.

#### ANTITERRORISM FUND

The Antiterrorism Fund, as authorized by Sections 41.033 and 301.3123, RSMo, receives monetary donations from individuals requesting "Fight Terrorism" license plates. The Missouri Office of Homeland Security uses money from the fund for antiterrorism activities.

#### AVIATION TRUST FUND

The Aviation Trust Fund, as authorized by Sections 155.080 and 155.090, RSMo, receives collections from a use tax imposed on each gallon of aviation fuel used in propelling aircraft with reciprocating engines. It also receives sales and use tax imposed on aviation fuel, as authorized by Section 144.805, RSMo.

#### **BLIND PENSION FUND**

The Blind Pension Fund, as authorized by Section 209.130, RSMo, receives collections of a 3 cent tax on each \$100 valuation of taxable property in the state of Missouri. Also, as authorized by Section 137.1021, RSMo, this fund receives sixtenths of 1 percent of the County Private Car Tax Trust Fund balance.

#### BLINDNESS EDUCATION, SCREENING, AND TREATMENT PROGRAM FUND

The Blindness Education, Screening, and Treatment Program Fund, as authorized by Sections 301.020 and 302.171, RSMo, receives monetary donations from motor vehicle registrants and drivers' license applicants. The Department of Health and Senior Services receives funds collected for the purpose of blindness education, screening, and treatment.

#### BOLL WEEVIL SUPPRESSION AND ERADICATION FUND

The Boll Weevil Suppression and Eradication Fund, as authorized by Section 263.537, RSMo, receives a 1 percent collection fee from assessments levied on cotton growers by the Department of Agriculture. The Department of Agriculture uses these funds to administer the Boll Weevil Suppression and Eradication Program.

#### **BRAIN INJURY FUND**

The Brain Injury Fund, as authorized by Section 304.028, RSMo, receives a portion of a \$2 surcharge collected by court clerks in all criminal cases.

#### BREAST CANCER AWARENESS TRUST FUND

The Breast Cancer Awareness Trust Fund, as authorized by Section 143.1009, RSMo, receives contributions designated on income tax returns, gifts, bequests, other contributions, grants, and federal funds. The Department of Health and Senior Services receives the funds to provide breast cancer services.

#### CHILD SUPPORT ENFORCEMENT FUND

The Child Support Enforcement Fund, as authorized by Section 208.170, RSMo, receives moneys collected pursuant to Sections 454.405 and 454.420, RSMo. The fund consists of moneys from various sources including federal receipts and moneys collected from individuals with child support obligations on behalf of recipients of public assistance. The Department receives appropriations from the fund.

#### CHILDHOOD LEAD TESTING FUND

The Childhood Lead Testing Fund, as authorized by Sections 701.345 and 143.1006, RSMo, receives contributions that individuals or corporations designate on income tax returns and appropriations, gifts, other contributions, grants, bequests, and other aid received from federal, private, or other sources related to lead testing, education, and screenings. The Department of Health and Senior Services uses the money for the administration of childhood lead programs, the administration of blood tests to uninsured children, educational materials, and analysis of lead blood test reports and case management.

#### CHILDREN'S TRUST FUND

The Children's Trust Fund, as authorized by Section 451.151, RSMo, receives a \$15 portion of fees that county recorders of deeds charge for the issuance of marriage licenses and a \$7 portion of fees charged for a certified copy of a marriage license. The fund also receives contributions from individuals requesting "Children Trust Fund" license plates, as authorized by Section 301.463, RSMo, and contributions of \$2 or more that taxpayers designate on their income tax return, as authorized by Section 143.1000, RSMo.

#### CIRCUIT COURTS ESCROW FUND

The Circuit Courts Escrow Fund, as authorized by Section 488.5028, RSMo, receives income tax refunds that the Department offsets as instructed by the Office of State Courts Administrator (OSCA). If a person fails to pay court costs, fines, fees, or other sums ordered by a court, the court may report such delinquencies in excess of \$25 to OSCA and request a setoff of an income tax refund.

#### **CONSERVATION COMMISSION FUND**

The Conservation Commission Fund, as authorized by Article IV, Section 43(a), Constitution of Missouri, receives one-eighth of 1 percent of sales/use tax collections. The Department receives appropriations from this fund.

#### **CRIME VICTIMS' COMPENSATION FUND**

The Crime Victims' Compensation Fund, as authorized by Section 595.045, RSMo, receives a portion of a \$7.50 surcharge assessed as court costs in each court proceeding filed in any court in the state for violation of any criminal or traffic law of the state, including an infraction and violation of a municipal ordinance. The fund receives 50 percent of the balance after the Department deposits \$250,000 into the State Forensic Laboratory Fund and deducts administrative and operational costs of the office of victims of crime and the statewide automated crime victim notification system. The fund also receives a portion of the judgment amounts entered by the courts for various convictions. These judgment amounts are as follows:

- A. Sixty-eight dollars for the conviction of a Class A or B felony;
- B. Forty-six dollars for the conviction of a Class C or D felony; and
- C. Ten dollars for the conviction of various misdemeanors.

#### CRIMINAL RECORD SYSTEM FUND

The Criminal Record System Fund, as authorized by Section 43.530, RSMo, receives fees the Department collects on behalf of the state highway patrol's central repository. These fees are for criminal record checks and fingerprint searches.

#### DEBT OFFSET ESCROW FUND

The Debt Offset Escrow Fund, as authorized by Section 143.784, RSMo, receives income tax refunds that the Department offsets from a debtor identified by a state agency.

#### DEPARTMENT OF REVENUE FEDERAL FUND

The Department of Revenue enters into contracts for federal grants from several federal agencies. These grants are for various motor vehicle and driver licensing programs and highway use tax and motor fuel compliance. All Department appropriations pertaining to grant expenditures are charged to this fund. The

Department transmits all reimbursement receipts to this fund. The Department of Social Services also deposits federal receipts to the fund that are appropriated to the Department to perform oversight of and payment to the vendor that collects and disburses child support funds.

#### DEPARTMENT OF REVENUE INFORMATION FUND

The Department of Revenue Information Fund, as authorized by Sections 32.067, 181.100 and 610.025 RSMo, receives fees that the Department charges for information requested by individuals, businesses, federal, state, and local governments. The Department transfers highway use to the State Highways and Transportation Department Fund annually. Every other year, if proceeds, other than highway use proceeds, exceed \$25,000, the Department transfers the balance to the General Revenue Fund.

#### DEPARTMENT OF REVENUE SPECIALTY PLATE FUND

The Department of Revenue Specialty Plate Fund, as authorized by Section 301.3150, RSMo, receives application fees to defray the Department's cost for issuing, developing, and programming specialty plates. The Department receives appropriations from the fund.

#### DEPARTMENT OF REVENUE WARRANT INTERCEPT FUND

The Department of Revenue Warrant Intercept Fund serves as a conduit for intercepted vendor payments for distribution to the proper funds. As authorized by Section 140.855, RSMo the Department intercepts the payments to state government vendors because the vendors owe delinquent taxes and fees to the Department.

#### DEPUTY SHERIFF SALARY SUPPLEMENTATION FUND

As authorized by Sections 57.278 and 57.280 RSMo, the Deputy Sheriff Salary Supplementation Fund receives from county treasures a \$10 fee for sheriff service of any summons, writ, subpoena, or other order of the court. The money in the fund is used to supplement the salaries and employer benefits of county deputy sheriffs'.

#### DEVELOPMENTAL DISABILTIES WAITING LIST EQUITY TRUST FUND

The Developmental Disabilities Waiting List Equity Trust Fund, as authorized by Section 143.1017, RSMo, receives contributions that individuals or corporations designate on income tax returns. The Department of Mental Health uses the funds to provide community services and support to people with developmental disabilities and such person's families who are on the developmental disabilities waiting list and are eligible for but not receiving services.

#### DNA PROFILING ANALYSIS FUND

The DNA Profiling Analysis Fund, as authorized by Section 488.5050, RSMo, receives collections of a \$30 or \$60 surcharge (depending on the class of felony) assessed in each felony circuit court proceeding and a \$15 surcharge assessed in each misdemeanor court proceeding. The Department of Public Safety's Highway Patrol Crime Lab uses the funds to fulfill the purposes of the DNA profiling system.

#### DOMESTIC RELATIONS RESOLUTION FUND

The Domestic Relations Resolution Fund, as authorized by Section 452.552, RSMo, receives a portion of a \$3 surcharge that is charged by courts for filing an action for the dissolution of marriage.

#### ELDERLY HOME-DELIVERED MEALS TRUST FUND

The Elderly Home-Delivered Meals Trust Fund, as authorized by Section 143.1002, RSMo, receives contributions of \$2 or more that taxpayers designate on income tax returns. An individual or corporation entitled to a tax refund may designate a portion of the refund due for credit to this fund.

#### FAIR SHARE FUND

The Fair Share Fund, as authorized by Section 149.015, RSMo, receives collections of an additional 2 mills per cigarette tax (4 cents per pack of 20 cigarettes).

#### FEDERAL SURPLUS PROPERTY

The Federal Surplus Property Fund, as authorized by Section 34.032, RSMo, receives proceeds from the Department's vendor for recycling the Department's confidential records.

#### FOSTER CARE AND ADOPTIVE PARENTS RECRUITMENT AND RETENTION FUND

The Foster Care and Adoptive Parents Recruitment and Retention Fund, as authorized by Sections 453.600 and 143.1015, RSMo, receives contributions that individuals or corporations designate on income tax returns, appropriations, gifts, donation, transfers and bequests. The Department of Social Services uses the funds to grant awards to licensed community-based foster care and adoption recruitment programs.

#### GAMING COMMISSION FUND

The Gaming Commission Fund, as authorized by Sections 313.820 and 313.835, RSMo, receives 50 percent of the \$2 admission fee that the Department collects from gaming boats for each person embarking on an excursion gambling boat.

#### GAMING PROCEEDS FOR EDUCATION FUND

The Gaming Proceeds for Education Fund, as authorized by Section 313.822, RSMo, receives 90 percent of the collections of a 21 percent tax on the adjusted gross gaming receipts of gambling boats.

#### HAZARDOUS WASTE FUND

The Hazardous Waste Fund, as authorized by Section 260.262, RSMo, receives 96 percent of the collections from fees imposed on the sale of lead-acid batteries after deduction of six percent for collection costs retained by the seller.

#### HEALTH INITIATIVES FUND

The Health Initiatives Fund, as authorized by Sections 149.015 and 149.160, RSMo, receives collections of an additional 2 mills per cigarette tax (4 cents per pack of 20 cigarettes) and a 10 percent tax on tobacco products other than cigarettes. The Department receives appropriations from the fund.

#### INCOME TAX IRREVOCABLE DESIGNATION FUNDS

As authorized by Section 143.1005, RSMo, various funds receive contributions that taxpayers designate on income tax returns. An individual or corporation entitled to a tax refund may designate a portion of the refund, not to exceed \$200, due for credit to the following funds: the American Cancer Society Heartland Division Inc. Fund, the ALS Lou Gehrig's Disease Fund, the American Lung Association of Missouri Fund, the Muscular Dystrophy Association Fund, the Arthritis Foundation Fund, the American Diabetes Association Gateway Area Fund, the American Heart Association Fund, the March of Dimes Fund, or the National Multiple Sclerosis Society Fund. Organizations applying for the first time must meet eligibility requirements and submit a \$1,000 application fee to be included on the income tax return which is deposited in that organization's fund. The Department distributes the collections and accrued interest to the applicable organizations semiannually.

#### INDEPENDENT LIVING CENTER FUND

The Independent Living Center Fund, as authorized by Sections 178.653 and 488.5332, RSMo, receives a portion of a \$1 surcharge from all criminal cases including violations of any county ordinance or any violation of criminal or traffic laws of this state, including infractions except when the court dismisses the proceeding or when the defendant or the state, county, or municipality must pay the costs.

#### **INSURANCE DEDICATED FUND**

The Insurance Dedicated Fund, as authorized by Sections 374.150, 379.1326 and 379.1412, RSMo, receives 10 percent of the premium tax paid by captive or special purpose life insurance companies subject to a maximum of 3 percent of the current fiscal year's appropriation from such fund. The remainder of such taxes are deposited into the General Fund.

### LOCAL RECORDS PRESERVATION FUND

The Local Records Preservation Fund, as authorized by Section 59.319, RSMo, receives 25 percent of a \$4 user fee that county recorders of deeds charge for the recording of any instrument. The Secretary of State uses the money for preservation of local records.

### MARTIN LUTHER KING, JR STATE CELEBRATION COMMISSION FUND

The Martin Luther King, Jr. State Celebration Commission Fund, as authorized by Section 301.3165, RSMo, receives monetary donations from individuals requesting "Dare to Dream" license plates. The Martin Luther King, Jr. State Celebration Commission uses the funds for activities recognizing and celebrating Martin Luther King, Jr. Day in Missouri.

### MISSOURI CASA FUND

The Missouri CASA (Court-Appointed Special Advocate) Fund, as authorized by Section 488.636, RSMo, receives a portion of a \$2 surcharge collected by associate and circuit courts for each domestic relations petition filed.

### MISSOURI HOUSING TRUST FUND

The Missouri Housing Trust Fund, as authorized by Sections 59.319 and 215.034, RSMo, receives a \$3 user fee that county recorders of deeds charge for the recording of any instrument.

### MISSOURI LAND SURVEY FUND

The State Land Survey Program Fund, as authorized by Section 59.319, RSMo, receives 25 percent of a \$4 user fee that county recorders of deeds charge for the recording of any instrument.

### MISSOURI MILITARY FAMILY RELIEF FUND

The Missouri Military Family Relief Fund, as authorized by Sections 41.218 and 143.1004, RSMo, receives contributions that individuals or corporations designate on income tax returns, gifts, donations, appropriations, transfers, and bequests. The Adjutant General makes grants or provides other financial assistance or services to families of persons who are members of the Missouri National Guard or Missouri residents who are members of the reserves of the armed forces of the United States.

### MISSOURI NATIONAL GUARD FOUNDATION FUND

The Missouri National Guard Foundation Fund, as authorized by Section 143.1027, RSMo, receives contributions designated on income tax returns, gifts, bequests, or other contributions. The State Treasurer distributes the funds to the Missouri National Guard Foundation.

### MISSOURI NATIONAL GUARD TRUST FUND

The Missouri National Guard Trust Fund, as authorized by Sections 41.214, 41.958, and 143.1003, RSMo, receives contributions designated on income tax returns, gifts, bequests, other contributions, grants, and federal funds. The Adjutant General uses the money to provide the appropriate uniformed honor detail to attend and render the appropriate services and coordinate the appropriate detail with a recognized veteran's organization for any deceased person who served in the armed forces of the United States during a time of war or is otherwise entitled to military honors at the person's burial, interment, or memorial service.

### MISSOURI OFFICE OF PROSECUTION SERVICES FUND

The Missouri Office of Prosecution Services Fund, as authorized by Section 56.765, RSMo, receives one-half of a \$1 surcharge assessed in each criminal court proceeding filed in the state except when the court dismisses a proceeding or defendant or when the state, county, or municipality must pay the costs. The fund also receives \$5 for each bad check prosecuted by the prosecuting attorney or circuit attorney as authorized by Section 570.120, RSMo.

### MISSOURI PUBLIC HEALTH SERVICES

The Missouri Public Health Services Fund, as authorized by Sections 192.900 and 301.3084, RSMo, receives contributions from individuals requesting "Breast Cancer Awareness" license plates. The Department of Health and Senior Services administers the fund and uses the money to educate the public, collect statistics, and provide services to detect, test, and prevent cervical and breast cancer.

### MISSOURI STATE WATER PATROL FUND

The Missouri State Water Patrol Fund, as authorized by Section 306.030, receives marine registration fees in excess of \$2 million annually. The Department deposits the first \$2 million into the General Fund.

### MISSOURI WORKS COMMUNITY COLLEGE JOB RETENTION TRAINING FUND

The Missouri Works Community College Job Retention Training Fund, as authorized by Section 620.809, RSMo, receives a portion of withholding taxes remitted by employers who entered into an agreement with a community college district to provide education and training for the retention of jobs. The Department of Economic Development must approve the project agreement. Prior to August 28, 2013, the funds were deposited into the Missouri Community College Job Retention Training Program pursuant to Section 178.764, RSMo.

### MISSOURI WORKS COMMUNITY COLLEGE NEW JOBS TRAINING FUND

The Missouri Works Community College New Jobs Training Fund, as authorized by Section 620.809, RSMo, receives a portion of withholding taxes remitted by employers who entered into an agreement with community college districts for training projects. The Department of Economic Development must approve the project agreement. Prior to August 28, 2013, the funds were deposited into the Missouri Community College Job Training Program Fund pursuant to Section 178.896, RSMo.

### MODEX FUND

The MODEX Fund, as authorized by Section 488.5320, RSMo, receives 50 percent of charges from cases disposed of by a violations bureau. The Peace Officers Standards and Training Commission uses the money for the operational cost of the Missouri Data Exchange (MODEX) system.

### MOTOR FUEL TAX FUND

The Motor Fuel Tax Fund, as authorized by Section 142.345, RSMo, accounts for motor fuel tax collections and its distributions to the State Highways and Transportation Department Fund and the agency fund, Fuel Tax and Bonds Non-State Fund.

### MOTOR VEHICLE COMMISSION FUND

The Motor Vehicle Commission Fund, as authorized by Section 301.560, RSMo, receives fees that the Department collects from manufacturers, motor vehicle dealers, and boat dealers. The Department receives appropriations from the fund.

### MOTORCYCLE SAFETY TRUST FUND

The Motorcycle Safety Trust Fund, as authorized by Section 302.137, RSMo, receives a \$1 surcharge from all criminal cases including violations of any county ordinance or any violation of criminal or traffic laws of this state, including infractions except when the court dismisses the proceeding or when the defendant or the state, county, or municipality must pay the costs. The fund also receives a \$2.75 fee from applicants for a motorcycle instruction permit, as authorized by Section 302.140, RSMo.

### ORGAN DONOR PROGRAM FUND

The Organ Donor Program Fund, as authorized by Sections 301.020 and 302.171, RSMo, receives monetary donations from motor vehicle registrants and drivers' license applicants. The fund also receives contributions from individuals requesting contributions of \$2 or more that taxpayers designate on their income tax return, as authorized by Section 143.1016, RSMo. The Department of Health and Senior Services uses money from the fund for implementation of organ donation awareness programs.

### PARKS SALES TAX FUND

The Parks Sales Tax Fund, as authorized by Article IV, Sections 47(a) and 47(b) of the Constitution of Missouri, receives 50 percent of the one-tenth of 1 percent sales and use and motor vehicle sales tax collections.

### PEDIATRIC CANCER TRUST FUND

The Pediatric Cancer Trust Fund, as authorized by Section 143.1026, RSMo, receives contributions designated on income tax returns, gifts, bequests, or other contributions. The State Treasurer distributes the funds to Cure Search for Children's Cancer.

### PETROLEUM INSPECTION FUND

The Petroleum Inspection Fund, as authorized by Section 414.082, RSMo, receives fees for the inspection of motor fuel. The Department receives appropriations from the fund.

### PETROLEUM STORAGE TANK INSURANCE FUND

The Petroleum Storage Tank Insurance Fund, as authorized by Section 319.129, RSMo, receives fees that the Department collects from owners and operators of underground and aboveground storage tanks. This fund supercedes the Underground Storage Tank Insurance Fund. The Department receives appropriations from this fund.

### PUPPY PROTECTION TRUST FUND

The Puppy Protection Trust Fund, as authorized by Section 143.1014, RSMo, receives contributions that individuals or corporations designate on income tax returns. The Department of Agriculture uses the money to administer the Canine Cruelty Prevention Act.

### PUTATIVE FATHER REGISTRY FUND

The Putative Father Registry Fund, as authorized by Sections 192.016 and 453.020, RSMo, receives a \$50 filing fee imposed on individuals petitioning for adoption.

### SCHOOL BUILDING REVOLVING FUND

The School Building Revolving Fund, as authorized by Sections 166.131 and 166.300, RSMo, receives collections of forfeitures for any breach of penal law collected by county treasurers.

### SCHOOL DISTRICT TRUST FUND

The School District Trust Fund, as authorized by Section 144.701, RSMo, receives the education "Proposition C" sales and use tax collections.

### SERVICES TO VICTIMS FUND

The Services to Victims Fund, as authorized by Sections 595.045 and 595.100, RSMo, receives a portion of a \$7.50 surcharge assessed as court costs in each court proceeding filed in any court in the state for violation of any criminal or traffic law of the state, including an infraction and violation of a municipal ordinance. The fund receives 50 percent of the balance after the Department deposits \$250,000 into the State Forensic Laboratory Fund and deducts administrative and operational costs of the office of victims of crime and the statewide automated crime victim notification system.

### SOIL AND WATER SALES TAX FUND

The Soil and Water Sales Tax Fund, as authorized by Article IV, Sections 47(a) and 47(b), of the Constitution of Missouri, receives 50 percent of the one-tenth of 1 percent sales and use and motor vehicle sales tax collections.

### SOLID WASTE MANAGEMENT FUND

The Solid Waste Management Fund, as authorized by Section 260.273, RSMo, receives 96 percent of a \$.50 fee imposed on the purchase of each new tire after deduction of six percent for collection costs retained by the tire retailer.

### SPINAL CORD INJURY FUND

The Spinal Cord Injury Fund, as authorized by Section 304.027, RSMo, receives a portion of a \$2 surcharge assessed as costs in all criminal cases involving violations of any county ordinance or any violation of criminal or traffic laws of this state.

### STATE FORENSIC LABORATORY FUND

The State Forensic Laboratory Fund, as authorized by Section 595.045, RSMo, receives a portion of a \$7.50 surcharge assessed as costs in each court proceeding filed in any court in the state for violation of any criminal or traffic law of the state, including an infraction and violation of municipal ordinance. The fund receives a maximum of \$250,000 annually. Also, this fund, as authorized by Section 488.029, RSMo, receives a portion of a \$150 surcharge collected by court clerks. The surcharge is assessed in all criminal cases for any violation of Chapter 195, RSMo, in which a crime laboratory makes analysis of a controlled substance. No surcharge is assessed when the costs are waived, to be paid by the state, there is a criminal proceeding, or the defendant has been dismissed by the court.

### STATE HIGHWAYS AND TRANSPORTATION DEPARTMENT FUND

The State Highways and Transportation Department Fund, as authorized by Section 226.200, RSMo, receives collections derived from highway users as an incident to their use or right to use the highways of the state. The Department receives appropriations from this fund.

### STATE HIGHWAYS AND TRANSPORTATION DEPARTMENT GRADE CROSSING SAFETY ACCOUNT FUND

The State Highways and Transportation Department Grade Crossing Safety Account Fund, as authorized by Section 389.612, RSMo, receives collections of a grade crossing safety fee that is charged to owners of motor vehicles and all-terrain vehicles. The state uses money from the fund for the installation, construction, or reconstruction of automatic signals or other safety devices or improvements at railroad crossings, public roads, streets, or highways.

#### STATE ROAD BOND FUND

The State Road Bond Fund, as authorized by Article IV, Section 30(b), of the Constitution of Missouri, receives motor vehicle sales taxes formerly deposited to the General Fund. Prior to July 1, 2005, disposition of the motor vehicle sales tax was 50 percent to the General Fund and 50 percent to funds dedicated for highway and transportation use. Due to the passage of Constitutional Amendment 3, the portion that was deposited to the General Fund is now deposited in the State Road Bond Fund.

### STATE ROAD FUND

The State Road Fund, as authorized by Article IV, Section 30(b), of the Constitution of Missouri, receives state revenue derived from highway users including state license fees and taxes upon motor vehicles, trailers, and motor fuel.

### STATE SCHOOL MONEY FUND

The State School Money Fund, as authorized by Section 149.065, RSMo, receives the collections of the 4 1/2 mills per cigarette tax (9 cents per pack of 20 cigarettes).

### STATE TRANSPORTATION FUND

The State Transportation Fund, as authorized by Article IV, Section 30(b) of the Constitution of Missouri, receives a portion of motor vehicle sales taxes.

### STATEWIDE COURT AUTOMATION FUND

The Statewide Court Automation Fund, as authorized by Sections 476.055 and 488.027, RSMo, receives fees that are assessed as costs in each circuit and associate circuit court proceeding. Also, this fund, as authorized by Section 488.5025 RSMo, receives fees that are assessed by courts on each person who pays a court ordered judgment, penalty, fine, sanction, or court costs on a time payment basis, including restitution, and juvenile monetary assessments.

### TAX AMNESTY FUND

The Tax Amnesty Fund, as authorized by Section 32.382, RSMo, received collections from a tax amnesty program administered by the Department from September 1, 2015 through November 30, 2015 for unpaid tax liabilities due on or before December 31, 2014.

### TOBACCO CONTROL SPECIAL FUND

The Tobacco Control Special Fund, as authorized by Section 196.1035, RSMo, receives court orders of any profits, gains, gross receipts, or other benefits from violations of Section 196.1020 to 196.1035, RSMo, by tobacco product manufacturers. The Department receives appropriations from this fund.

### **VETERANS TRUST FUND**

The Veterans Trust Fund, as authorized by Sections 42.135 and 143.1001, receives contributions that individuals or corporations designate on income tax returns, grants, gifts, bequests, and federal funds provided for the benefit of the state's veterans.

### WORKERS' COMPENSATION FUND

The Workers' Compensation Fund, as authorized by Sections 287.690, RSMo, receives insurance tax receipts. The Director of the Division of Workers' Compensation sets the tax rate not to exceed 2 percent on net deposits, net premiums, or net assessments of insurance providers. The fund, as authorized by Sections 287.716 and 287.717, RSMo, also receives an administrative surcharge that is the same as the tax rate applied against policy deductible amounts.

### WORKERS MEMORIAL FUND

The Workers Memorial Fund, as authorized by Sections 8.900 and 143.1025, RSMo, receives contributions that individuals or corporations designate on income tax returns, gifts, donations, appropriations, transfers, and bequests. The Workers Memorial Committee will use the money for a permanent memorial for workers who were killed on the job in Missouri or who suffered an on-the-job injury that resulted in a permanent disability.

### WORLD WAR I MEMORIAL TRUST FUND

The World War I Memorial Trust Fund, as authorized by Section 301.3033, RSMo receives a voluntary contribution of \$10 from applicants of a military license plate, or a \$1 voluntary contribution from applicants of a non-military license plate. The Missouri Veterans' Commission uses the money from the fund to restore, renovate, and maintain memorials or museums dedicated to World War I.

### WORLD WAR II MEMORIAL TRUST FUND

The World War II Memorial Trust Fund, as authorized by Section 301.3031, RSMo, received monetary donations for a military license plate. The Missouri Veterans' Commission used money from the fund to participate in the funding of the National World War II Memorial in Washington, D.C. Effective August 28, 2013, the Department no longer collects funds for the World War II Memorial Trust Fund. Pursuant to Section 301.3033, RSMo, monetary donations for a military license plate are deposited to the World War I Memorial Trust Fund.

### NON-STATE FUND DESCRIPTIONS

### BANKRUPTCY CLEARING FUND

The Bankruptcy Clearing Fund receives delinquent tax and fee payments from bankrupt entities. Once the Department of Revenue identifies the money to a particular tax or fee type, the Department transfers it to the appropriate fund.

### CIGARETTE AND TOBACCO TAX AND BOND FUND

The Cigarette and Tobacco Tax and Bond Fund receives cigarette tax money the Department collects for Jackson County and St. Louis County as authorized by Sections 66.340, 66.350, and 210.320, RSMo. Both counties impose a 2 ½ mills per cigarette tax (5 cents per pack of 20 cigarettes) on cigarette sales. The Department disburses the tax collections back to Jackson County and the political subdivisions within St. Louis County. The fund also receives cash bonds that are posted by tobacco product wholesaler licensees as authorized by Section 149.035, RSMo. The Department refunds the bonds to the licensee when the licensee discontinues operations. The licensee forfeits the bond to the state if he or she becomes delinquent in paying his or her taxes.

### COMPLIANCE CLEARING FUND

The Department audits business tax returns for compliance with sales, use, corporate, and withholding tax statutes. Field compliance personnel collect tax payments for any discrepancies, and the Department holds the payments in this fund pending the final audit review and identification of fund types. Upon fund identification the Department transfers the tax payment to the appropriate funds.

### COUNTY AND OTHER MISCELLANEOUS NON-STATE FUNDS

The County and Other Miscellaneous Non-State Funds is a combination of the following taxes and fees:

### • County Private Car Tax

As authorized by Section 137.1021, RSMo, the Department collects taxes imposed on freight line companies. Six-tenths of 1 percent is transferred to the Blind Pension Fund and a 1 percent collection fee is transferred to the General Fund. The remaining proceeds are distributed to counties. This distribution is based on each county's percentage of main track line to the aggregate total of the state.

### • Statutory County Recorder's Fees

As authorized by Section 59.800, RSMo, the Department receives \$2 of a \$5 fee collected by the county recorder of deeds for each instrument recorded. The counties retain \$3 of the \$5 fee. From the \$2 fee proceeds, the Department distributes to qualified counties the difference between a \$55,000 ceiling per county and the total amount of the \$3 fee collected and

retained by each county. A qualified county is a county that has elected to separate the offices of clerk of the circuit court and recorder and in which the office of recorder of deeds collects less than \$55,000 of the \$3 fee retained by the county.

### • Safety Responsibility Custody Deposits

As authorized by Section 303.030, RSMo, the Department receives deposits from uninsured motorists involved in motor vehicle accidents. The Department makes disbursements from this fund to pay claims by other parties involved in the accident or refunds deposits to depositors one year or more after the accident date if the uninsured motorist has fulfilled all legal requirements. As authorized by Section 303.220, RSMo, this fund also holds collateral the Department receives for the issuance of certificates of self-insurance.

### DEPARTMENT OF AGRICULTURE NON-STATE FUNDS

The Department of Agriculture Non-State Funds is a combination of the following taxes and fees:

### • Department of Agriculture Check-Off Fees

As authorized by Section 275.350, RSMo, the Department of Agriculture receives commodity merchandising program fees. The Department of Agriculture distributes these fees to individual commodity councils or transfers them to the state's commodity council merchandising fund. The Department of Revenue exercises administrative control over the fund.

### Missouri Cotton Growers Organization Assessments

As authorized by Section 263.527, RSMo, the Department of Agriculture receives assessments levied on cotton growers. Ninety-nine percent of these collections are distributed to the Missouri Cotton Growers Organization. The remaining 1 percent, as authorized by Section 263.537, RSMo, is deposited into the state's Boll Weevil Suppression and Eradication Fund as an administrative fee for use by the Department of Agriculture. The Department of Revenue exercises administrative control over the fund.

### **EXCESS TRAFFIC FINES**

As authorized by Section 479.359 RSMo, the Excess Traffic Fines Fund receives fines, bond forfeitures and court courts from minor traffic violations in excess of 30 percent of the county, city, town or village's annual general operating revenue. The Department distributes the funds to the schools within the county in which the fines were collected.

### FAMILY SUPPORT TRUST FUND

As authorized by Section 454.533, RSMo, the Family Support Trust Fund receives funds collected from individuals with child support obligations and distributes those funds to the custodial parent.

### FINANCIAL INSTITUTIONS TAX FUND

The Financial Institutions Tax Fund receives franchise taxes (a state tax) and financial institutions taxes (a local tax) that banks may file on one return. When the Department identifies the franchise tax portion, the Department transfers the tax to the General Fund. The financial institution tax, as authorized by Chapter 148, RSMo, is a tax on the net income of financial institutions. The Department disburses it back to the counties. The fund also receives premium taxes from domestic stock insurance companies, as authorized by Section 148.320, RSMo. The Department distributes the insurance tax to the State Treasurer, counties, and school districts pursuant to Section 148.330, RSMo.

### MoDOT NON-STATE FUND

The Missouri Department of Transportation (MoDOT) Non-State Fund is a combination of the following taxes and fees. The Department of Revenue exercise administrative control over the fund.

### • Base State Registration

The MoDOT receives registration, administration, and license fees on behalf of other jurisdictions as authorized by Section 390.021, RSMo. MoDOT directs the payment of the fees collected to the appropriate jurisdictions.

### • International Fuel Tax Agreement

The MoDOT holds and disburses fuel tax revenue due to other jurisdictions or carriers generated under the International Fuel Tax Agreement. Missouri became a member of this agreement on January 1, 1990, under authority granted by Section 142.617, RSMo.

### • International Fuel Tax Agreement Bond

The MoDOT holds fuel tax cash bonds to cover revenue generated under the International Fuel Tax Agreement. MoDOT refunds the bond to the taxpayer when the taxpayer discontinues business operations or deposits the bond proceeds in the Motor Fuel Tax Fund if the taxpayer forfeits the bond.

### • International Registration Plan

The MoDOT collects license fees due to other jurisdictions as authorized by Section 301.277, RSMo.

### MOTOR FUEL TAX AND BOND FUND

The Motor Fuel Tax and Bond Fund receives state and local highway use taxes and fees. According to Article IV, Sections 30(a) and 30(b) of the Constitution of Missouri, the Department transfers the state taxes and fees to the State Treasurer and distributes the local taxes and fees to political subdivisions monthly. The Motor Fuel Tax and Bond Fund also receives cash bonds from taxpayers as authorized by Sections 142.851 and 142.884, RSMo, or payments from fuel distributors eligible to participate in a pool bond as authorized by Section 142.896, RSMo. The Department refunds the bond to the taxpayer when the taxpayer discontinues business operations or deposits the bond proceeds in the Motor Fuel Tax Fund if the taxpayer forfeits the bond due to motor fuel tax delinquencies.

### MOTOR VEHICLE LOCAL SALES TAX FUND

The Motor Vehicle Local Sales Tax Fund is a depository collection account for the sales taxes and fees collected by the Department at the contracted agent offices. The Department transfers this money to the Sales and Use Non-State Tax Fund and Motor Fuel Tax and Bond Fund for distribution to the political subdivisions and to the appropriate state funds.

### RIVERBOAT GAMING TAXES AND FEES FUND

The Riverboat Gaming Fund is a combination of the following taxes and fees:

### • Riverboat Gaming Admission Fees

As authorized by Section 313.820 and 313.835, RSMo, the Department collects a \$2 admission fee from gaming boats for each person embarking on a boat. The Department transfers 50 percent of these fees to the Gaming Commission Fund and distributes 50 percent to the home dock cities and counties.

### • Riverboat Gaming Gross Receipts Tax

As authorized by Section 313.822, RSMo, the Department collects gaming gross receipts tax from boats conducting gaming activities. The Department transfers 90 percent of these taxes to the Gaming Proceeds for Education Fund and distributes 10 percent to home dock cities and counties.

### SALES AND USE NON-STATE TAX FUND

The Sales and Use Non-State Tax Fund is a combination of the following taxes:

### • Local Option Use Tax

The Department receives collections generated by a local use tax with a rate equal to the rate of the local sales tax in effect as authorized by Section 144.757, RSMo. The tax is imposed on all transaction, which are subject to taxes under Sections 144.600 to 144.745, RSMo. The Department distributes this money to the taxing jurisdictions.

### • Local Sales Tax

The Department receives various types of local political subdivision sales tax collections and subsequently distributes the collections to the local political subdivisions. Numerous Missouri Revised Statute Sections authorize the local political subdivisions to enact local sales taxes if approved by a percent of the voters. Section 32.087, RSMo, provides for the local sales tax procedures and duties of the Director of Revenue.

### • Suspense Holding

The Department receives sales and use tax collections that cannot immediately be identified to a particular sales and use tax type (local sales tax, local use tax, protested tax, and state sales and use tax). The Department transfers the collections to the appropriate fund(s) after it processes the returns and identifies the tax type. Missouri Department of Revenue

## Non-Appropriated Funds Sources and Applications

Fiscal Year Ended June 30, 2016

This schedule provides fiscal year data on receipts, expenditures, balances, and asset valuation of other state agencies' funds not deposited in the State Treasury.



| Name of Fund or Source  |                 | Balance<br>June 30, 2015  | Receipts   | Expenditures   | Balance<br>June 30, 2016<br>(a)  | Type of Asset<br>(b)  |
|---|-----------------|---|--|--|--|---|
| DEPARTMENT OF AGRICULTURE:  |                 |   |  |  |  |   |
| Value-Added Program Fund<br>Animal Waste Treatment System Loan Program<br>Beginning Farmer Loan Program<br>Agricultural Product Utilization Contributor Tax Credit<br>Family Farm Breeding Livestock Loan Program<br>Qualified Beef Tax Credit Program<br>MAESTRO (ARRA)<br>Mo. State Fair Escrow Account<br>Mo. State Fair Agricultural Youth Fund | \$<br>t Program | 109,655<br>805,314<br>149,502<br>2,448,901<br>18,718<br>622<br>49,591<br>1,686,476<br>129,992 | 794,244<br>4,067,952<br>30,335<br>13,550,923<br>13,276<br>125<br>124<br>2,052,154<br>146,180 | 842,015<br>3,916,903<br>61,902<br>13,412,440<br>2,014<br>450<br>1,923,760<br>276,172 | 61,884<br>956,363<br>117,935<br>2,587,384<br>29,980<br>297<br>49,715<br>1,814,870<br>0 |   |
| ATTORNEY GENERAL'S OFFICE:  |                 |   |  |  |  |   |
| Merchandising Practices Restitution Fund<br>TFT-LCD ND-Cal Litigation   | \$              | 784,071<br>1,173,148  | 444,142<br>78  | 851,006<br>1,173,226   | 377,207<br>0   | C   |
| DEPARTMENT OF CORRECTIONS:  |                 |   |  |  |  |   |
| Inmate Account Fund<br>Inmate Canteen Fund  | \$              | 4,812,498<br>6,604,069  | 47,969,496<br>46,680,525   | 47,748,037<br>46,225,369   | 5,033,957<br>7,059,225   |   |
| DEPARTMENT OF ECONOMIC DEVELOPME  | NT:             |   |  |  |  |   |
| Missouri Housing Development MHDC Fund<br>MTC General<br>SSBCI Investment Income<br>Industrial Development and Reserve Fund<br>Infrastructure Development Fund  | \$              | 730,172,916<br>891,240<br>238,233<br>25,713,204<br>61,290,992                                 | 228,620,127<br>181,972<br>30,850<br>2,737,723<br>6,455,415                                   | 197,220,352<br>21,298<br>100,669<br>1,307,354<br>4,688,953                           | $761,572,691 \\ 1,051,914 \\ 168,414 \\ 27,143,573 \\ 63,057,454$                      | Cash, TI, Rec, Eq, Pre Exp, F<br>C<br>C<br>Cash, TI, Rec, Eq, Pre Exp, F<br>Cash, TI, Rec, Eq, Pre Exp, F   |
| DEPARTMENT OF ELEMENTARY AND SECO   | NDARY EDU       | CATION:   |  |  |  |   |
| Missouri School for the Deaf:<br>Trust Fund<br>Student and Activities Fund<br>Missouri School for the Blind:<br>Trust Fund<br>Activities Fund<br>Student Fund<br>Handicapped Children's Trust Fund  | \$              | 434,912<br>297,104<br>10,294,390<br>63,488<br>5,142<br>17,429                                 | 15,158<br>113,450<br>341,334<br>63,917<br>2,656<br>440                                       | 26,257<br>90,911<br>952,743<br>55,190<br>1,488<br>35                                 | 423,813<br>319,643<br>9,682,981<br>72,215<br>6,310<br>17,834                           | Cash<br>Cash<br>C<br>C<br>C<br>C<br>C<br>C<br>C<br>C<br>S<br>S<br>S<br>S<br>S<br>S<br>S<br>S<br>S<br>S<br>S |

See page 116 for explanation of footnotes.

Asset Value

| Cash | 61,884    |
|------|-----------|
| Cash | 956,363   |
| Cash | 117,935   |
| Cash | 2,587,384 |
| Cash | 29,980    |
| Cash | 297       |
| Cash | 49,715    |
| Cash | 1,814,870 |

Cash

377,207

| Cash | 5,033,957 |
|------|-----------|
| Cash | 7,059,225 |

| o, Bldg | 1,868,562,108 |
|---------|---------------|
| Cash    | 1,051,914     |
| Cash    | 168,414       |
| o, Bldg | 44,107,711    |
| o, Bldg | 116,263,029   |
|         |               |

| Cash, TI | 531,940    |
|----------|------------|
| Cash     | 319,643    |
|          |            |
| Cash, TI | 14,596,502 |
| Cash     | 72,215     |
| Cash     | 6,310      |
| Cash, TI | 22,473     |

| Name of Fund or Source                               |            | Balance<br>June 30, 2015 | Receipts    | Expenditures     | Balance<br>June 30, 2016<br>(a) | Type of Asset<br>(b)               | Asset Value           |
|--|------------|--------------------------|-------------|------------------|---------------------------------|------------------------------------|-----------------------|
| (continued from previous page)                       |            |                          |             |                  |                                 |                                    |                       |
| DEPARTMENT OF ELEMENTARY AND SECO<br>(continued):    | NDARY EDU( | CATION:                  |             |                  |                                 |                                    |                       |
| Career and Technical Student Organizations:          |            |                          |             |                  |                                 |                                    |                       |
| Missouri Association FCCLA                           | \$         | 145,384                  | 132,995     | 139,918          | 138,461                         | Cash, CD                           | 138,461               |
| Missouri DECA  |            | 125,851                  | 1,001,109   | 1,083,173        | 43,787                          | Cash                               | 43,787                |
| Missouri Collegiate DECA                             |            | 14,536                   | 69,548      | 72,842           | 11,242                          | Cash                               | 11,242                |
| Missouri FBLA  |            | 137,415                  | 605,033     | 526,388          | 216,060                         | Cash                               | 216,060               |
| Missouri FBLA-PBL Professional Division              |            | 1,629                    | 1,066       | 110              | 2,585                           | Cash                               | 2,585                 |
| Missouri PBL   |            | 6,276                    | 9,860       | 4,723            | 11,413                          | Cash                               | 11,413                |
| Missouri Skills USA                                  |            | 236,315                  | 488,989     | 350,346          | 374,958                         | Cash, CD                           | 374,958               |
| Missouri Technology Student Association              |            | 39,884                   | 62,297      | 32,453           | 69,728                          | Cash                               | 69,728                |
| Young Farmers  |            | 60,612                   | 18,111      | 32,753           | 45,970                          | Cash, CD                           | 45,970                |
| Missouri FFA   |            | 1,372,317                | 1,177,919   | 1,054,888        | 1,495,348                       | Cash, CD, Other                    | 1,495,348             |
| Missouri FFA-PAS                                     |            | 7,471                    | 1,761       | 1,070            | 8,162                           | Cash                               | 8,162                 |
| DEPARTMENT OF HIGHER EDUCATION:                      |            |                          |             |                  |                                 |                                    |                       |
| University of Central Missouri:                      |            |                          |             |                  |                                 |                                    |                       |
| Current General Fund                                 | \$         | (17,757,867)             | 112,410,653 | 105,816,856      | (11,164,070)                    | Cash, Rec, TI, Inv, Pre Exp        | 107,276,909           |
| Current Restricted Fund                              |            | 1,843,688                | 7,972,324   | 7,556,678        | 2,259,334                       | Cash, Rec, CWIP, TI, Pre Exp       | 2,838,919             |
| Auxiliary Services Designated                        |            | 31,508,297               | 44,742,442  | 44,424,144       | 31,826,595                      | Cash, Rec, Inv, Pre Exp            | 35,308,377            |
| Loan Funds - Restricted Fund                         |            | 8,210,910                | 470         |                  | 8,211,380                       | Cash, Rec, TI                      | (7,543,735)           |
| Unexpended Plant Restricted Fund                     |            | 46,166,441               | 1,923,813   | 38,294,121       | 9,796,133                       | Cash, TI, CWIP                     | 11,719,834            |
| Harris-Stowe State University:                       |            |                          |             |                  |                                 |                                    |                       |
| Current Funds - Unrestricted:                        | ¢          |                          | 0.500.045   | <b>5</b> 200 405 | 0.044 514                       |                                    |                       |
| Tuition and Student Fees                             | \$         | 7,672,958                | 8,583,965   | 7,390,407        | 8,866,516                       | Cash                               | 8,866,516             |
| Other Revenues                                       |            | (12,189)                 | 629,359     | 359,354          | 257,816                         | Cash                               | 257,816               |
| Current Funds - Restricted:                          |            | (500.000)                | 0.064.074   | 0.206.014        | (5(0,000))                      |                                    | (5.00.000)            |
| Federal Grants                                       |            | (528,292)                | 8,364,874   | 8,396,814        | (560,232)                       | Cash, Rec                          | (560,232)             |
| Other Gifts, Grants, and Contracts                   |            | 1,452,100                | 2,325,315   | 2,480,522        | 1,296,893                       | Cash                               | 1,296,893             |
| Auxiliary Enterprises                                |            | 408,532                  | 5,025,806   | 5,558,943        | (124,605)                       | Cash, TI                           | (124,605)             |
| Loan Fund  |            | 34,499                   | 40.015      |                  | 34,499                          | Cash, Rec                          | 34,499                |
| Endowment  |            | 907,525                  | 40,915      | 1 222 0.00       | 948,440                         | Cash, Rec                          | 948,440               |
| Plant  |            | 28,928,796               | 423,376     | 1,332,068        | 28,020,104                      | Cash, TI                           | 28,020,104            |
| Lincoln University:<br>Current Funds                 | \$         | 14,642,529               | 24,947,640  | 22,730,560       | 16,859,609                      | Cash, TI, Rec, Pre Exp             | 16,859,609            |
|  | φ          | 14,042,329               | 24,747,040  | 22,750,500       | 10,039,009                      | Casii, 11, Rec, rie Exp            | 10,039,009            |
| Missouri Southern State University:<br>Current Funds | \$         | 61,718,991               | 63,580,079  | 62,958,185       | 62,340,885                      | Cash, Rec, Inv, Eq, Pre Exp, Other | 143,975,398           |
| See page 116 for explanation of footnotes.           |            |                          |             |                  |                                 | (co                                | ntinued on next page) |

| Name of Fund or Source                                       | <br>Balance<br>June 30, 2015 | Receipts    | Expenditures | Balance<br>June 30, 2016<br>(a) | Type of Asset<br>(b) |
|--|------------------------------|-------------|--------------|---------------------------------|----------------------|
| (continued from previous page)                               |                              |             |              |                                 |                      |
| DEPARTMENT OF HIGHER EDUCATION (continued):                  |                              |             |              |                                 |                      |
| Missouri Western State University:<br>Education and General: |                              |             |              |                                 |                      |
| Student Fees   | \$                           | 22,600,073  | 22,600,073   | 0                               |                      |
| Interest Income  |                              | 265,984     | 265,984      | 0                               |                      |
| State Vocational Reimbursements                              |                              | 29,040      | 29,040       | 0                               |                      |
| Reimbursement from Auxiliary                                 |                              | 300,000     | 300,000      | 0                               |                      |
| Community Support  |                              | 2,516,602   | 2,516,602    | 0                               |                      |
| Miscellaneous Income   |                              | 2,199,980   | 2,199,980    | 0                               |                      |
| Auxiliary Services:  |                              |             |              |                                 |                      |
| Student Fees   |                              | 1,564,823   | 1,564,823    | 0                               |                      |
| Sales and Services   |                              | 7,748,321   | 7,748,321    | 0                               |                      |
| Community Support  |                              | 183,276     | 183,276      | 0                               |                      |
| Interest Income  |                              | 120,743     | 120,743      | 0                               |                      |
| Federal Interest Rebate                                      |                              | 272,994     | 272,994      | 0                               |                      |
| Northwest Missouri State University:                         |                              |             |              |                                 |                      |
| Current Fund:  |                              |             |              |                                 |                      |
| General Operating  | \$<br>19,893,838             | 64,279,926  | 61,858,139   | 22,315,625                      | Cash,                |
| Designated   | 7,735,429                    | 10,360,444  | 9,355,408    | 8,740,465                       | Cash,                |
| Auxiliary Enterprises  | 3,040,184                    | 29,357,094  | 25,666,202   | 6,731,076                       | Cash,                |
| Restricted   | 1,068,832                    | 9,776,640   | 9,776,640    | 1,068,832                       | C                    |
| Loan Fund  | 2,341,244                    | 33,820      | 82,299       | 2,292,765                       | C                    |
| Plant Fund:  |                              |             |              |                                 |                      |
| Unexpended Plant   | (45,181,212)                 | 1,661,330   |              | (43,519,882)                    | C                    |
| Renewals and Replacements                                    | 11,773,806                   | 462,350     | (139,563)    | 12,375,719                      | C                    |
| Debt Service   | 5,512,827                    | 5,738,799   | 6,282,859    | 4,968,767                       | Cash                 |
| Investment in Plant  | 73,458,105                   | 6,276,015   | 1,992,169    | 77,741,951                      | Eq, Blo              |
| Southeast Missouri State University:                         |                              |             |              |                                 |                      |
| Current Fund   | \$<br>(12,498,085)           | 175,369,660 | 176,009,104  | (13,137,529)                    | Cash, TI, Inv, Rec,  |
| Loan Fund  | 864,073                      | 120,814     | 156,744      | 828,143                         | C                    |
| Endowment and Similar Funds                                  | 4,218,070                    | 99,094      |              | 4,317,164                       | С                    |
| Plant Fund   | 272,861,288                  | 68,138,835  | 71,596,986   | 269,403,137                     | Cash, Inv, Re        |
| Agency Fund  | 253,321                      | 589,498     | 662,060      | 180,759                         | С                    |

See page 116 for explanation of footnotes.

Asset Value

sh, Inv, Rec 29,736,279 sh, Inv, Rec 9,087,206 sh, Inv, Rec 13,230,270 Cash, Rec 474,161 Cash, Rec 2,294,909 Cash, Rec 6,303,721 12,382,319 Cash, Rec ish, TI, Rec 7,458,372 Bldg, Other 141,235,472

ec, Pre Exp83,274,974Cash, Rec4,467,024Cash, Rec4,317,164Rec, Other472,564,987Cash, Rec218,753

| Name of Fund or Source                      |           | Balance<br>June 30, 2015 | Receipts      | Expenditures  | Balance<br>June 30, 2016<br>(a) | Type of Asset<br>(b)  | Asset Value |
|---|-----------|--------------------------|---------------|---------------|---------------------------------|-----------------------|-------------|
| (continued from previous page)              |           |                          |               |               |                                 |                       |             |
| DEPARTMENT OF HIGHER EDUCATION (continued): |           |                          |               |               |                                 |                       |             |
| Missouri State University:                  |           |                          |               |               |                                 |                       |             |
| General Operating Fund:                     |           |                          |               |               |                                 |                       |             |
| Undesignated Fund                           | \$        | 64,329,821               | 112,041,249   | 112,361,443   | 64,009,627                      |                       |             |
| Designated Fund                             |           | 4,394,085                | 62            |               | 4,394,147                       |                       |             |
| Endowment                                   | . ——      | 780,490                  | 4,000         |               | 784,490                         |                       |             |
| Total General Operating Fund                | \$        | 69,504,396               | 112,045,311   | 112,361,443   | 69,188,264                      | Cash, Rec, Inv, Other | 94,307,279  |
| Other Funds:                                | *         |                          |               |               |                                 |                       |             |
| Designated Fund                             | \$        | (100,977,600)            | 32,295,537    | 33,182,468    | (101,864,531)                   | Cash, Rec, Inv, Other | 58,166,988  |
| Auxiliary Fund                              |           | 140,679,135              | 59,963,593    | 55,148,242    | 145,494,486                     | Cash, Rec, Inv, Other | 271,625,269 |
| Restricted and Loan Fund                    |           | 5,778,299                | 12,379,046    | 13,346,391    | 4,810,954                       | Cash, Rec, Inv, Other | 17,783,312  |
| Plant Fund                                  |           | 203,747,828              | 10,113,065    |               | 213,860,893                     | Cash, Rec, Inv, Other | 274,557,005 |
| West Plains Fund                            |           | 15,178,954               | 6,854,354     | 7,315,146     | 14,718,162                      | Cash, Rec, Inv, Other | 25,117,755  |
| Truman State University                     |           |                          |               |               |                                 |                       |             |
| Current Funds - Unrestricted                | \$        | 25,839,794               | 83,248,140    | 81,923,087    | 27,164,847                      | Cash, TI, Rec, Inv    | 43,714,543  |
| Current Funds - Restricted                  |           | 906,567                  | 8,384,912     | 7,972,738     | 1,318,741                       | Cash, Rec             | 5,906,483   |
| Plant Fund                                  |           | 4,102,300                | 8,200,551     | 7,893,847     | 4,409,004                       | Cash, TI, CWIP, Other | 237,408,114 |
| University of Missouri:                     |           |                          |               |               |                                 |                       |             |
| Unrestricted Current Funds                  | \$        | (4,563,893)              | 2,348,940     | 2,690,303     | (4,905,256)                     | Cash, TI, Rec, Inv    | 1,824,213   |
| Restricted Funds                            |           | 67,748                   | 307,140       | 304,154       | 70,734                          | Cash, TI, Rec, Inv    | 238,866     |
| DEPARTMENT OF LABOR AND INDUSTRIAL          | RELATIONS | :                        |               |               |                                 |                       |             |
| Division of Employment Security:            |           |                          |               |               |                                 |                       |             |
| Unemployment Compensation Fund              | \$        | 289,809,509              | 1,485,919,512 | 1,187,950,441 | 587,778,580                     | Cash                  | 587,778,580 |
| DEPARTMENT OF MENTAL HEALTH:                |           |                          |               |               |                                 |                       |             |
| Albany Regional Center                      | \$        | 112,909                  | 1,740,882     | 1,750,556     | 103,235                         | Cash                  | 103,235     |
| Bellefontaine Habilitation Center           |           | 130,974                  | 1,483,029     | 1,486,050     | 127,953                         | Cash                  | 127,953     |
| Center for Behavioral Medicine              |           | 49,260                   | 397,473       | 434,552       | 12,181                          | Cash                  | 12,181      |
| Central Missouri Regional Center            |           | 335,632                  | 7,091,710     | 7,095,942     | 331,400                         | Cash                  | 331,400     |
| Fulton State Hospital                       |           | 339,682                  | 1,178,153     | 1,155,179     | 362,656                         | Cash                  | 362,656     |
| Hannibal Regional Center                    |           | 172,304                  | 2,907,393     | 2,767,553     | 312,144                         | Cash                  | 312,144     |
| Hawthorn Children's Psychiatric Hospital    |           | 22,472                   | 17,687        | 34,609        | 5,550                           | Cash                  | 5,550       |
| Higginsville Habilitation Center            |           | 145,991                  | 1,468,126     | 1,489,543     | 124,574                         | Cash                  | 124,574     |
| Joplin Regional Center                      |           | 102,876                  | 2,072,177     | 2,075,521     | 99,532                          | Cash                  | 99,532      |
| Kansas City Regional Center                 |           | 782,126                  | 12,470,909    | 12,470,141    | 782,894                         | Cash                  | 782,894     |
| Kirksville Regional Center                  |           | 54,338                   | 896,493       | 900,899       | 49,932                          | Cash                  | 49,932      |
| č   |           |                          | ,             |               | <i>,</i>                        |                       | ,           |

See page 116 for explanation of footnotes.

| Name of Fund or Source  | <br>Balance<br>June 30, 2015  | Receipts  | Expenditures  | Balance<br>June 30, 2016<br>(a)  | Type of Asset<br>(b)   | Asset Value   |
|---|---|---|---|--|--|---|
| (continued from previous page)  |   |   |   |  |  |   |
| DEPARTMENT OF MENTAL HEALTH:<br>(continued):  |   |   |   |  |  |   |
| Metro St. Louis Psychiatric Center<br>Northwest Community Services<br>Northwest Mo. Psychiatric Rehabilitation Center<br>Poplar Bluff Regional Center<br>Rolla Regional Center<br>Sikeston Regional Center<br>Southeast Mo. Mental Health<br>Southeast Mo. Residential Services<br>Southwest Community Services<br>Southwest Community Services<br>Southwest Mo. Mental Health<br>Springfield Regional Center<br>St. Louis Developmental Dis. Treatment Center<br>St. Louis Regional Center | \$<br>6,406<br>184,080<br>104,329<br>221,066<br>134,951<br>145,472<br>188,598<br>41,543<br>66,876<br>187,825<br>73,935<br>810,978 | $\begin{array}{c} 26,777\\ 1,733,992\\ 333,669\\ 2,869,193\\ 1,822,890\\ 2,021,513\\ 774,893\\ 606,003\\ 626,221\\ 79,581\\ 3,601,482\\ 1,358,168\\ 9,887,806\\ 1,424,772\end{array}$ | $\begin{array}{c} 22,308\\ 1,732,602\\ 348,108\\ 2,881,426\\ 1,829,387\\ 2,057,537\\ 820,805\\ 612,572\\ 631,558\\ 79,581\\ 3,593,331\\ 1,374,330\\ 9,955,060\\ 1,492,661\end{array}$ | 10,875 $185,470$ $89,890$ $208,833$ $128,454$ $109,448$ $142,686$ $34,974$ $61,539$ $0$ $195,976$ $57,773$ $743,724$ $290,782$ | Cash, CS<br>Cash<br>Cash<br>Cash<br>Cash<br>Cash<br>Cash<br>Cash<br>Cash           | 30,453<br>185,470<br>89,890<br>208,833<br>128,454<br>109,448<br>142,686<br>34,974<br>61,539<br>195,976<br>57,773<br>743,724 |
| St. Louis Psychiatric Rehabilitation Center DEPARTMENT OF NATURAL RESOURCES:  | 447,671   | 1,424,773   | 1,482,661   | 389,783  | Cash   | 389,783   |
| Division of State Parks-Maintenance Resource  | \$<br>142,601   | 178,427   | 142,144   | 178,884  | Cash   | 178,884   |
| OFFICE OF ADMINISTRATION:   |   |   |   |  |  |   |
| KC and St. Louis Earnings Tax Account<br>Missouri Consolidated Health Care Plan:<br>Member Premium Contributions-State Employees<br>Investment Income<br>Member Premium-Public Entities<br>Rebates<br>Missouri Savings Bond Account<br>Old Age Survivors Disability and Health<br>Insurance Trust Fund<br>State of MO Cafeteria Plan Account<br>Commuter Benefits Refund Account  | \$<br>133,537<br>22<br>3,727<br>26,515  | 1,895,703<br>135,262,245<br>37,456,417<br>7,904,470<br>3,437,310<br>20,918<br>293,989,112<br>299,070<br>275   | 1,898,001<br>20,918<br>293,989,141<br>298,612<br>275  | 131,239<br>135,262,245<br>37,456,417<br>7,904,470<br>3,437,310<br>22<br>3,698<br>26,973<br>0                                   | Cash, Repo<br>Cash, TI<br>Cash, TI<br>Cash, TI<br>Cash, TI<br>Cash<br>Cash<br>Cash | 131,239<br>135,262,245<br>37,456,417<br>7,904,470<br>3,437,310<br>22<br>3,698<br>26,973                                     |
| DEPARTMENT OF PUBLIC SAFETY:  |   |   |   |  |  |   |
| Mo. Veterans' Home, Cape Girardeau:<br>Residents Cash Fund<br>Resident Fiduciary Account<br>Mo. Veterans' Home, Mexico:   | \$<br>139,170<br>50   | 864,420<br>32,724   | 875,673<br>32,774   | 127,917<br>0   | Cash   | 127,917   |
| Residents Cash Fund<br>Fiduciary Residents Cash Fund  | 111,973   | 1,214,725<br>28,608   | 1,272,070<br>28,608   | 54,628<br>0  | Cash   | 54,628  |

See page 116 for explanation of footnotes.

| Name of Fund or Source                           |           | Balance<br>June 30, 2015 | Receipts    | Expenditures | Balance<br>June 30, 2016<br>(a) | Type of Asset<br>(b) |
|--|-----------|--------------------------|-------------|--------------|---------------------------------|----------------------|
| (continued from previous page)                   |           |                          |             |              |                                 |                      |
| DEPARTMENT OF PUBLIC SAFETY:<br>(continued):     |           |                          |             |              |                                 |                      |
| Mo. Veterans' Home, Mt. Vernon:                  |           |                          |             |              |                                 |                      |
| Residents Cash Fund                              | <u>\$</u> | 72,226                   | 1,851,718   | 1,887,703    | 36,241                          | C                    |
| Mo. Veterans' Home, St. James:                   |           |                          |             |              |                                 |                      |
| VA Fiduciary                                     |           | 1,076                    | 50,572      | 51,648       | 0                               |                      |
| Residents Cash Fund                              |           | 94,779                   | 1,123,700   | 1,154,439    | 64,040                          | C                    |
| Social Security Beneficiaries Account            |           | 8,256                    | 58,834      | 64,362       | 2,728                           | C                    |
| Mo. Veterans' Home, St. Louis:                   |           |                          |             |              |                                 |                      |
| Residents Cash Fund                              |           | 378,518                  | 2,799,620   | 2,795,154    | 382,984                         | C                    |
| Mo. Veterans' Home, Warrensburg:                 |           |                          |             |              |                                 |                      |
| Residents Cash Fund                              |           | 47,260                   | 311,482     | 314,633      | 44,109                          | C                    |
| Fiduciary Fund                                   |           | 29,190                   | 66,394      | 58,523       | 37,061                          | C                    |
| Mo. Veterans' Home, Cameron:                     |           |                          |             |              |                                 |                      |
| Residents Cash Fund                              |           | 41,455                   | 2,229,556   | 2,220,647    | 50,364                          | C                    |
| Fiduciary Fund                                   |           | 370,713                  | 265,531     | 221,479      | 414,765                         | C                    |
| Assistance League                                |           | 158,854                  | 257,545     | 323,498      | 92,901                          | Cash,                |
| <b>RETIREMENT SYSTEMS:</b>                       |           |                          |             |              |                                 |                      |
| Mo. State Employees Retirement System            | \$        | 8,516,654,912            | 358,306,180 | 765,799,878  | 8,109,161,214                   | Cash, Rec, TI        |
| Judicial Plan                                    | Ŷ         | 130,851,263              | 34,331,784  | 33,126,697   | 132,056,350                     | Cash, Rec, TI        |
| Mo. State Employees                              |           |                          | - ,- , -    |              |                                 |                      |
| Life and LTD Insurance Program                   |           | (10,423)                 | 30,855,489  | 30,911,005   | (65,939)                        | Cash, Rec            |
| Deferred Compensation System of Missouri         |           | 755,729                  | 3,570       | 464,735      | 294,564                         | Cash, Rec, TI,       |
| DEPARTMENT OF REVENUE (c)                        |           |                          |             |              |                                 |                      |
| DEPARTMENT OF SOCIAL SERVICES:                   |           |                          |             |              |                                 |                      |
| Division of Youth Services:<br>Southwest Region: |           |                          |             |              |                                 |                      |
| Mount Vernon Treatment Center - Trust Fund       | \$        | 219                      | 2,056       | 1,819        | 456                             | C                    |
| Gentry Residential Treatment Center - Trust Fund | Ψ         | 6                        | 2,030       | 25           | 11                              | (                    |
| Rich Hill Youth Development Center - Trust Fund  |           | 329                      | 209         | 380          | 158                             | (                    |
| Delmina Woods - Trust Fund                       |           | 347                      | 56          | 28           | 375                             | C                    |
| See page 116 for explanation of footnotes.       |           |                          |             |              |                                 |                      |

Asset Value

| Cash        | 36,241        |
|-------------|---------------|
| Cash        | 64,040        |
| Cash        | 2,728         |
| Cash        | 382,984       |
| Cash        | 44,109        |
| Cash        | 37,061        |
| Cash        | 50,364        |
| Cash        | 414,765       |
| Cash, CD    | 92,901        |
| lec, TI, Eq | 9,200,843,476 |
| lec, TI, Eq | 148,463,270   |

| h, Rec, TI | 4,601,535 |
|------------|-----------|
| ec, TI, Eq | 301,399   |

| Cash | 456 |
|------|-----|
| Cash | 11  |
| Cash | 158 |
| Cash | 375 |

| Name of Fund or Source  |    | Balance<br>June 30, 2015 | Receipts      | Expenditures  | Balance<br>June 30, 2016<br>(a) | Type of Asset<br>(b) |
|---|----|--------------------------|---------------|---------------|---------------------------------|----------------------|
| (continued from previous page)                                  |    |                          |               |               |                                 |                      |
| DEPARTMENT OF SOCIAL SERVICES:<br>(continued):                  |    |                          |               |               |                                 |                      |
| Northeast Region:   |    |                          |               |               |                                 |                      |
| Northeast Community Treatment - Trust Fund                      | \$ | 70                       |               |               | 70                              | (                    |
| Cornerstone - Trust Fund  |    | 44                       |               |               | 44                              | (                    |
| Fulton Treatment Center - Trust Fund                            |    | 2,200                    | 1,078         | 2,945         | 333                             | (                    |
| Rosa Parks Center - Trust Fund                                  |    | 60                       | 145           | 110           | 95                              | (                    |
| Camp Avery Park Camp - Trust Fund                               |    | 66                       | 492           | 492           | 66                              | (                    |
| Montgomery City Youth Center - Trust Fund                       |    | 9,954                    | 15,563        | 21,419        | 4,098                           | (                    |
| Northwest Region:   |    |                          |               |               |                                 |                      |
| Langsford House - Trust Fund                                    |    | 3,319                    | 5,673         | 5,551         | 3,441                           | (                    |
| Northwest Regional Youth Center - Trust Fund                    |    | 6,935                    | 13,631        | 12,435        | 8,131                           |                      |
| Riverbend Treatment Center - Trust Fund                         |    | 8,371                    | 15,458        | 20,134        | 3,695                           |                      |
| Watkins Mill Park Camp - Trust Fund                             |    | 8,375                    | 19,994        | 24,724        | 3,645                           |                      |
| Waverly Regional Youth Center - Trust Fund<br>Southeast Region: |    | 5,456                    | 24,429        | 20,460        | 9,425                           | ,                    |
| W.E. Sears - Trust Fund   |    | 4,761                    | 28,439        | 28,843        | 4,357                           |                      |
| Girardot Center - Trust Fund                                    |    | 937                      | 7,667         | 7,320         | 1,284                           |                      |
| Sierra Osage Treatment Center - Trust Fund                      |    | 1,549                    | 17,273        | 16,658        | 2,164                           |                      |
| W.E. Sears Youth Center - Canteen Fund                          |    | 666                      | 506           | 602           | 570                             |                      |
| New Madrid Bend Youth Center - Trust Fund                       |    | 1,861                    | 7,867         | 9,544         | 184                             |                      |
| St. Louis Region:   |    | <b>7</b>                 |               | - ,-          |                                 |                      |
| Hillsboro Treatment Center - Trust Fund                         |    |                          | 7,051         | 5,103         | 1,948                           | (                    |
| Hogan Street Regional Youth Center-Trust Fund                   |    | 10,348                   | 22,702        | 18,259        | 14,791                          | (                    |
| Missouri Hills-Trust Fund                                       |    | 6,597                    | 36,788        | 38,284        | 5,101                           | (                    |
| DEPARTMENT OF TRANSPORTATION:                                   |    |                          |               |               |                                 |                      |
| Local Fund  | \$ | 54,355,809               | 3,327,830     | 23,775,829    | 33,907,810                      | Cash, TI,            |
| MoDOT and MSHP Medical and Life Insurance                       | Ŷ  | 23,709,834               | 126,617,826   | 132,541,919   | 17,785,741                      | Cash, TI, Rec.       |
| Mo Highway and Transportation Com Self Insurance                |    | 10,242,923               | 25,768,538    | 21,603,919    | 14,407,542                      | Cash, TI,            |
| Mo Transportation Finance Corp                                  |    | 103,327,560              | 1,926,695     | 38,180        | 105,216,075                     | Cash, TI,            |
| Motor Carrier Services  |    | 10,765,738               | 207,231,859   | 213,522,981   | 4,474,616                       | Cash, TI,            |
| STATE TREASURER'S OFFICE:                                       |    |                          |               |               |                                 |                      |
| BPB 1991: Depreciation Reserve                                  | \$ | 1,013,605                |               | 1,013,605     | 0                               |                      |
| TOTAL NON-APPROPRIATED FUNDS                                    | \$ | 10,889,312,608           | 4,210,065,818 | 4,132,450,999 | 10,966,927,427                  |                      |

(a) The indicated information for many of the agencies represents preliminary balances and are subject to further adjustments as necessary as a result of independent audits. The balances at June 30, 2015, are final audited balances for the year then ended, and accordingly, differ from the ending balances reported in the Department of Revenue's Fiscal Year 2015 Financial and Statistical Report.

(b) TI - Temporary Investments Rec - Accounts Receivable CD - Certificate of Deposit CWIP - Construction Work In Progress Eq - Equipment Inv - Inventories CS - Common Stock Pre Exp - Prepaid Expenses

Asset Value

| Cash | 70     |
|------|--------|
| Cash | 44     |
| Cash | 333    |
| Cash | 95     |
| Cash | 66     |
| Cash | 4,098  |
| Cush | 1,000  |
| Cash | 3,441  |
| Cash | 8,131  |
| Cash | 3,695  |
| Cash | 3,645  |
| Cash | 9,425  |
|      | *      |
| Cash | 4,357  |
| Cash | 1,284  |
| Cash | 2,164  |
| Cash | 570    |
| Cash | 184    |
|      |        |
| Cash | 1,948  |
| Cash | 14,791 |
| Cash | 5,101  |
|      |        |
|      |        |

| ash, TI, Rec | 33,907,810  |
|--------------|-------------|
| ΓΙ, Rec, CD  | 39,736,853  |
| ash, TI, Rec | 105,086,800 |
| ash, TI, Rec | 105,217,688 |
| ash, TI, Rec | 4,474,616   |
|              |             |

14,653,955,489

Bldg - Buildings Repo - Repurchase Ag

|                        |               | Balance  |              |               |               |  |
|------------------------|---------------|----------|--------------|---------------|---------------|--|
|                        | Balance       |          |              | June 30, 2016 | Type of Asset |  |
| Name of Fund or Source | June 30, 2015 | Receipts | Expenditures | (a)           | (b)           |  |

(c) The Department of Revenue's funds not deposited with the State Treasurer's Office are reported on the Non-State Funds Financial Schedule on page 39.

Asset Value